



HURRICANE RITA in 2005 left many fishing boats damaged and sunken in the port of Cameron. A recent grant will help clean up this wreckage and put the port in good shape again. (Photo by Cyndi Sellers.)

Sabine Pass LNG to get first cargo April 12th

By CYNDI SELLERS

Cheniere Energy, Inc. has announced that the first cargo of liquefied natural gas will arrive at its Sabine Pass LNG Terminal on April 12, delivered from Nigeria by the LNG tanker Celestine River. The cargo will be used for the "cool down" process which cools the terminal to its normal operating temperature.

Federal Energy The Regulatory Commission gave permission on March 14 for the terminal to receive the cargo for testing.

After several years of development and construction, we are very excited to receive our cool down cargo on our own ship. We hope this marks the beginning of a long relationship with Nigeria LNG, a dominant LNG producer in the Atlantic Basin," said

Chairman and CEO Charif Souki.

The Celestine River is a new 145,000 cubic meter capacity LNG vessel owned and operated by K-Line LNG shipping and chartered by Cheniere.

The Sabine Pass LNG Terminal and Creole Trail Pipeline will officially open on April 21 with a ceremony at 11 a.m. Invitations have already gone out to the guest list which includes federal officials as well as local, state, and company dignitaries.

Sabine Pass is the newest and largest (when fully operational) North American LNG facility, at 4 billion cubic feet per day capacity. Like all LNG facilities, it is subject to high government safety and security regulations, so the event must be by invitation only.

Sen. Blade Morrish and Rep.

advised of the parish's intent

to request and upgrade a

continuation of this project

from Priority 5 to Priority 2

which would allow the

parish to not only proceed

with its full engineering on

this revised wetland assimi-

lation engineering process,

but would also place roughly

\$4.5 million in line for cash

encouraging about this

opportunity and is now

between Parish and State

representatives, subcommit-

tees, and both senate and

house leadership for this

process," Broussard said.

"Our delegation was very

Perry

were

meetings

Go ahead given for **Holly Beach project**

Cameron Parish The Office of Planning & Development has assembled market statistics labor through its 2007 Second Quarter Census Report of the Employment and Wage

> Program. In its report, it has been established that the average weekly wage for Cameron Parish totals \$775. This compares to \$820 for the United States, \$711 for Louisiana, and \$688 for Calcasieu Parish.

Other information represented a civilian labor force of 4,435, with 4,302 being employed to date. This represents an unemployment rate of 3.0%, one of the lowest in the State and competitive with the country. Cameron Parish's per

capita personal income, as of 2005 represented \$8,184, this compared to Calcasieu Parish per capital personal income of \$24,152, which ranks Cameron Parish as 63rd amongst 64 Louisiana Parishes. This also represents a 12.9% average persons living below poverty.

Tay liet ie



CAMERON WAS among the top fishing ports in the nation prior to Hurricane Rita in 2005 but now needs new and repaired facilities to serve its fishing fleet. A \$3.2 million grant was recently made to the parish for this purpose.

(Photo by Cyndi Sellers.)

\$3.2 million awarded for fisheries' repairs

By CYNDI SELLERS

Millions of dollars in new grant funds are coming to Cameron Parish, it was announced Monday afternoon at the Police jury agenda meeting.

Parish Planning and Development Director Ernie Broussard reported that the parish has been awarded \$3.2 million to be used to repair the marine fisheries infrastructure in Cameron. It was the largest award in the coastwide program.

The parish has proposed a \$15 million waterfront improvement project, which is to be completed in phases. The grant will begin to fund Phase I of the public-private project.

Broussard also announced that the Louisiana Recovery Authority has earmarked \$21 million for Cameron Parish through a new round of Development Community Block Grant (CDBG) funding which should become available this summer.

This extra money will allow the jury to return the \$1 million previously allocated to transportation surface improvements to the general fund.

The waterfront improvement project, which the fisheries grant will jump start, is part of the overall Cameron Square project, designed to enhance the economic recovery of the town of Cameron. Other parts of that enhancement, announced by Broussard, are casino/hotel/restaurant complex for which property has already been optioned west of the court house, and a \$25 million hurricane museum satellite branch which will likely be located adjacent to the court-

house square. Broussard said a series of restrooms in the area. The pedestrian walkways is envisioned which will connect the museum with the court house and other Cameron Square features. The satellite museum will focus on Hurricane Audrey. The main museum will likely be located in Calcasieu Parish, but is many years from becoming a reality, while the satellite can be completed much sooner.

Marshall Street near the Cameron court house to Offshore Cleaning Systems, which has located its business on Court House Square. The company had been storing equipment on the lot, but has

now moved it elswhere. Jurors discussed releasing a \$3.8 million USDA loan which was approved in 2001 for the construction of a new parish jail. No entity was ever willing to guarantee the repayment of the loan, so it was never actually received. Now, with the approximately \$4 million the Sheriff's Office will receive from the Cheniere PILOT tax program and additional CDBG funds, it is felt that the loan will not be needed.

The new Law Enforcement Center and jail is to be built on parish property behind the court house. It is projected to cost \$10 million.

MARSH FIRES

Jurors discussed the criminal and civil penalties possible for individuals who set marsh fires that encroach on or damage other people's property. The state statute against setting fires on someone else's land is discussed in more detail elsewhere in this issue. Several recent marsh fires, pushed by high winds, have threatened oil and gas facilities and exhausted volunteer fire departments across the parish.

HOLLY BEACH ISSUES

The Creole Nature Trail board has asked Cameron Parish to be a partner in placing a restroom/shower facility at Holly Beach to enhance tourism there. Since the

Square, jurors declined to con-sider leasing property on struction.

FEMA ISSUE

Holly Beach resident Ray Miller spoke to the Jury about building and FEMA code enforcement. He showed photos of a travel trailer that he said did not meet codes. Miles Hebert, Parish Flood Plain Manager, said he has already sent photos to FEMA District 6 for a clarification of the rules for travel trailers.

Hebert had already asked the Jury to consider assigning his office another inspector, strictly for FEMA inspections, since he is fully occupied with building code inspections. Miller also asked for the extra help, fearing that once code violators have established themselves they will be hard to move or change. He said someone can get a legal permit but then place something else on their property, and it may go unnoticed if there are not enough inspectors to follow through.

BUILDING CODES

Teddy Broussard also spoke on code enforcement, asking the jury to think before enacting penalties for code violations. He said penalties will mostly affect poor people, because "certain people get by with everything; you won't be fair." Comparing the new codes to Communist rule, Broussard said, "People have rights; we didn't have all this before the storm. Going on three years after the storm there is no togetherness, no unity, no one wants to help anybody. These rules will keep our children and grandchildren from coming back."

Juror Scott Trahan countered that he had to build to storm, there are no public FEMA elevation 20 years ago, so the FEMA rules are not jury owns several properties at new. The new building codes Holly Beach, but is still workwere mandated by the state after Hurricane Katrina and ing on a site acceptable to local residents. Arrangements will were not optional, jurors said. Juror Thomas McDaniel said also have to be made for somethe Attorney General had one to be responsible for secualready been contacted about The Holly Beach sewer systhe legality of imposing penalties, which Jury President tem engineering is said to be moving forward. \$500,000 has Sonny McGee said is their

duty.

Cameron unemployment rate low

Jonathan

funding.

scheduling

The Cameron Parish Office of Planning & Development has received official notice to proceed with engineering work on the Holly Beach Sewer Project, according toErnie Broussard, agency director.

This project has been identified as one of the top three projects necessary for the Parish's recovery and represents a \$5 million investment. The Police Jury was successful in securing a \$500,000 Priority 2 cash line allocation in last year's Capital Outlay venture, as well as, assigning the full construction property acquisition and initial maintenance in Priority 5.

In recent discussions with the legislative delegation,



SOMEONE HAS been practicing their painting ability in Hackberry. This sign is located by the Hackberry Recreation Center. Other damaged signs included one at the Hackberry Rural Health Clinic.

(Photo by Coot McInnis.)

published

Elsewhere in this issue of the Pilot is a list of real estate and property in Cameron Parish on which the 2007 parish taxes have not been paid. Owners are advised that these properties will be up for sale by the Sheriff's Dept. if the taxes are not paid by Wednesday, May 7, 2008.

Interest and advertising cost will be added to the taxes that are due. Taxes may be paid in the Sheriff's tax collection office in the Cameron courthouse.

Baseball field cleanup reset

Johnson Bayou The Recreation Center has postponed the volunteer cleanup day for the baseball field that was set for Saturday April 5. It will be rescheduled for a later date.

Sorry for 2any inconvenience this caused. Information will be given out as soon as the date has been set.

GED classes are offered by parish agency

The Cameron Community Action Agency is offering GED classes for anyone interested in pursuing their high school certification. The classes are taught by a certified teacher and are free to the public. Classes are held on Monday and Wednesday from 10 a.m. - 4 p.m. and on Tuesday and Thursday from 12 - 6 p.m.

Interested persons should contact Lana Miller at 598-5158 for more information or come by the CCAA located next to the Grand Lake fire station.

Cameron \$5 million working its way up Related to

River band returning to L.

been allocated by the state for

the engineering, with another

rity and maintenance.

By ALICE DUGAS

The band called River will be returning to Lake Arthur to begin their 2008 Concert Tour. For those of you who remember, they are our friends from Illinois who blessed us with a free classic Rock-n-Roll concert last year. They will be performing on Main Street in Lake Arthur at the city park on Saturday,

April 12 at 8 p.m.

Come early with your lawn chairs, pick a spot, and fellowship with River. There is absolutely no charge and everyone is encouraged to attend.

The reason the band is called "River" is because they are not just about music. They are a band of brothers and sisters that get together and go. They go to Nascar

events, biker events, community festivals, etc.

They simply enjoy being with people. Whether it is at the tracks kickin' it up with some classic rock or at different camp sites chillin' with others; they just like being with people. They travel with their own stage, power, equipment, food, sleepers, and clean-up crews.

Cont. on Page 2



THE RIVER BAND of Harrisonburg, III., will give a free concert at 8 p.m., Saturday, April 12 in the city park in Lake Arthur. They will also hold a Sunday morning worship service in the Lake Arthur Pavilion at 10 a.m. This is the second year that the band has come to Lake Arthur in support of recovery from Hurricane Rita.

Cont. on Page 2

Page 2, The Cameron Parish Pilot, Cameron, La., April 3, 2008

Funerals

CLARENCE L. DUHON

Clarence L. Duhon, 94, died Monday, March 24, 2008, in a local care center. in was born He

Hackberry and was a lifelong resident of Lake Charles. He was an Army veteran, Fourth Degree Knight of Columbus and retired radiologist from Lake Charles Memorial.

He was preceded in death by his wife, Odesa Trahan Duhon.

His funeral was held Thursday, March 27, at Our Lady Queen of Heaven in Lake Charles. Burial was in Consulata Cemetery in Lake Charles under the direction of Hixson Funeral Home of Lake Charles.

LETA LYONS

Leta Earle Quinn Lyons, 91, died Monday, March 31, 2008.

Survivors include one son-in-law, John Wayne Fabriguze; one granddaughter, Lisa Fabriguze Fox; and four great grandchildren.

She is preceded in death by her husband, Lester Jeff Lyons, Sr.; her parents, Edwin and Maria Quinn; one daughter, Glenda Faye Fabriguze; two sons, Lester Jeff Lyons, Jr. and Warren Kent Lyons and one grandson, Mark Wayne Fabriguze.

Her funeral was held Wednesday, April 2, at St. Theresa's Catholic Church of Carlyss. Burial was in Mimosa Pines Cemetery of Carlyss.



USA.

Memorial books given to Library

The following Memorial Books have been given to the Cameron Parish Library. Honorees, donors and titles are listed in that order.

Clayton Trahan, Norma Jeanne Blake, Window to the Cheramie, Sea; Laura Norma Jeanne Blake, Chests; Treasure Alvin Norma Murphy, Jeanne Ultimate Horse Blake, Barns; Louis Joseph Ortego, J. D. and Mae Simon, Patricia Walther family, and May Suzanne family, America's Wetland.

Oma McCall Miller, Hilda Crain, Creole Houses; Alvin I. Murphy, American Legion Post 0176, The Untold Story of Hurricane Audrey; Melissa Ann Hinch, J. D. and Mae Simon, Lessons From a Lifetime of Watercolor Painting; Alvin I. Murphy, VFW Doxey Vincent Post 10019, Sabine Pass: The Confederacy's Thermopylae; Lenard Little, Jr., Gloria Kelley, Beef Cattle; Patrick and Margaret Doland, Gloria Kelley, Tobasco and Illustrated History.

G. Lake Library tells activities

Grand Lake Library tells

p.m., ages 3-9.

p.m., ages 3-9.

April 15 - Children Story Time - 4 p.m., ages 3-9. April 22 - Movie Time - 4

p.m., ages 9 - up April 29 - Children

Jewelry Craft, ages 5 - 12.



-The CAMERON PILOT-(USPS 150-200) Telephones: (337)786-8004 or (337)786-2870

Jerry and Joy Wise, Editors & Publishers; Jeffra Wise DeViney, Advertising Manager; Shirley Johnson, Production Manager; Julie Fletcher Crystal Nix, Tina Poole, Dustin Royer, and Dawn Spears, Staff Members The Cameron Pilot, 110 Asa St., P.O. Box 1486, Cameron, La

70631. Published Weekly. Entered as periodical mail at DeQuincy La. Post Office, Periodical Postage paid. POSTMASTER; Send address changes to: The Cameron Pilot P.O. Box 995, DeQuincy, La. 70633.

Subscription Rates: \$23.00 a year (tax included) in Cameron & Calcasieu Parishes; \$25.40 elsewhere in La., \$33.60 elsewhere in

Poker run benefit set for child

A benefit poker run and silent auction will be held Saturday, April 5, for 3-yearold cancer patient Kadynce Royer, daughter of Dayne and Brenda Royer of Grand Lake.

Proceeds will go toward medical expenses.

Registration for the poker run will be at 10 a.m. at Fred's Lounge, 9080 Big Lake Road. The fee is \$20 per rider and \$15 per passenger; it includes a barbecue dinner.

Riders will make a gas stop at Boone's Corner. Other stops are Boone's Corner, Sha's-Sha's, the Ice House, Brown's in Hackberry and Wayne & Layne's in Sulphur.

The last stop is the Legends Bar at the Texas Longhorn in Vinton for food and the silent auction set for 2-6 p.m. Philip Glyn and others will provide music.

Kadynce has undergone three surgeries and will soon begin a yearlong chemotherapy treatment program. Anyone who would like to

make donations may write to Sheila White, P. O. Box 202, Bell City, La. 70638.

For more information, call Connie Parker at 480-7696 or 540-1068, or Jeanne Larson at 263-4240.

RIVER

Cont. from pg 1

They ask nothing of their hosts except that they get to be around people. They know that life is tough and that some of us just need someone to talk to. Many people go to them and ask that they pray for them. They are not ashamed of being believers in Jesus. But they also accept that it is everyone's decision to make and that's what makes it great.

They are also all volunteers. No one gets paid, and no one is complaining. This whole thing is pure, from the music to their compassion for



162-T-John Rd. - Sweetlake

an automobile accident in October 2007 when she was hit from behind while sitting at a red light. She suffered massive brain trauma and was in Lake Charles Memorial ICU for 32 days. Bethany has been undergoing extensive rehabilitation in Houston, Tex., however her injuries have hindered her progress and an infection has caused her numerous setbacks. Bethany is the daughter of Tommy and Nancy Nunez Boudreaux, formerly of Creole. Due to Hurricane Rita, they now reside in South Lake Charles. Bethany graduated from St. Louis High School in 2002 and McNeese State University in 2007 just prior to her accident. Plans for the Fun Day include a crawfish boil, live and silent auctions, bake sale, fun jumps for the kids. Bands will play throughout the day. If anyone would like to donate bake sale items, auction items, food, etc. please contact Lori LeBlanc at 477-3146 or Stephanie Richard at 480-4104. For other information about the Fun Day contact Ashley Montie at 802-5331 or Ellen Montie at 502-6123.



THE OLD VINCENT home in Hackberry, which was built in the 1860s, is being repaired and remodeled following roof damage in Hurricane Rita in 2005. (Photo by Coot McInnis.)

Historic home is being renovated

By GRACE WELCH and COOT

The old Vincent home in Hackberry, which was built in the late 1860s, is being repaired and renovated by District Attorney Cecil Sanner. The house suffered roof damage in Hurricane Rita in 2005.

Joseph Vincent married Josephine Ellender and raised 14 children in the home. One of the daughters, Samantha (Mantie) Vincent married Muriel Raymond Sanner and lived in the home place. Their children were Joe and Gordie. Gordie died around the age of 5.

In place of insulation, at that time mud, straw and other raw materials were used. The old fireplace is in the same area it has always been. Across the mantel is an insignia with the number 18, an old English letter "V" and the number 61 following the letter. The top of the fireplace is made of marble.

The staircase had to be replaced and raised because of the earlier pioneers had a lower flooring for the staircase. Upstairs is the original pine wood flooring.

The attic is a spacious area that now holds the air conditioning unit and ductwork.

Some of the windows had to be replaced, but most are the original ones that were built with the house.

The interior doors are the original doors with several different shades of paint that has been removed to preserve the wood. Once finished the spacious porch that faces the east will have a ceiling fan to cool on warm evenings. With the front doors to the east open, there is a breeze that flows through the entire house

The Vincent's homesteaded the land which was called a parcel. The land was approximately 120 acres.

Behind the old homestead is a graveyard were the graves of St. Germain Ellender and his wife, Rebecca rest. The dates on Rebecca's grave show birth date 1809 and deceased 1883. Another grave located in the small graveyard is Clairville Duhon, birth date 1826 and died 1893. St. Germain Ellender and Clairville Duhon were two of the founders of Hackberry Island.

PARISH

Cont. from pg. 1

HOUSING PROJECTS

Ernie Broussard reported that his office is working with Cameron Community Action and private developers on several housing initiatives throughout the parish. Three private sector development interests in Hackberry, Holly Beach, and Cameron; two Rita Cottage developments in Cameron and Creole; and three tax credit development interests in Grand Lake, Holly Beach, and Johnson Bayou are in the works.

He also reported that he has arranged for a Road Home representative to be in his Cameron office every Thursday to help accelerate closings.

The regular voting meeting will be held at 5 pm April 7 in the District 38 Court Room.





GEORGE EDWIN


MORRISON



its upcoming activities: April 1 - Word Search - 4

April 8 - Movie Time - 4













Joey Bourque Sales Representative



(337) 643-7124 — 1-800-738-2922







ATTENTION **BRIDES...**

My invitation order placed from: Carlson Craft[®] "Blue Album" may receive 100 personalized napkins... FREE!

Choose from 100's of designs, and express yourself with style and elegance on your day. View our collection of elegant wedding invitations online at: www.bestwiseideas.com or call today to arrange for an appointment. We will even come to you, with an in-home consultation.

912-5063

CONTACT JEFFRA DEVINEY **Bridal Consultant** WISE IDEAS





By KEITH HAMBRICK

Cameron Pilot, April 3, 1975

JURY GETS NEW FACES The Cameron Parish Police Jury will have three new members sometime next week, and the voters have retired three incumbents, all the results of the first and second primaries of a special reapportionment election.

In Saturday's runoff election, Roland J. Trosclair, Jr., and Willie Ray Conner, political newcomers, were elected to the two seats in District 1, Division B (Ward 3) and incumbent Norman McCall lost his seat.

Archie Berwick, dean of the police jury with 23 years service, fought off a strong challenge from Mason Istre in District 1, Division A (Ward 5) to win 1057 to 725.

What was considered an upset was pulled in District 4 (Wards 4 & 1) when Ernest Myers defeated Charles Precht 397 to 336. Both men were incumbent jurors, Precht with 11 years service and Myers with three. They found themselves in the election district same because of reapportionment.

Two other jurors were elected in the first primary; Lvle (Butch) Crain winning re-election over two challengers in District 4 (Wards 1 & 2) and John R. (Bud) Rollins defeating veteran Juror Charles A. Riggs in Ward 6.

Trosclair, by winning a seat on the jury, may have helped establish a record in the state. He will be the third member of his immediate family to serve as police juror from Ward 3. His father, Roland Trosclair, Sr., served for several years prior to his death a few years ago. His wife, and the new juror's mother, then was appointed to fill the unexpired portions of his term.

With the seating of the jury, the body will go back to the one-man, one-vote rule. For the past several months while the reapportionment matter was being resolved by the jury and court, the jury



THE GAS MAINS [•] Tanks

Space Heaters

- Gas Heaters



was under a weighed vote

plan with Riggs and McCall

having the majority vote

because of the larger popula-

CLASS MAKES TRIP

(crafts) and III (housing)

classes at Hackberry High

School went on a field trip

tour of homes Friday, Mar. 7.

Mrs. Vickie Parker, the home

Hackberry planned the tour with Mrs. Connie Ensminger

of Lake Charles joining the

Karen Domingue, Veronica

East, Gwen Snyder, Donna

Bruner, Cheryl Schexnider,

Landry, Charlotte Seay,

Cathy Constance, Vickie Parker, and James Swire.

BLUE BIRDS

The Grand Chenier Blue

Refreshments were fur-

nished by Lori Vedrine,

Monica Dupuis and Shelly

Doland. Other members pre-

sent were Lisa Dyson, Janet

and Pam Erbelding, Bambi

Lenard, Liz and Rhonda

Miller, Xann Murphy, Lori

Theriot, Roni Theriot and

DYSON COMMENDED

Mate Second Class David R.

Dyson, of Cameron, has been

commended for service aboard the Coast Guard

deployed to various regions

Glacier

He and his shipmates

were cited as a unit for their

outstanding performance of

Coast Guard Boatswain's

Lori McNease.

commended

of Antarctica.

Cutter

The students participating were Jeanne Sanders,

teacher

at

Denise

Theresa

The Home Economics II

tion of their wards.

economics

group for the day.

Theresa Ravia,

Birds met March 12.

Desormeaux,

A Brighter Day for Lousiana

By CURT ILES

I've been a "Louisianian" (doesn't that word roll off your tongue well) for all of my life. In those fifty plus years, I've never been prouder to say this is my state than now. (I've always been proud, have chosen to live here, raise my family, and cast my lot as a citizen.)

I believe we are at a wonderful crossroads of opportunity for our state. New state leadership, our continuing recovery from the storms, and a fresh wind of change blowing across Louisiana have me excited.

I've decided to make a personal list of five (5) things I will do to continue being part of making our state better. These 5 steps are simple, but what I can-- and will--do.

1. I will speak positively about our state. Sure, I'll laugh and enjoy the jokes, but I will be serious about sharing the beauty, benefits, benevolence and of Louisiana.

2. I will keep the roadsides near my home litterfree. I live on a state highway and the trash accumulates quickly. Our litter is a blight on the state and drives off business and gives such a negative impression to visitors.

So I'll do what I can--Keep my section of La. 394 clean.

One of my childhood friends, who now resides in Oregon, told me of how different litter is in the Northwest. All carbonated bottles/cans have a nickel deposit. If they can do it, why can't we in Louisiana?

When we clean up our trash problem (and we can) we will be a much better state. I've chosen to be part of that solution along La.

I'll be personally

involved in helping with the education of our children. As a former teacher/principal I know how a good education benefits everyone.

As a writer, I will seek out opportunities to be at schools and among young people reading, telling stories, and encouraging learning. We must do better on education if Louisiana is to be better. We can do it, but everyone must help.

4. I will look for ways to help the less fortunate. The days after Katrina and Rita reminded me of how goodhearted our citizens are. The way that my area, SW Louisiana, opened its arms, homes, and hearts to Katrina evacuees, and then responded pro-actively to our own storm, Rita, still moves me deeply. (A shameless plug: My book, Hearts across the Water, is about the good done by our citizens after the Asian tsunami and hurricanes.)

Our citizens are always generous and giving. I'll not wait until a future disaster to care about my neighbor. 5. Finally, I'll positively

share that there is a spiritual answer for every situation, need, and problem. Without being preachy, I will point others to what I've found to be the answer to every need I have: "On Christ the solid rock I stand. All other ground is sinking sand." When folk's hearts are changed, families, cities, and a state can be changed. Well, I'll end this ser-

mon/post/blog. I'd better get out to the highway, there's plenty of trash waiting for

Let's make Louisiana the best it can be. Together, we can.

curtiles@aol.com

Curt Iles

http://www.creekbank.net/

Page 3, The Cameron Parish Pilot, Cameron, La., April 3, 2008



MR. AND MRS. Dennis Mhire of Grand Chenier announce the engagement and forthcoming marriage of their daughter, Chelsea Mhire, to Chad Armentor, son of Mr. and Mrs. Keith Armentor of Lake Charles. The wedding is set for Friday, May 23 at The Wedding Chapel in Lake Charles. A reception will follow at Treasures of Marilvn.

Cameron Library Schedule

Cameron Branch Library has the following programs scheduled:

Friday, April 4 - Kids Movie - 10 a.m., Kids Arts & Crafts - 11 a.m., Kids Computer Time - Noon Monday, April 7 - Weigh

In - 8 a.m., Healthy Eating -4 p.m.

Tuesday, April 8 Exercise Class - 9:30 a.m.

Wednesday, April 9 -Toddler Story time- 10:30 a.m., *Teen Program (Wii) -4:30 p.m.*

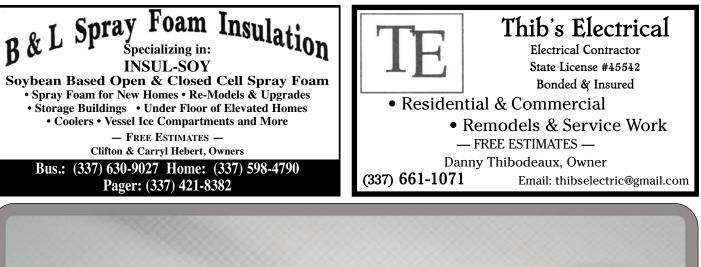
Thursday, April 10 Exercise Class - 9:30 a.m.

Friday, April 11 - Kids Movie - 10 a.m., Kids Arts & Crafts- 11 a.m., Kids Computer Time- Noon

All programs are free to the public and everyone is invited to attend. Children under 10 must be accompanied by an adult. Children participating in computer programs must have a library card signed by their parent before participating.

Each week the same programs are scheduled except when noted with*.

For more information please call 775-5421.



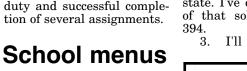
School menus announced

Cameron Parish Schools lunch menus are as follows: Friday, Apr. 4 - Sloppy joe, carrots, oven fries, oatmeal cookies, catsup, hamburger bun, milk

Monday, Apr. 7 - Breaded chicken, mashed potatoes, green beans, fruit cocktail, wheat rolls, white sauce, milk

Tuesday, Apr. 8 Barbecue burger, oven fries, baked beans, banana bread squares, hamburger bun, catsup, milk

Wednesday, Apr. 9 -Sausage on a bun, tossed salad, carrots, chilled peach slices, hot dog bun, salad dressing, milk Thursday, Apr. 10 - Baked chicken, rice, blackeyed peas, fresh fruit cup, brown gravy, wheat biscuits, milk.



while

Gas Logs LAKE ARTHUR BUTANE CO. – New Location – 2329 E. McNeese St. Lake Charles 1-800-256-1287 Or 439-4051 Established 1945

Nobody trips over mountains. It is the small pebble that causes you to stumble. Pass all the pebbles in your path and you will find you have crossed the moun--Unknown

Helping You Is What We Do Best!



Compare Our Rates and Services Auto • Fire • Homeowners • Liability Life • Estate • Planning • Retirement

— HOURS OF OPERATION ARE — **Monday through Friday** 8:00 a.m. - 4:30 p.m. (Subject To Change)

Anyone Unable to Visit May Report A claim by Calling. . .

1-866-275-7323

Located behind Boone's Corner, 10419 Gulf Hwy., Grand Lake P. O. Box 8878, Lake Charles, 70606

For More Information Call Your Local Agents: Wilson "Boogie" LeJeune, LTCF, Agency Mgr. Tim Dupont, LTCF, Special Agent



Surf, shop and Surf chat with friends.

Now it's time to get connected.

With reliable High-Speed Internet from Cameron Communications you'll get more out of your Internet connection than just news and email. You can chat with friends, shop for the perfect gift and bring the family together with pictures and stories.

Add Cable TV and Phone Service to your plan and enjoy the savings and convenience of having three great services on one bill.

Always there. Always reliable. Always connected.

Call or visit our Web site today.

Cameron Communications Get connected. 1 800 737-3900

www.camtel.com

High-Speed Internet from Cameron Communications requires you to have telephone service from Cameron Communications. Some restrictions apply. Service varies by area. Ask about money-saving bundles that include Cable TV, High-Speed Internet and Phone Service. For more information call 1 800 737-3900 or visit www.camtel.com

programs at schools

ated.

stance use.

Drugs.

Discusses the degree to

which monitoring is needed

and how far a parent should

go with the method to keep

their child from being alien-

p.m., Taking a Clear Stand

on Drugs - Teaches parents

how to communicate their

stand on substance use and

the benefits of taking a clear

stand. Provides information

on how to answer difficult

questions regarding sub-

HACKBERRY

HIGH SCHOOL

JOHNSON BAYOU HIGH SCHOOL

April 8, 6 to 8 p.m., Taking a Clear Stand on

about these sessions, or

would like to learn more

about the LifeSkills Training

Program, please contact

Megan Moran or Lacy

Townsend at lsda@cox.net

If you have any questions

Family Communication.

April 9, 6:30 to 8:30 p.m.,

April 14, 5:30 to 7:30


The LifeSkills Training Program is a substance abuse prevention program that is being implemented throughout Cameron Parish Schools in grades 3 through 9. The *LifeSkills Training* Parent Program is an extension of the school program, and it is designed to promote active parental involvement and strengthen family communication. The sessions focus on building a variety of protective family factors and general life skills that are essential in decreasing a child's risk for engaging in alcohol, tobacco, and substance abuse.

Parents are invited to attend one or more of the following sessins at no cost:

GRAND LAKE HIGH SCHOOL

April 28, 6 to 8 p.m., Family Communication · Teaches communication skills and ways to improve family communication in order to improve family cohesiveness.

SOUTH CAMERON HIGH SCHOOL April 7, 5:30 to 7:30 p.m., Parental Monitoring



NOW OPEN: Thursday - Saturday -- 5 p.m. Until Sunday -- 11 a.m. Until Join Us For Sunday's...

\$3.1 grant told for Cameron Parents invited to attend fisheries and waterfront

The West Cameron Port am hopeful that this dock Authority was recently awarded a \$3.1 million grant to aid in reviving its working waterfront and the local commercial fishing industry.

The local grant was the largest for any agency in the state with only 14 of 59 applications for grants being funded. Pat Forbes, Director of the Disaster Recovery Unit and the Marine Fisheries Infrastructure Grant, noted that Cameron Parish's application represented "a true public/private partnership and demonstrated one of the best examples of integrating an industry sector with its Cameron Square Development."

This allocation represents Phase 1 of a multi-phased \$15 million projected development that is expected to extend over a 3-year period. The project includes wharfs, piers, docking facilities, fuel, ice and other support services and also represents an advanced shrimp processing facility, cold storage, and transfer center for the entire commercial fishing sector.

Ernie Broussard, Director of Planning & Development for Cameron Parish, stated "This initial award cumulates the efforts of a 1-year effort as we tried to assemble an impact team that had the commercial fisherman's best interest at heart. It represents a companion centerpiece to the Cameron Square Development that will create a permanent showcase for the parish's future.

Cameron Port ioner, Howard says, "We are West Commissioner, Romero says, extremely excited to not only receive this award, but to be ranked as the #1 application in the state. The Port also recognizes the continual contribution of Ernie Broussard and his staff, in achieving a milestone in our historic steps to recovery. Larry Miller, President of

Cameron Fisheries LLC says, "I'm thrilled about the recovery of our infrastructure, ice, fuel, docks and the unloading facility. These need to be replaced in order to re-qualify in the ranking of seafood landings. We were ranked 6th before the storm and 56th after the storm and this will create the viable path to introduce the landings back into Cameron. I

Road Home Program tells operational changes

will modify its call center This shift in resources operations effective June 1. ensures the most effective Operating hours will change use of program funding. This change also modifies the to 8 a.m.-7 p.m. Monday through Friday. Phones will need for call center staffing

South Cameron High School News

The Scholastic book fair is

being held at the SCHS

library April 7-10. The com-

munity is invited to view the

book fair on April 9, from 4 to

sponsoring a bake sale on

May 11. Anyone interested in

volunteering please contact

SCHOOL CALENDAR

April 3 - Report Cards

April 3 - Baseball

April 3 - Softball

April 4 - Track - Welsh

Hamilton Christian- Home JV - 3:30 p.m., V - 4:30 p.m.

Mrs. Kathy Rowland.

SCHS sophomores are

6 p.m.

 $\operatorname{sent} \operatorname{out}$

Relays - Away April 7-10 - Scholastic book fair

April 7 - Jrs and Srs -ASVĀB Exam

April 7 - Life skills parent training - 5:30 p.m. - SCHS cafeteria

April 8 - Spring Pictures -Free Dress Day for Students April 8 - Baseball -

Merryville - Home JV - 3:30 p.m., V- 4:30 p.m.

April 8 - Softball -Merryville - Home Senior Night

April 10 - Baseball -Oberlin - Home JV - 3:30 p.m., V - 4:30 p.m. Senior Night.

Grand Chenier Library tells schedule

Grand Chenier Library's Arts & Crafts 1-3 p.m., Story schedule is as follows: "Crossword Daze" 10 a.m.

daily. Thursday, Apr. 3 "After School Club & Chess Your Web Surfing, Luck". Research, Chess Strategies,

Practice Chess Matches 4 p.m. Friday Apr. 4 "LA Spirit Hurricane Recovery Team",

Arts & Crafts 1-3 p.m., Story Time 3 p.m. Monday 7 -Apr

Wednesday Apr 9 "Fitness Program", Low impact walking program 2 p.m. Thursday Apr 10 "After

School Club & Chess Your Surfing, Luck". Web Research, Chess Strategies, Practice Chess Matches 4 p.m.

Fri Apr 11 "LA Spirit information. Hurricane Recovery Team",

Time 3 p.m.

D.E.A.R. DAY

You're invited to come and "Drop Everything And Read" with us in honor of Beverly Cleary's Birthday nationally celebrated on April 12.

Harper Collins Children's Books, National Education Association, National Parent Teacher Association, Association for Library Services to Children, Services American Library Associations, and Ramona Quimby, 8 year old character in Beverly Cleary's books, invite families, friends, and communities to come together for 30 minutes and D.E.A.R

Call 538-2214 for more

After-school pudding snack

1/4 banana, sliced

2 vanilla wafer cookies, coarsely crushed

1 vanilla pudding cup (3.5 oz each)whipped cream

Add bananas and cookies to pudding cup; mix lightly. Top with a serving of Reddi-wip. Serve immediately.

Apple Cinnamon: Substitute 1/4 cup chopped apple and $1\!/\!2$ square cinnamon graham cracker, crushed, for banana and vanilla wafers.

Rocky Road: Add 8 mini marshmallows and 1/2 square graham cracker, crushed, to Hunts Chocolate Snack Pack Pudding.



WE'RE HERE TO SERVE YOU!

Hebert's Mini Warehouses

7150 McCown Rd.

Off of Manchester Rd., Lake Charles

The Road Home program their cases.

Preserved the commercial and recreational fishing culture of coastal Louisiana; Improved the economic efficiency of the fishing

industry; and Created storm harbors that provide vessels with temporary refuge during future storm events.

The top five funding allocations and priorities of projects receiving provisional grants are as follows:

Square Cameron Waterfront Development -\$3,115,000

Delcambre Fisheries Infrastructure Project \$2,200,000

Bucktown Harbor Fisheries and Recreational Improvements - \$2,100,000

Grand Isle - Multipurpose fishing facilities - \$2,000,000

Shipyard Venice \$1,441,961.

around the country traveled Hamilton Christian - Home to Louisiana to discuss, review, and weigh the merits of the 59 different proposals that represented nearly \$114 million that was submitted to the LRA.

will be able to service those

ships that now have to travel

to Texas to unload a large

amount of seafood. This type

of funding is also going to

help the local people because

they have to utilize the docks

and the handling process

will ad value to the shrimp."

es on an often ignored recov-

ery sector, there still remains

a great need for more

resources to help the commu-

nities that rely heavily on

fisheries for their livelihood,"

said LRA Board Member

Last month, experts from

David Richard.

"While this program focus-

These experts recommended projects to a state team that made the final allocation of awards for proposals in the eastern and western areas of the coast. Proposals were evaluated to determine whether they con-

tributed to the following: Enhanced and ensured continued access to the state's coastal waters for commercial and recreational fishing, eco-tourism, and development of "working waterfronts";

Created/maintained

employment in the commer-

cial and recreational fishing

industry;



be answered by housing advisors who will either assist callers with their questions immediately or route homeowners to their pre-assigned Personal Application Liaisons (PALs).

The operational change is being made as a result of significantly lower call volume that continues on a steady decline. This decline in call volume is attributed to the fact that the program has closed more than 100,000 applicants and has launched the PAL program which is designed to provide one-onone service to applicants by assigning dedicated program representatives to handle

that was required in previous stages of the program. Approximately 200 cur-

rent positions will be eliminated at the end of May. Impacted employees have been given 60 days notice of the change in the program and are being offered career management services designed to assist Road Home employees as program requirements are completed over the next year. Impacted employees also will be eligible to apply for any open positions in the program.

THINK OF IT AS AN

OWNER'S MANUAL

FOR YOUR MONEY.

CO 81009.

Owned & Operated by Freddie & Janice Hebert 337-912-0408 WE'RE HERE TO SERVE YOU! DYNAMICS For All Your Awards and Recognition Needs **Recognition Needs...** Best Trophies Specializing For In. . Best Events. . . Trophies CLOSE TO • Plaques Ribbons HOME!! Certificates We'll Make It Special Small For You!!! Signs The free Consumer Action Handbook. It's in print and **Dinah and Toby Landry** online at ConsumerAction.gov 191 LeBoeuf Rd. Grand Lake Order your free copy online at ConsumerAction.gov or write to Handbook, Pueblo, Phone: **598-4472** Cell: 532-3030

Dear Local Merchant,

Number 3 Reason why you should increase your advertising...

3. Whether business is good or bad, you have to get your share of whatever business is around. Cutting back your advertising puts you at a disadvantage at the very moment when you need an edge. Increasing your advertising gives you the edge.



Call Jeffra DeViney, Advertising Sales Representative today to discuss your advertising . . .

786-8004 or 1-800-256-7323.

The Cameron Pilot

203 Harrison St. • P. O. Box 995 • DeQuincy, La. 70633

Southwest Homes

436-5593 or 1-800-256-8006

Why Buy Locally?

- Largest Housing retailer in SWLA
- Exclusive Trane A/C in all homes
- In House Service Department
- Over 200 models to choose from
- We handle SBA Loans
- We assist with Road Home Programs
- All homes exceed Cameron Parish **Building Codes**
- We have been in business over 20 years

500 S. M. L. King Hwy . • Lake Charles, LA



Cameron Outdoors

By LOSTON MCEVERS

BASS TOURNAMENTS The afternoon Bass Tournaments have started, launching at the Gibbstown every Bridge Monday evening at 5 p.m.

The winning team last week was Carl Broussard and Ricky Canik with a 7.68 weight. Second place went to Darren Richard and Jeb Linscombe with a weight of 5.61 and taking third place were Johnny LeDoux and Russell Pesson, with 4.54 pounds.

The Big Burns is producing fair catches of bass, as it seems it is coming back after Hurricane Rita. There are areas in the Burns that will take a few years to recover.

There are reports still of a lot of redfish being taken in the Burns, as these fish were washed over from Rita.

Good catches of catfish are reported on the Intracoastal Canal east of the Gibbstown Bridge and also in the Lake Misere area. There's also reports of nice white perch and some bass along the cypress trees on the South and Eastern portion of Lake Misere.

SALTWATER FISHING

been good, but fighting the strong southern flow winds. has made rough waters and hard fishing, however with the fish that's in Calcasieu in this news: Lake, it's hard for an angler to not fight the rough waters. This is the time of the year when we start seeing shrimp entering into the lake and it

Sheriff's Report

The following arrests were made by the Cameron Parish Sheriff's Dept. March 25-April 1:

Mary Jean Vanbrocklin, 36, Nederland, Tex. Careless Operation, D.W.I.

Gregory Greg Flott, 31, ke Charles, Bench Lake Bench Warrant. William Stanford Gallier

III, 27, Westlake, Bench Warrant.

Shannon Paul O'Quinn, 29, Lake Charles, Trespassing.

Roddy Sky Blackburn, 34, Westlake, Simple Criminal Damage to Property, Theft. Troy William Vinson, 43,

191 VeJay St. Cameron. D.W.I., Possession of CDS III, Possession of a Legend Drug.

William James Trahan.



turns the birds to working and the trout to finding a meal.

Limits of speckletrout are being taken and top water baits are producing. Some anglers are staying along the ship channel to beat the winds, so you can ease on by the nine mile area, the nine mile cut area and the old locomotive area.

LACASSINE REFUGE

Catching numbers of bass on the Refuge Impoundment isn't hard when bass are feeding and some nice large bass are still being caught. Fishing plastic lures, with no weight, lizards, floating frogs, flukes and working but do not forget to keep a 1/8 ounce spinnerbait handy, as in the open pot holes, they can be a killer.

DUCKTAIL

Question, how far can a duck fly for the winter, we do know thousands of miles and that the pintail is the duck of the sky. A pintail shot by a pair of Georgia hunters, had a band, or they were hunting near Ruleville, Mississippi. The inscription was a band with a Japan place and num-Saltwater fishing has bers. Making several contacts with biologist, landing laboratories and a bird migration research center in Japan and all this resulted

> Records indicate the pintail was banded in Niigata, Japan on February 16, 2000. This pintail traveled by air 5,000 miles, which is a straight line between Mississippi and Japan, but they think the pintail flew thousands more miles between the two locations.

Pintails that are banded in Japan, have shown up in the Pacific Flyway, but this is a first to our Mississippi Flyway. It is known that the pintail duck, have one of the largest ranges of any duck.

LEMESCHE BASS CLUB

The Lemesche Bass Club meeting was held April 2, and the club will have two club tournaments for April, the 6th and 20th. The April 6 tournament will be in the Big Burns and the April 20 tournament will be in Amoco Field.

Zero Tolerance for Litter program is announced

Louisiana ing during that time. The Department of Wildlife and Fisheries Law Enforcement Division (LDWF-LED) will forces with Keep join Louisiana Beautiful, Louisiana State Police, local and other community partners across the state in the fourth annual "Zero Tolerance for Litter" campaign April 4-6.

Participating agencies and partners hope to raise public awareness that littering is illegal and punishable by fines, community service, driver's license suspensions and possible imprisonment.

"Our goal is to remind everybody that littering is an avoidable blight on our metropolitan and rural landscape and if simple steps are taken to dispose of trash properly, residents and visitors to Louisiana benefit from that effort," said Robert Barham, LDWF secretary. "Enforcement agents on the water and in the woods this weekend will be part of the heightened statewide push to stop violators."

The mission served by LDWF-LED includes protecting Louisiana's natural resources and serving the responsible, law-abiding people who use them. That duty includes reducing litter by detecting, investigating and prosecuting those who dispose of their trash carelessly, improperly and illegally.

A 2008 agency report, "The Louisiana Department of Wildlife and Fisheries Law Enforcement Division Continues Its Campaign Against Littering", details field activity from July 1, 1991 to June 30, 2007. LDWF-LED agents issued 4,819 citations for intentional littering and gross litter-

Confetti French Bread

1/2 cup butter, softened

1/2 cup mayonnaise

1 cup pitted black olives 2 garlic cloves, chopped

6 green onions, chopped 2 cups mozzarella cheese

eight ounces) 1 large loaf French bread

Beat butter and mayonnaise in bowl till light and \blacksquare fluffy. Add olives, garlic, green onions, and cheese;

LDWF web site at law enforcement agencies http://www.wlf.louisiana.gov/ pdfs/publicservices/LED_Ant i_Littering_Efforts_040108.p df. Since 2006, when LDWF-LED started accounting for litter enforcement patrols as a specific reporting category, wildlife agents have logged nearly 6,900 patrol hours in this area.

report notes a rise in litter-

ing-related citations from

229 in fiscal year 1992 to 716

in fiscal year 2007. A copy of

the report is available on the

In 2006 and 2007, Keep Louisiana Beautiful lent its support to the LDWF-LED by awarding the department two \$15,000 grants to fund overtime hours for wildlife agents on litter enforcement patrols. The first grant supported patrols in Region VII (in southeastern Louisiana) during a five-month period in 2006. The second grant helped fund patrols in Region III (in central Louisiana) during a threemonth span in 2007. The number of littering citations rose markedly in these regions during the grant periods, demonstrating the success of LDWF-LED in pursing litterers when it possesses $_{\mathrm{the}}$ necessary resources.

LDWF-LED Col. Winton Vidrine reminds the public, "Not only is littering ugly and harmful to our environment, it is also against the law. Wildlife and Fisheries agents will continue to take a strong stance against littering.'

To report littering or illegal dumping, citizens can call the state anti-littering hotline at 1-888-LIT-R-BUG (1-888-548-7284).

mix well. Spread over cut sides of bread. Place on bak-

cut in half horizontally

ing sheet, cut side up. Bake at 350°F for 15 - 20 minutes or until the cheese is melted.

PHYSCIANS

IMAGING

SULPHUR

Sulphur, LA 70633

337-310-8834

Fax 337-310-8864

250 S. Beglis Parkway, Suite 2

www.physiciansimagingllc.com

RNING

Fire Raising on the lands of another by criminal negligence is against Louisiana State Statute #14:204. Some of the criteria, for example, is

Page 5, The Cameron Parish Pilot, Cameron, La., April 3, 2008

Sports Roundup

By CHRIS & LAURIE MUELLER

BASEBALL SCORES

Merryville 10, South Cameron 4 - Ross Roland, Thomas Trosclair, and Jody Trosclair pitched for the Tarpons.

The Tarpons fall to 3-9 overall and 0-3 in district.

SOFTBALL ACTION

South Cameron 12 -Merryville 1 - Haley McCall, Kimily Bourriaque, and Amanda Wicke combined their pitching efforts for 12 strikeouts while giving up only 1 hit.

Top hitters for the Lady Tarpons were McCall, 1-2; Bourriaque, 2-3; Shelby Willis, 1-3 with a double and 3 RBIs; Whitney Richard, 2-4 with a double and 4 RBIs;

A quick and easy stew

using smoked sausage, veg-

etable soup and fresh shred-

ded cabbage. Best served

with fresh corn bread on the

side. Prep Time: approx. 15

Minutes. Cook Time: approx. 30 Minutes. Ready in:

Printed from Allrecipes,

1 pound smoked sausage,

approx. 45 Minutes.

Submitted by Debra

cut into 1 inch pieces

Makes 6 servings

Joanna Gaspard, 1-1; Sonya Lavergne, 3-3 with a double and triple; and Brittney Hebert, 1-1.

Grand Lake improves to 12-8 overall and 3-0 in district.

Wicke, 1-1; Devon Richard,

1-3; Haley Richard, 1-2; and

improve to 12-8 overall and

City 0 - Lakeyn Duhon

threw for the Lady Hornets,

striking out 8 and giving up

1 hit in a 3 inning game that

was shortened by the mercy

Hornets were Brandy

Carroll, 1-2; Maggie Fruge, 1-1; Duhon, 1-2; Tressa

Theriot, 1-2 with a double;

Top hitters for the Lady

Grand Lake 17 - Bell

Tarpons

Kelsey Mudd, 1-3.

4-1 in district.

rule.

The Lady

Smoked Sausage Stew

2 (10.5 ounce) cans condensed vegetable soup

1/2 medium head cabbage, shredded

Cut smoked sausage into 1 inch pieces and brown lightly in skillet.

Combine vegetable soup with sausage and place shredded cabbage over the top. Place lid on skillet and let cook on medium heat until cabbage is tender. Stir together and serve.



STEEL ROOFING & SIDING

setting fires to grass, leaves, brush or debris on lands by the owner or by the owner's agent or lessee, and allowing the fire to spread or pass to the lands of another, or setting land on fire belonging to another by setting the fire for camping or other purposes or casting a lighted match, cigar or cigarette stub. According to the statute, whoever commits this crime shall be fined not more than three hundred dollars or imprisoned for not more than thirty days, or both. Please be careful when burning. Do not deplete your local fire department's resources because of actions that could have been prevented.

42, 240 Louise St., Cameron, Public Intoxication.

Alexander Pastor Sanchez, 26, Katie, Tex., Illegal Alien.

Denman Eli Goodwin, 36, Sulphur, Bench Warrants (3 counts)

Michael C. Ford, 28, Lake Charles, Careless Operation, D.W.I.

Andrew Delvalle, 33, Matthew, Va. Probation Violation.

Timothy David Mixon, 25, DeRidder, Criminal Mischief (2 counts) Contributing to Delinquency of Minors, Trespassing, Simple Damage Criminal to Property.

Dwayne Allen Thibodeaux, 567 Brady St., Sulphur, Theft of a Firearm.





© 2008 The Louisiana Department of Culture, Recreation & Tourism



CT Scan High Definition High Field MRI

center provides:

Our multi-modality

• 64-Slice High Resolution

- MRA/CTA
- Color Duplex Ultrasound
- Breast MRI
- Bone Density
- X-Ray
 - Digital Mammography

LifeSkills Training Parent Sessions

State-of-the-art radiology

at less cost to you

The LifeSkills Training Program is a substance abuse prevention program that is being implemented throughout Cameron Parish Schools in grades 3 through 9. The LifeSkills Training Parent Program is an extension of the school program, and it is designed to promote active parental involvement and strengthen family communication. The sessions focus on building a variety of protective family factors and general life skills that are essential in decreasing a child's risk for engaging in alcohol, tobacco, and substance abuse.

Please join us for one or more of the following sessions at *no cost* to you:

Family Communication: Teaches communication skills and ways to improve family communication in order to improve family cohesiveness

> April 9, 2008 ~ Hackberry High School 6:30pm to 8:30pm

April 28, 2008 ~ Grand Lake High School 6pm to 8pm

Parental Monitoring: Discusses the degree to which monitoring is needed and how far a parent should go with the method in order to keep their child from being alienated

> April 7, 2008 ~ South Cameron High School 5:30pm to 7:30pm

Taking a clear stand on Drugs: Teaches parents how to communicate their stand on substance use and the benefits of taking a clear stand and provides information on how to answer difficult questions regarding substance use

> April 8, 2008 ~ Johnson Bayou High School 6pm to 8pm

This program is sponsored by School District Alliance, Inc through funding from the Louisiana Department of Health and Hospitals, Region V Office for Addictive Disorders

> School District Alliance, Inc. 3851 S. Sherwood Forest Blvd., Ste. 203 ~ Baton Rouge, LA 70816 ~ (225) 291-5949

214 E. Nezpique Street ~ Jennings, LA 70546 ~ (337) 824-6003

Run: April 3 (A-7)

Thank You, Ron Johnson

CAMERON VOLUNTEER FIRE DEPARTMENT

We're Bringing Healthcare **Close to Home**

JOHNSON BAYOU RURAL HEALTH CLINIC

Because healthy residents are the foundation for any strong community, it's good to know the Johnson Bayou Rural Health Clinic is open and ready to handle your health concerns. Whether you're in Holly Beach, Hackberry, or Johnson Bayou, we're here for you offering medical services such as wellness programs, immunizations, minor emergency care and preventive exams. We're also a collection and drop-off point for lab work and prescriptions.

Backed by the resources of West Calcasieu Cameron Hospital, the Johnson Bayou Rural Health Clinic provides healthcare services for the whole family. For more information, or to schedule an appointment, call (337) 569-2245.

Johnson Bayou Rural Health Clinic

6240 Gulf Beach Highway www.jbclinic.com

HOURS: Monday, Tuesday, Thursday, 7:30 a.m. – 5:00 p.m. Wednesday, 7:30 a.m. - 4:00 p.m.

Friday, closed

Ruth Brewer - Certified Family Nurse Practitioner Jody George, MD and Brent Hutson, DO - Supervising Physicians





West Calcasieu Cameron Hospital www.wcch.com

Page 6, The Cameron Parish Pilot, Cameron, La., April 3, 2008

Classifieds

REAL ESTATE

CENTURY21 BESSETTE Realty, Inc., Office: 337-474-2185, Grace Robideaux, Realtor: 496-1611

•HEBERT CAMP ROAD lots: Tract 3&4 \$25,500, Tract 1 \$22,500

•10962 HWY 384: 3/2 Modular home w/additions on 17.5 + acres. Owner will look at all offers \$275,000

•2321 MALLARD ST.-Holly Beach lot fronting Hwy 82 & Mallard \$68,900 •169 GRANGER LANE:

4 acres w/shop pad, electricity, and mechanical system. \$64.000.

•229 McCAIN: Acadian 4/2 in Grand Lake in restricted subdivision w/large upstairs game room \$219,000. 2/13tfc.

FOR SALE: North of Sulphur: Darling 3 bedroom, 2 bath, island kitchen, large master and sitting room, covered back patio, front porch, fireplace, workshop, everything you would need in a lovely mobile home community, Holbrook Acres. Only 1+ years old. Located on a man made lake that will be completed this year. Reduced to sell now, \$129,900.00. Call Claudette Morgan, Wold R.E. 477-0511, or direct 532-8282. 3/20 - 4/9p.

•20 ACRES of timberland for salein Oretta, Beauregard Parish. Southwest of intersection of Oklahoma Ave. and 7th St. Call Darlene with Coldwell Banker Elite at (337) 274-2466. 3/5nc

OYSTER BAYOU waterfront lots, \$10,000, surveyed and ready for your fishing camp. 3.4 acres on West Cove, \$25,000. Please call 337-569-2802.3/26 - 4/16p.

HOLMWOOD: 3896 living, 4br/4ba, 1.2 acres, gameroom, fireplace, sunroom, 30x70 shop, pool, metal roof, bell city school, \$285,000 call 540-9441. 3/26 - 4/6p

Legal Notice

FOR SALE BY BID: The Cameron Parish Mosquito Abatement District No. Parish

1 will receive sealed bids until 5:00 p.m., Thursday, April 10, 2008, at the office of Mosquito Control in Grand Lake, Louisiana, on the following vehicles:

(1) 2003 Dodge Pickup (1) 1999 Dodge Pickup

(1) 1999 Dodge Pickup

All bids must be submitted on bid forms which may be obtained from the Mosquito

FOR SALE FOR SALE: 1997 Cadillac Deville, 124,682

miles, good condition, new tires, \$5,000. Call 542-4560. 4/2 - 9p.

METAL OUTLET Metal Roofing ~ Carports ~ Metal Buildings ~ Patio Cover Kits - C's & Z's - Custom Trim -RV & Equipment Covers ~ Metal Doors ~ Windows. 2241 E. 337-625-2778.Napoleon, Sulphur. Open Mon.-Fri. 7 am-5 pm, Sat. 7 am-12 noon. tfc.

ATTRACT ATTENTION: Need promotional items for trade shows, festivals, fairs, school events, etc. Call us, we can help! Rely on Wise Ideas Printing & Promotions to help you develop a customized program for your next event. Check out our website: www.bestwiseideas.com. Call Jeffra Wise DeViney for competitive quotes & sales catalogs. Phone: 912-5063.

HELP WANTED

TALEN'S MARINE & Fuel now hiring: CDL driver w/hazmat, Cameron Dock Location. Competitive pay, excellent benefits. Contact Shana Brown, Mon. - Fri., 8:30 am - 4 pm. Phone: (337) 774 - 5480or email: shana@talensmarine.com. 3/26 - 4/2p.

YARD PERSON needed for Johnson Bayou neighborhood. Must have own equipment and be dependable. Please call for details, 337-569-2802. 3/26 - 4/16p.

NEEDED: SECURITY Guard in the Cameron Area. Pay rate: \$10 an hour. Day shift, 12 hour shifts. Must be able to pass drug screen and background check. Contact Lofton Security, 337- 433-6188 between the hours of 8-5. 4/9c

McNeese 'Grad Fest' scheduled

The McNeese Alumni Association is hosting Grad Fest 2008 for spring graduating students from 9 a.m - 5 p.m. Wednesday, April 16, in McNeese's Parra Ballroom.

According to McNeese Alumni Director Joyce Patterson, graduating students can come to one place to pick up their caps and gowns, order graduation announcements and class rings, have graduation pictures taken, obtain resume and interview assistance. pay any outstanding fees or parking fines, order transcripts for mailing, obtain answers to financial aid questions and register for prizes. She said other information available includes how to apply for graduate school and what study guides are needed to prepare for such standardized tests as the GMAT, GRE, LSAT and NTE, and how to join the Recreational McNeese Complex as an alumnus.

Give the Gift

With a Future

"Four Louisianians Lake Charles Share Their Prespective"

Congress.

ing the firm's clients in mat-

ters dealing primarily with energy legislation in

nessman and philanthropist

in Southwest Louisiana, was

elected to the Louisiana

House of Representatives in

1968 where he served for 16

years. During his tenure he

served as chairman of Ways

and Means Committee and

chairman of the Louisiana

U.S. Congress as the last

Democrat to represent the

4th Congressional District of

appointed to serve on the

House Armed Services

Businesses Committee and

the Committee on Veterans

office in Leesville and he is

president and CEO of Sweet

Lake Land & Oil Company,

the board of directors of

Merchants and Farmers

numerous professional and

nonprofit boards locally, he

also serves as National Democratic Committeeman

from Louisiana and is a

member the U.S. Rice

Federation International

Trade Committee and the

Moore, of Baton Rouge,

served 12 years as a member

of Congress representing the

6th Congressional District

from 1975-1987. He served on the Ways and Means,

Energy and Commerce,

Budget and Agriculture com-

mittees and was appointed

by the Minority Leader to

serve on the Republican

years when he was appoint-

ed by Pres. Ronald Regan as

a U.S. Representative to the

Panama Canal Consultative

Committee. He also served

as deputy secretary of the

U.S. Department of Energy,

Assistant to the President,

Deputy Chief of Staff and

Intergovernmental Affairs

under Pres. George H.W.

Moore retired as presi-

dent and CEO of American

Bush from 1989-1993.

and paper industry.

He was out of office two

Policy Committee.

Cattleman's

In addition to serving on

Leach maintains a law

was

Small

He served in the 96th

Legislative Council.

Louisiana. Leach

Committee,

Affairs.

Bank.

National

Association.

Leach, a longtime busi-

The 2008 McLeod Lecture on Louisiana Politics series present will "The Congressional Record: Four Louisianians Share Their Perspectives," featuring former U.S. Congressmen Jimmy Hayes, Chris John, Claude "Buddy" Leach and Henson Moore on stage at 7 p.m. Thursday, April 3, in Central School Auditorium, 809 Kirby St., in Lake Charles to talk about their experiences in representing Louisiana.

This event is sponsored by the McNeese State University Banners Arts and Humanities Series.

U. Louisiana's Congressmen have had a unique place on Capitol Hill, especially as it relates to the oil and gas industry, and topics relating to oil and gas, health care, wetlands and more are sure to make for a lively discussion. This year's panel moderator is Beth Courtney, president and CEO of Louisiana Public Broadcasting.

LPB will once again tape the event for statewide broadcast at a date and time to be announced. The underwriters for the LPB broadcast are AT&T Louisiana, American Press Foundation, Blue Cross/Blue Shield of Louisiana and Jeff Davis Bank.

Hayes, a native of Lafayette, was elected to the U.S. House Representatives in 1987. He represented the 7th District of Louisiana for 10 years. While in Congress, he was member of the Ways and Means Committee, House Transportation and Infrastructure Committee and the House Science and Technology Committee. He founded the "Blue Dog Caucus" in 1987.

Prior to his election, Hayes served as both state Commissioner of Financial Institutions and Commissioner of Securities where he co-authored the Louisiana Banking Code and the Louisiana Securities

Upon leaving Congress, he became vice president of government affairs for the American Counsel of Life Insurers. He is currently CEO and managing member of Washington Matters, LLC, a consulting and government relations firm representing such clients as GE, New Jersey Transit, City of Lake Charles, Louisiana Department of Transportation, Calcasieu Parish and the Port of Lake Charles. He is also CEO of Evangeline Oil Realty Company and a managing partner of Partnership 202

Community **Band Concert** Association. Prior to joining Mid-Continent, John was managing director of Ogilvy Were you Born To Be Government Relations in Washington, D.C., represent-

Wild? A member of St. Pepper's Lonely Hearts Club Band? Is Winchester Cathedral getting you down? Then on Monday, April 7


at 7 p.m. you need to Ease On Down the Road to the Musical Mystery Tour of the Lake Charles Community Band at the Lake Charles-Boston Academy of Learning Auditorium, 1509 Enterprise Boulevard.

To celebrate 40 years since the release of the Beatles' album Magical Mystery Tour in November 1967, Rod Lauderdale, with a little help from his friends in the band, will be waiting to take you away down memory lane with music selec-

tions from the era. Remember "Yesterday," "With a Little Help From My Friends," "Eleanor Rigby, and "Here Comes the Sun" the Fab Four, from "Breaking Up Is Hard to Do" by Neal Sedaka, "Surf City" and "The Little Old Lady from Pasadena" from the LLC, and North American Land Company, LLC, Lake Beach Boys? Of course Louisiana's own Al Hirt made "Sugar Lips," "Java", and "Cotton Candy" famous Charles, and is chairman of in the '60s. Another trumpeter, Herb Alpert, along with the Tijuana Brass brought us "Spanish Flea," "Whipped Cream," "The Lonely Bull," and the "Tijuana Taxi" during the decade. Composer same Henry Mancini brought us movie hits "Moon River" from Breakfast at Tiffany's. "Baby Elephant Walk" from Hatari, "Charade" and "The Pink Panther" as well as TV show themes "Mr. Lucky" and "Peter Gunn."

As always, this concert is free. So come and Take A Walk On the Wild Side. And if you can remember Woodstock, you weren't there!

The Charles Lake Community Band is supported by a partnership grant from $_{\mathrm{the}}$ Arts and Council Humanities of Southwest Louisiana and the City of Lake Charles and is also supported by a grant from the Louisiana Division of the Arts, Office of Cultural Development, Department of Culture, Recreation, and Tourism in cooperation with the Louisiana State Arts Council as administered by the Arts and Humanities Council of Southwest Louisiana.



Summer reading clinic

The McNeese State University Summer Reading Clinic will offer two sessions Mondays through Thursdays, June 9 - July 3, for students entering grades 1-6.

The morning session will run 9-11:30 a.m. while the afternoon session will be held 1-3:30 p.m.

The fee is \$175, which includes a deposit of \$25 with the completed application.

For more information or to request an application, call $_{\mathrm{the}}$ McNeese Department of Teacher Education at 475-5404.

Shrimp & **Corn Soup**

This is another recipe from the Kitchen of Jewel Boudreaux of Lafitte. Ordinarily, corn soups are one of my favorite seafood dishes, but when I ate this one, I had to have the recipe to share with you. It is one you won't be disappointed with!

1 stick butter

- 2 tbsp flour
- 1 large onion, chopped

1/4 cup green onion, hopped

1/4 cup Provolone cheese, grated

1 qt. milk

- 2 cans whole kernel corn
- 1 cans cream style corn

1 can cream of mushroom soup

 $\hat{1}$ 1/2 lb small peeled shrimp


1/2 tsp Worcestershire sauce

4 bay leaves

salt and cayenne pepper to taste

Blend flour and margarine over low heat. Add onions and saute until wilted. Add other ingredients and cook on medium heat for 40 minutes. Stir frequently to prevent scorching.

Serves 8.



The annual McLeod lecture series honors the late Bill McLeod, a prominent

Code.

Control Headquarters.

Bids should be mailed or delivered to Cameron Parish Mosquito Abatement District No. 1. 146 Theriot Road, Bell City, Louisiana 70630, and be marked "BID FORM ENCLOSED" on the outside of the envelope.

Cameron Parish Mosquito Abatement District No. 1 reserves the right to reject any or all bids and to waive formalities. Run: Mar. 27, Apr. 3, 10, 17 (M



Miller Livestock Markets, Inc. Market Report

For the Sale of **March 29, 2008**, Trading was active with a turnout of **885** Head. Compared to last week. Good attendance of Buyers with good demand on all classes of cattle.

DeQuincy (Saturday) Mar. 29: Livestock Receipts: Cattle 724, Horses 5 Hogs 32, Goats/Sheep 124. BABY CALVES: Dairy none per HD, Beef 150-200 per HD, Roping alves (125-200 lbs.) <u>1.60-2.00</u> per lb. STEER & HEIFER CALVES: 200-300 lb Steers: <u>1.30-1.80</u> per lb., Heifers: <u>1.10-1.50</u> per lb.; 300-400 lb. Steers: <u>1.20-1.40</u> per lb., Heifers: 1.10-1.20 per lb.; 400-500 lb Steers: <u>1.05-1.15</u> per lb., Heifers: <u>1.00-1.15</u> per lb.; 500-600 Lb. Steers: <u>1.00-1.10</u> per lb., Heifers: <u>.90-1.00</u> per lb.; 600-700 lb eers: <u>.85-1.00</u> per lb., Heifer: <u>.80-.90</u> per lb. CATTLE: Cutter & Utility: <u>.48-.53</u> per lb. Canners: <u>.44-.46</u> per lb.; Fat Cows: <u>.46-.48</u> per lb.; Thin Cows: <u>.30-.38</u> per lb.; Slaughter Bulls: <u>.55-.62</u> per lb.; Feeder Bulls: <u>.48-.55</u> per lb. **COW/CALF PAIRS** 850^m-1050^m per pair. **PREGNANCY TESTED** COWS: 70000-85000 per HD. HOGS: Choice Barrows & Gilts: <u>.42-.50;</u> Medium Barrov & Gilts: <u>.35-.40;</u> Butcher Pigs: <u>.65-.80</u> eeder Pigs: <u>.75-.85;</u> Sows 300-500 lbs <u>.23-28</u> per lb.; Boars: <u>.05-.10</u> per lb. HORS ES: .<u>25-.35</u> per lb. **SHEEP & GOATS:** <u>32</u>[∞] 175º per HD.

Special Horse Sale in DeQuincy, La 1st and 3rd Mondays of every month 6 p.m. - Tack 7:30 p.m. - Horses Next Sale: Monday, April 7, 2008 MILLER LIVESTOCK MARKETS, INC. DeQuincy, ĽA (337) 786-2995

in Lafayette.

John, a native of Crowley, represented the 7th Congressional District from $199\overline{7}$ to 2005 in the U.S. House of Representatives. While in Congress, he served on the House Energy and Commerce Committee.

A conservative Democrat, he is also a former member of the Louisiana House of Representatives, serving from 1987 to 1995, where his committee assignments included the House Natural Resources Committee.

Currently, John is president of the Louisiana Mid-Continent Oil and Gas

retired district judge and former state legislator. McLeod, who died in 2003, practiced law in Lake Charles for 33 vears until he was elected to a six-year term as district judge in 1990. He reentered the private practice of law upon his retirement from the bench in 1997. A distinguished public servant, McLeod also served 23 years in the Louisiana Legislature. All research materials, records and artifacts pertaining to the annual lecture will become a part of the McNeese Library Archives.



The 2008 summer session of the Governor's Program Gifted Children at for McNeese State University in Lake Charles is celebrating its 50th year. Applications for this seven-week residential summer enrichment program for gifted students are currently being accepted for the summer session scheduled June 8 - July 26.

Established in 1959 at McNeese, the program is open to junior high and high school students and emphasizes academics and fine arts. Students also participate in instrumental concerts, theatrical and musical productions, and interact

with one another during the program on the McNeese campus.

GPGC 50th Α Anniversary Reunion for alumni is planned for July 24 - 27 to coincide with the end of the summer program festivities. More information about alumni activities will be posted on the program's Web site. For more information

about the this summer program, including application procedures and scholarship assistance, call (337) 475-5446, 1-800-291-7840 or visit $_{\mathrm{the}}$ Web site at www.gpgc.org.

• NOTICE •

The Cameron Parish Police Jury's meeting time has been changed to 5:00 p.m. Monday, April 7, 2008 and will be held in the Cameron Courtroom.

Run: April 3 (A-12)





Call or come by now and make someone's day! 786-8004 or Toll Free: 1-800-256-7323



LEGAL NOTICES

LEGAL NOTICE

This is to advise that the Cameron Parish Recreation District 7 meeting in regular session convened on the 20th day of February 2008 accepted as complete and satisfactory the work performed under Project Number 2007-08; Post-Rita Restoration of Recreation Facilities pursuant to the certain contract between Delta Development of Lake Charles L.L.C. and said Cameron Parish Recreation District 7 under File No. 305810, in the Book of Mortgages, Cameron Parish, Louisiana.

NOTICE \mathbf{IS} HEREBY GIVEN that any person or persons having claims arising out of the furnishing of labor, supplies, material. etc., in the construction of the said work should file said claim with the Clerk of Court of Cameron Parish, Louisiana on or before forty-five (45) days after the first Publication hereof, all in the manner and form as prescribed by law. After the elapse of said time, the Cameron Parish Recreation District 7 will pay all sums due in the absence of any such claims or liens.

By: Angela Conner, President

RUN: Feb. 28, March 6, 13, 20, 27, April 3, 10 (F40)

LEGAL NOTICE

This is to advise that the Cameron Parish Waterworks District No. 10 meeting in special session convened on the 19th day of February, 2008 accepted as substantially complete and satisfactory the work preformed under Number 2007-05: Project Waterline Extension to Sabine pursuant to the certain contract between Teche Construction Company Inc. and said Cameron Parish Waterworks District No. 10 under File No. 303498, in the book of Mortgages, Cameron Parish, Louisiana.

HEREBY NOTICE IS GIVEN that any person or persons having claims arising out of the furnishing of labor, supplies material, etc., in the construction of the said work should file said claim with th Clerk of Court of Cameron Parish, Louisiana on or before forty-five (45) days after the first publication hereof, all in the manner and form as prescribed by law. After the elapse of said time, the Cameron Parish Waterworks District No. 10 will pay all sums due in the absence of any such claims or liens. BY: Secretary RUN: Mar. 13, 20, 27, Apr. 3, 10,

17, 24 - M 21

CAMERON PARISH GRAND CHENIER **RECREATION DISTRICT #9** MINUTES OF MEETING

February 11, 2008 Present: Darrell East, Nina Jones, Christa Richard, Charlotte Hess

Absent: Kris Bonsall, Jake Fontenot.

Guest: Lonnie Harper, Thomas McDaniel, John Cavanagh.

A meeting of the board of directors of the Cameron Parish Recreation District No. 9 was held at Rockefeller Refuge, Monday, February 11, 2008, at 5:30 p.m.

On motion of Nina Jones, second by Charlotte Hess, and carried, the board approves minutes from previous meeting held January 7, 2008.

Christa On motion of Christa Richard, second by Nina Jones,

Scotty Badon updated the board on the shop and office repairs which were covered by insurance after Hurricane Rita.

In new business, Marsha Trahan, Curtis Trahan and Scotty Badon met with FEMA representatives regarding reimbursement for items not covered by insurance. Marsha will be in contact with FEMA as the required conditions are met.

The board was presented with and discussed the 2006 Audit Report, and on a motion by Carol Trahan, seconded by Ivan Barentine and carried, authorized by Curtis Trahan to sign the Engagement letter assigning McElroy, Quirk & Burch for the 2007 Audit.

A motion was made by Ricky Romero, seconded by Rogerest Romero and carried to give authorization for Board President to approve the contract laborers time and pay weekly. After reviewing the 2008

meeting schedule, a motion was made by Ricky Romero, seconded by Ivan Barentine and carried to accept as read.

Juror Sonny McGee informed the board about the Wetland Alliance and after discussion a motion was made by Rogerest Romero, seconded by Carol Trahan and carried, to request that Curtis Trahan be appointed to that board.

Bob Dill voiced his concerns about the culverts at Long Beach. After discussion, the board asked Scotty to check prices on concrete culverts. Marsha Trahan will send in a request to the Police Jury asking for assistance from the road crew in placing new culverts.

On a motion by Rogerest Romero, seconded by Carol Trahan and carried, the following permits were approved.

LCUP#080201-LEGACY RESOURCES CO. LP LCUP#080209-ENERGY XXI

GULF COAST, INC. LCUP#080212-LEGACY

RESOURCES CO, LP LCUP#080211-DORE ENER-

GY CORPORATION Scotty Badon gave salinity

readings. On a motion by Rogerest Romero, seconded by Ricky Romero and carried, the board adjourned.

/s/ Curtis L. Trahan Curtis L. Trahan/President Attest: /s/ Marsha Trahan

Marsha Trahan RUN: April 3 (A3)

> PROCEEDINGS CAMERON PARISH WATER

AND WASTEWATER DISTRICT NO 1

February 28, 2008 The Cameron Parish Water and Wastewater District No. 1 Board met in regular session on Thursday, February 28, 2008 at 6:00 p.m. in the water district office located at 126 Ann Street in the town of Cameron, Louisiana.

Members present were: J. C. Murphy, Bobby Doxey, James Boudreaux, Tammy Peshoff, Paul Duhon.

Absent: Tony Porche, Angie Brown. President J. C. Murphy called

the meeting to order.

On a motion by Paul Duhon, seconded by James Boudreaux, and carried to add to the agenda a request to the Cameron Parish Police Jury to reduce the Cameron Parish Water and Wastewater District Number One

an unnamed ditch thence to the Calcasieu Ship Channel, waters of the state classified for the primary contact recreation, secondary contact recreation, oyster propagation, and propagation of fish and wildlife. Under the SIC Code 4925, the applicant proposes to discharge stormwater, firewater pump test water, vaporizer overflow, washdown water, and treated sanitary wastewater to the Calcasieu Ship Channel via effluent pipe from a proposed liquid natural gas facility currently under construction.

this proposed source is made into

During the preparation of this permit, it has been determined that the discharge will have no adverse impact on the existing uses of the receiving waterbody. As with any discharge, however, some change in existing water quality may occur.

This permit was processed as an expedited permit in accordance with LAC 33:1. Chapter 18.

Written comments, written requests for a public hearing or written requests for notification of the final decision regarding this permit action may be submitto Ms. Soumaya Ghosn at ted LDEQ, Public Participation Group, P. O. Box 4313, Baton Rouge, La. 70821-4313. Written comments and/or written requests must be received by 12:30 p.m., Wednesday, May 7, Written comments will be 2008. considered prior to a final permit decision

If LDEQ finds a significant degree of public interest, a public hearing will be held. LDEQ will send notification of the final permit decision to the applicant and to each person who has submitted written comments or a written request for notification of the final decision.

The application, draft permit, and statement of basis are available for review at the LDEQ. Public Records Center, Room 127. 602 North 5th Street, Baton Rouge, LA. Viewing hours are from 8:00 a.m. to 4:30 p.m., Monday through Friday (except holidays). The available infor-mation can also be accessed electronically the on Document Electronic Management System (EDMS) on the DEQ public website at www.deq.louisiana.gov.

Inquiries or requests for additional information regarding this permit action should be directed to Ms. Valerie Powe, LDEQ, Water Permits Division, P. O. Box 4313, Baton Rouge, LA 70821-4313, phone (225) 219-3135.

Persons wishing to be included on the LDEQ permit public notice mailing list or for other public participation related questions, should contact the Public Participation Group in writing at LDEQ, P. O. Box 4313, Baton Rouge, LA 70821-4313, by email at deqmaillistrequest@la.gov or contact the LDEQ Customer Service Center at (225) 219-LDEQ (219-5337)

Permit public notices including electronic access to the draft permit and statement of basis can be viewed at the LDEQ permits public notice webpage at www.deq.louisiana.gov/apps/pub Notice/default.asp and general information related to the public participation in permitting activbe viewed can ities at www.deq.louisiana.gov/portal/tab id/2198/Default.aspx.

Alternatively, individuals may elect to receive the permit public notices via email by subscribing to the LDEQ permits public notice List Server at www.doa.louisiana.gov/oes/list-

Little, Battlement; Patricia A Hackberry; Little, Daniel Lonthier. Grand Lake

Roxanne L. Lonthier, Lake Charles; Misty D. Mallett, Cameron; Dorothy M. Manuel, Lake Charles; Joseph Martin, Creole; Donas C. Matheson, Grand Chenier; Charles A. McDaniel, Cameron; Judith C. McInnis, Lake Charles; Perri D. McKnight, Cameron; Kelly H. Monceaux, Lake Charles; Scott P. Myers, Lake Charles.

Joany Marie Peshoff, Grand Chenier; Tremayne J. Picou, Bell City; Álice Rambo, Cameron; Thomas M. Reno, Cameron; Glenn J. Richard, Gueydan; Lester J. Richard Jr., Grand Chenier; Michael T. Richard, Grand Chenier; Chrystal G. Robideaux, Lake Charles; Kelly A. Rosteet, Grand Lake; Penny K.

Saltzman, Lake Charles. Doris W. Saunier, Hackberry; Letha Mae Savoie, Cameron; Kristin Scherer, Cameron; Franz Schmulling, Cameron; Gayla Shove, Hackberry; Joan W. Simon, Hackberry; Tressie L. Smith, Cameron; Jennifer K. Soileau, Lake Charles; Lee R. Stevens, Lake Charles; Cody J. Styron, Creole.

Ernest H. Taber, Lake Arthur; Angela L. Theriot, Lake Charles; Angela Renee Theriot, Lake Charles; Michele Thomas, Lake Charles; Serena D. Thompson, Cameron; Crystal Lee Toureau, Cameron; Jennifer L. Vincent, Bell City; Janet B. Cameron; Walker, Shirley D. Wilson, Cameron; Michael J. Young, Lake Charles. Run: April 3 (A 6)

> PROCEEDINGS CAMERON PARISH WATERWORKS DISTRICT NO. 9 MARCH 5, 2008

The Parish Cameron Waterworks District No. 9 met in special session on Wednesday, March 5, 2008, at 5:00 p.m., at Office, Grand Waterworks Chenier, Louisiana.

The following members were present: Wendell Rutherford, Thompson McCall, and Velma Doland, Theodore Broussard. Members Absent: None. Also in attendance were Mike Elliott, C.P.A., Thomas McDaniel, Jay Rutherford, Pat Campbell, Darrell Williams, Kevin Warner. It was moved by Mr. Rutherford, seconded by Mr.

Broussard, and carried, that the meeting be called to order. It was moved by Mr. Broussard, seconded by Mrs.

Doland and carried, that the reading of the minutes of the previous meeting be dispensed. It was moved by

Mr. Rutherford, seconded by Mrs. Doland and carried, that the financial statement, be and the same is hereby approved.

It was moved by Mr. Broussard, seconded by Mrs. Doland and carried, that the bid for official journal of the district for year 2008, be opened and tabulated.

The bid of the Cameron Pilot being the only bid, said bid rate to be \$6.00 per square (100) words for each insertion, it was moved by Mr. Rutherford, seconded by Mr. Broussard, and carried that the bid of the Cameron Pilot be and the same is hereby accepted. Guest addressing board: Pat Campbell/Flush Valve, Mike Elliott/ Financial, Darrell Elliott/

Williams/Financial. It was moved by Broussard, seconded by Mrs. Doland and carried, that at the request of Mr. Pat Campbell, Flush Valve be relocated.

MOVABLE/IMMOVABLE ON PROPERTY FOR THE YEAR 2007

THAT I HAVE MAILED CER-TIFIED NOTICES, WITH RETURN RECEIPT REQUEST-ED, TO EACH DELINQUENT TAX DEBTOR AS REQUIRED BY R.S.47:210.

THAT THE TAXES FOR 2007 ON THE ATTACHED LIST OF ASSESSMENTS ARE STILL DUE AND UNPAID.

THIS LIST IS COMPILED RECORDED IN THE AND OFFICE OF THE CLERK OF COURT, CAMERON PARISH, LOUISIANA IN ACCORDANCE WITH LA. REVISED STATUE 47:2180 AND SHALL BE RECEIVED BY THE COURTS AS EVIDENCE.

/s/ Theos Duhon THEOS DUHON, SHERIFF AND

EX-OFFICIO TAX COLLECTOR DATED: MARCH 31, 2008 WITNESSES:

/s/ Belinda Dockins **BELINDA DOCKINS** /s/ Carla S. Richard CARLA S. RICHARD

PARISH TAX SALE OF MOVABLE AND IMMOVABLE PROPERTY

PARISH OF CAMERON VERSE

DELINQUENT TAX DEBTORS OFFICE OF SHERIFF AND EX-OFFICIO TAX COLLECTOR PARISH OF CAMERON

The amount of taxes advertised does not include interest advertising cost. and Call 337/775-5826 for the total amount due.

All taxes paid after April 1, 2008 must be paid with cash, money order or cashier's check. No personal checks will be accepted after that date.

By virtue of the authority vested in me by the constitution and the laws of the State of Louisiana, will sell at the principal front door of the courthouse in which the Civil District Court of the Parish of Cameron is held, within the legal hours of judicial sale beginning at 11:00 A.M. on

Wednesday, May 7, 2008 and continue on each succeeding day until said sale is completed, all movable and immovable property on which taxes are now due to the Parish of Cameron, as well as all other taxes in the year 2007 together with interest thereon from the first day of January, 2007 at the rate of twelve percent per annum, one percent per month, or any part thereof until all costs are paid.

The names of such delinquent tax payers, the amount of taxes due by each on theassessment rolls for said year, the movable and immovable property assessed to each to be offered for sale are as follows, to-wit:

Tax Notice#: 100004100; BROUSSARD, MILDRED W, 1401 LACOUR LANE, LAKE ARTHUR, LA 70549

TAXES: 0.84 WITH INTER-EST AND COST TO BE ADDED. TOTAL ACRES: .60 AC. UND /14 INT IN UND 1/2 INT IN A CLAIM FOR UND 1/5 INT IN ABOUT 6 ACS IN SW PORTION OF LOT 1 AMONG HRS OF LUCIUS BROUSSARD #113969 235 - 169.(#200332 624-389) (#198643 616-348 #214138 694-529 #218741 709-990 #221170 #223138 721-357 731-61 #234772) (#295048) Cert#7103 $4266\ 4990\ 0578\ 0296$

Tax Notice BROUSSARD, Notice#: 100004120: MORRIS ANTHONY, 1401 LACOUR STREET, LAKE ARTHUR, LA 70549TAXES: 17.47 WITH INTER-EST AND COST TO BE ADDED. TOTAL ACRES: 9.70 ACS. 9.695 ACS OF LOT 2A OF LUCIUS BROUSSARD EST IN SEC 5 T12S R3W PER PLAT #182240 (FROM M BROUSSARD #295048) Cert#7103 4266 4990 0578 0302 Tax Notice#: 100005800; CONNER, DOLORES B ESTATE ET AL % CHRIS-TELLE LALANNE, 5050HECKER RD, IOWA, LA 70647 TAXES: 577.62 WITH INTER-EST AND COST TO BE ADDED. UND 1/7 INT IN LOTS 10, 11, 15, 16, 17 & 18 BLK 5; LOTŚ 13 & 14 BLK 6 TOWNSITE OF LAKE SIDE IN SEC 2 T12S R4W. (#131766 300-269), LOTS 1 & 2 BLK 5 LESS N 200 FT & S 440 FT OF PLAT OF LAKE SIDE OF N/2 SEC 1 & N/2 SEC 2 T12S R4W. (#146355 356-317) N 200 FT OF LOTS 1 & 2 OF BLK 5 OF LAKESIDE IN SECS 1 & 2 T12S R4W. (#120071 290-679) (#225374 742-18 COMPROMISE WITH LAKESIDE DEVELOPMENT WHEREIN LAKESIDE QUIT-CLAIMS THE FOLL TO EARL CONNER SR: A CERTAIN TRACT CONTG 1.407 ACS IN SEC 2 T12S R4W DES AS TRACT 33 & TRACT 8 PER UNIT PLATS #224495 & #224496) LOTS 7, 8 & 9 BLK B BEING A PORTION OF LAKE-SIDE SUB IN FRL N/2 SEC 2 T12S R4W (#228769 757-157) (#265276 911-568) DOLORES B CONNER 1/2 W/USUFRUCT OF OTHER 1/2, CHRISTELLE C LALANNE 1/14. EARL J CON-NER JR 1/14, MARK D CONNER 1/14, NANETTE C BENOIT 1/14, MOUTON BRECCA C ROBERT C CONNER 1/14, HEN-DRINA C KIBODEAUX 1/14 Cert#7103 4266 4990 0578 0319 Tax Notice#: 100008225: FUSELIER, JOHN RICHARD & APRIL, 486 LOUISIANA AVE, GUEYDAN, LA 70542 TAXES: 165.41 WITH INTER-EST AND COST TO BE ADDED. .229 ACS M/L IN N/2 SEC 2 T12S R4W DES AS BEG A PT LOC N 89 DEG 42 MIN 20 SECS W 1506 FT FROM SE COR OF N/2 SEC 2, N 89 DEG 42 MIN 20 SECS W 100 FT, N 100 FT, S 89 DEG 42 MIN 20 SECS E 100 FT, S 100 FT TO PT OF BEG BEING A PORTION OF LOT 23 BLK 4 OF OLD TOWNSITE OF LAKE-SIDE W/IMPS KNOWN AS LOTS 1 & 2 OF LOT 23 BLK 4. (#174588) (#240795 816-304) .115 ACS M/L IN N/2 SEC 2 T12S R4W DES AS COM AT A PT LOC N 89 DEG 42 MIN 20 SECS W 1406 FT FROM SE COR OF N/2

SEC 2 T12S R4W, N 89 DEG 42 MIN 20 SECS W 200 FT, N 100 WHICH SD PT IS THE PT OF BEG, S 89 DEG 42 MIN 20 SECS E 100 FT, N 50 FT, N 89 DEG 42 MIN 20 SECS W 100 FT. S 50 FT TO BEG BEING A POR-TION OF LOT 23 BLK 4 OF OLD TOWNSITE OF LAKESIDE KNOWN AS LOT 3 OF LOT 23 BLK 4. (#188596 560-433 #188587 560-436 #238937 808-852)(#250639 857-722) (FROM C RICHARD #298256) Cert#7103

4266 4990 0578 0326 100018300; Tax Notice#: RACCA, JULIE ARRANT % JULIAN & MARGARET ARRANT, P O BOX 422, HAYES, LA 70646

TAXES: 8.43 WITH INTER-EST AND COST TO BE ADDED.

* TOTAL ACRES: 1 AC. UND 1 AC INT IN ALL THE FOLL: UND 1/40 INT IN FOLL: FRL NE/4SE/4 SEC 13, E/2SE/4, SE/4SW/4 SEC 12 T15S R5W; 9 ACS LOT IN E/2SW/4 SEC 18; 32.45 ACS IN SW/4NW/4, FRL W/2SW/4 SEC 18; ALL IRR SEC 37 LESS 17.26 ACS OFF W END & LESS 10 ACS IN SE PORTION & LESS 2.25 ACS ON E SIDE, LEAVING A BAL OF 37.85 ACS; ALL IN IRR SEC 37 T15S R4W (#82800 136-56)(#234271 783-717) Cert#7103 4266 4990 0578 0371

Tax Notice#: 101027100; HEBERT, AUDREY ET AL, 3415 AVERY ISLAND RD, NEW IBERIA, LA 70560

TAXES: 49.33 WITH INTER-EST AND COST TO BE ADDED. * TOTAL ACRES: 36.52 ACS.

45.65 ACS: LOT A (4) THE S'RN 2 ACS OF N/2NE/4NE/4 & $\begin{array}{c} \text{ACS} & \text{OF} & \text{AV2RP/4} \\ \text{M/2S/2NE/4SE/4} & \text{SEC} & 26 \\ \text{R3W.} & (12.50 \\ \text{ACS}) \\ \text{LOT} & \text{B} & (4) \\ \text{W/2W/2} & \text{OF} \\ \text{LOT} & \text{C} \\ \text{OF} \\ \text{TR} & 2 \\ \text{OF} \end{array}$ PARTN OF A. MARCEAUX (31.65 ACS) LOT C (4) THE E'RN 1-1/2 AC OF WRN 4 ACS OF SW/4SW/4 SEC 2 T13S R3W. (1.50 ACS) ANDREW R. HEBERT 1/5, AUDREY MAY HEBERT 1/5, JORSAY & AUDREY FAULK 2/5 (#176881 (#176882501-48)501-46)(#250991 859- AFFID OF DON-ALD G HEBERT) Cert#7103 4266 4990 0578 0531

Tax Notice#: 101029450; JENSEN, KATHERINE D., 101029450; 1622 NORTH 72ND STREET, APT #1, OMAHA, NB 68114

TAXES: 174.14 WITH INTER-EST AND COST TO BE ADDED.

* TOTAL ACRES: 143.5 ACS. AN UNDIVIDED 1/5 INTEREST IN THE FOLLOWING: UND 1/2 INT IN THE FOLL: NE/4NE/4, W/2NE/4, NW/4, N/2SW/4, SW/4SW/4 SEC 3; FRL SEC 4; FRL N/2 SEC 9; FRL W/2NW/4, SE/4NW/4, FRL NE/4SW/4, FRL NW/4SE/4, W/2NE/4 SEC 10 T13S R3W. (#249408 853-384) (DONATION FROM WILLIAMS TRUST #287042 987-702) Cert#7103 4266 4990 0578 0586

Tax Notice#: 101052800; RICHARDSON, PAUL E % CHRISTINE VOTAW, 11723 MAYES DR, WHITTIER, CA 90604

TAXES: 9.46 WITH INTER-EST AND COST TO BE ADDED.

* TOTAL ACRES: 2.94 ACS. 50% INTEREST IN THE FOL-LOWING PER T/SALE #299399: 99% INT IN 99% INT IN: ALL BLK 1 INCL THE SIDE OF A MARSH LINE DRAWN FROM PT E OF LOT 1 NEAR LAKE BANK RUN S IN A STRAIGHT LINE TO S LINE OF BLK 1 INTERSECTING OF LAKESIDE T12S R4W (#54146 Q/C FROM FLORENCE SHANNON) (#164573) (T/SALE #204526 FROM PAUL E RICHARDSON) (REDEMPTION #217011 705-101) UND 99% INT IN: ALL BLK 1 INCL THE SIDE OF A MARSH LINE DRAWN FROM PT E OF LOT 1 NEAR LAKE BANK RUN S IN A STRAIGHT LINE TO S LINE OF BLK 1 INTERSECT-ING OF LAKESIDE T12S R4W (#164573 439-231) (T/SALE #204526 LESS 99%) (REDEMP-TION #217105 705-343) (#299399 LESS 50% PER T/SALE #299399 TO MCKINLEY WAYNE GUIDRY & ASS'D TO HIM) (LESS 20% OF REMAINING @ T/SALE #303941 TO MCKINLEY WAYNE GUIDRY) Cert#7103 4266 4990 0578 0685

and carried, the board authorized Lonnie Harper to draw plans and specs on PW #4222.

On motion of Nina Jones, second by Christa Richard, and carried, the board approves payment of invoices.

On motion of Charlotte Hess. second by Christa Richard, and carried, the board approves finance report as presented.

On motion of Christa Richard, second by Nina Jones, and carried, the meeting was adjourned.

BOARD MEMBER /s/ Darrell East Darrell East PRESIDENT

/s/ Kara Bonsall Kara Bonsall SECRETARY RUN: April 3 (A 1)

ATTEST

ADVERTISEMENT FOR BIDS

Cameron Parish Water and Wastewater Dist. #1 will be accepting bids for prices per pound for Chlorine gas, and prices per gallon for Polyphosphates, until 3:00 p.m. April 24, 2008.

All bids must be submitted on bid forms which may be obtained during normal business hours at the Cameron Parish Water and Wastewater Dist. #1 Office at 126 Ann Street in Cameron. RUN: April 3, 10, 17 (A 2)

PROCEEDINGS

CAMERON PARISH GRAVITY DRAINAGE DISTRICT NO. 7

The Cameron Parish Gravity Drainage District No. 7 board met for the regular meeting at 6:30 p.m. on February 21, 2008.

Members present: Curtis L. Trahan, Ivan Barentine, Ricky E. Carol Trahan, Romero, Rogerest Romero.

Absent: None

Guests: Marsha Trahan, Scotty Badon, Magnus "Sonny McGee, Bob Dill.

A motion was made by Ricky Romero, seconded by Ivan Barentine and carried to approve the January 17, 2007 minutes.

A finance report was given by Marsha Trahan.

A motion was made by Carol Trahan, seconded by Ricky Romero and carried to approve and pay bills.

In unfinished business: On a motion by Carol Trahan, seconded by Rogerest Romero and carried, the board will purchase central air and heat for the office from 4K Services INC.

Scotty Badon informed the board that the staff gauges have been installed.

Board from seven members to five members.

On a motion by James Boudreaux, seconded by Bobby Doxey and carried to approve and dispense from reading of the January minutes.

On a motion by James Boudreaux, seconded by Paul Duhon and carried to approve the financial statement.

On a motion by Bobby Doxey, seconded by Tammy Peshoff and carried that the bills for the month be paid.

On a motion by James Boudreaux, seconded by Paul Duhon and carried to accept Griner Drilling Service, Inc. as the low bid contractor to drill a new water well at the Ann Street well site.

On a motion by Bobby Doxey, seconded by Tammy Peshoff and carried to adopt The Cameron Parish Pilot as the official news journal for 2008.

On a motion by Paul Duhon, seconded by James Boudreaux and carried to Non-Renew Western Surety Bond #14312499 and increase the coverage limit on Bond #14260775.

On a motion by Paul Duhon, seconded by James Boudreaux and carried to request to the Cameron Parish Police Jury to reduce the Cameron Parish Water and Wastewater District Number One board from seven members to five members.

On a motion by Paul Duhon, seconded by James Boudreaux and carried there being no further business the meeting stands adjourned.

/s/ J. C. Murphy J. C. Murphy, President Cameron Parish Water &

Wastewater District #1 /s/ Kathryn Guilbeau Kathryn Guilbeau, Secretary

RUN: April 3 (A 4)

PUBLIC NOTICE LOUISIANA DEPARTMENT OF ENVIRONMENTAL QUALITY (LDEQ) CAMERON LNG, LLC & CAMERON LNG FACILITY DRAFT WATER DISCHARGE PERMIT

The LDEQ, Office Environmental Services, isaccepting written comments on a Louisiana Pollutant draft Discharge Elimination System (LPDES) permit prepared for Cameron LNG, LLC, Cameron LNG Facility. Post Office Box 439, Hackberry, Louisiana, 70645. The facility is located at 301 Main Street, Hackberry, Louisiana, Cameron Parish. The principal discharge from

serpage/ldeq_pn_listserv.htm

ÂÌI correspondence should specify AI Number 99407, Permit Number LA0123455, and Activity Numer PER20070002. RUN: April 3 (A 5)

JURY LIST

The following Cameron Parish citizens have been called to serve a term of duty on the Petit Jury starting May 5, 2008:

Susan D. Adaway, Creole; John W. Amick, Jr., Cameron; Jessica R. Anderson, Lake Charles; Victoria L. Aucoin, Cameron; Mary Chantell Bailey, Cameron; Tommy D. Bakert, Cameron; Nancy W. Barrett, Lake Charles; Rusty S. Benson, Cameron: Betty T. Bernall, Cameron; Betty T. Bernall, Cameron; David A. Boudreau, Grand Chenier.

Boudreaux, Cassy L. D'Juana Hackberry: Boudreaux, Cameron; John M. Boudreaux, Grand Chenier; Reesa B. Boudreaux, Cameron; Chenier; Honor B. Bourgue, Lake Charles; Charlie M. Brasseaux, Grand Chenier; Charles R. Broussard; Lake Arthur; Darla A. Bullock, Creole; Terry Burke, Cameron; James E. Burroghs, Cameron.

Paula P. Burrow, Lake Charles; Jimmy W. Cole, Cameron; Patricia M. Cole, Cameron; Mary Katherine Collins, Lake Charles; Jan V. Conner, Bell City; Patrick S. Covinton, Lake Charles; Jennifer Crittenden, Cameron; William E. Deloy, Cameron; Julie M. Dibble, Lake Charles, William J. Dore, Lake Charles. Christopher E.

Dosher, Bluffton; Nayshell L. Doxey, Cameron; Shawn Michael Duhon, Grand Lake; Ronald J. Dupuy, Plaucheville; Joseph G. Dyson, Cameron; Shenah E. Fountain, Cameron; Susan O. Gagneaux, Gueydan; Cathy D. Garven, Lake Charles; Blane Gauthier, Creole; Florence C. Gilbert, Hackberry.

Charles H. Groce, Lake Charles; Lori LeDoux Hargrave, Gueydan; Lonnie G. Harper, Grand Chenier; Clifford D. Hebert, Lake Charles; Debra L Henderson, Creole; Victoria T. Holt, Hackberry; Bernadette M. Hudson, Gueydan; Santana Renee Jinks, Hackberry; Joseph A. Johnson, Creole; Phyllis D. Johnston, Lake Charles.

Robert M. Kelley, Grand Chenier; Kimberly A. Langley, Lake Charles; Amanda L. Latiolais, Lake Charles; Travis R. Lavergne, Lake Charles; Charles R. LeBouef, Creole; Barbara J. Leger, Hackberry; Margaret A. Little, Grand Chenier; Melanie L.

It was moved Mr. by Broussard, seconded by Mr. Rutherford and carried, that all monthly bills be and the same are hereby approved for payment.

There being no further business and upon motion of Mr. Broussard, seconded by Mr. Rutherford and carried, the meeting was declared adjourned. APPROVED:

/s/ Thompson McCall THOMPSON MCCALL, PRESIDENT CAMERON PARISH WATERWORKS DISTRICT NO. 9

ATTEST: /s/ Wendell Rutherford WENDELL RUTHERFORD, ACTING SECRETARY Run: April 3 (A 8)

LEGAL NOTICE

This is to advise that the Cameron Parish Waterworks District 9 meeting in regular session convened on the 27th day of March 2008 accepted as complete and satisfactory the work per-formed under Project Number 2007-03: Post-Rita Restoration of Storage Building in Grand Chenier pursuant to the certain contract between Shannon Smith Construction, Inc. and said Cameron Parish Waterworks District 9 under File No. 305291, in the Book of Mortgages,

Cameron Parish, Louisiana. NOTICE IS HEREBY GIVEN that any person or persons having claims arising out of the furnishing of labor, supplies, material, etc., in the construction of the said work should file said claim with the Clerk of Court of Cameron Parish, Louisiana on or before forty-five (45) days after the first publication hereof, all in the manner and form as prescribed by law. After the elapse of said time, the Cameron Parish Waterworks District 9 will pay all sums due in the absence of any such claims or liens.

BY: Thompson McCall,

Run: April 3, 10, 17, 24 & May 1, 8, 15 (A 9)

NOTICE

STATE OF LOUISIANA PARISH OF CAMERON BE IT KNOWN THAT I. THEOS DUHON, SHERIFF AND EX-OFFICIO TAX COLLECTOR PARISH FOR THE

CAMERON, STATE OF LOUISIANA, IN ACCORDANCE WITH THE LAW, DO HEREBY CERTIFY THE FOLLOWING: THAT THE ATTACHED LIST IS A TRUE AND COMPLETE LIST OF ALL TAX DEBTORS OWING DELINQUENT TAXES

200002690 Tax Notice#: WARD 02 PARCEL NUMBER: 0200002690; BALLARD EXPLORATION CO INC, 1021 MAIN ST STE 2310, HOUSTON, TX 77002

TAXES: 19.52 WITH INTER-EST AND COST TO BE ADDED.

* TOTAL ACRES: 8 ACS. W/2 OF THE FOLL: E 8 ACS OF SE/4NW/4 & NE/4SW/4 SEC 8 T14S R6W (FROM L HARPER ET AL #279298 961-88) E/2 OF THE FOLL: E 8 ACS OF SE/4NW/4 & NE/4SW/4 SEC 8 T14S R6W (FROM C BYRD ET AL #279297 961-85) Cert#7103 4266 4990 0578 1163

Tax Notice#: 200033700; KENNEDY, BOYD JR & SALLY F, 497 HARDWOOD DR, LAKE CHARLES, LA 70611 TAXES: 129.45 WITH INTER-

EST AND COST TO BE ADDED. TOTAL ACRES: .90 ACS.

BEG AT A PT WHICH IS 250.49 FT S 83 DEG 31 MIN 19 SECS E FROM NW COR OF LOT 7 OF WARREN MILLER SUB, SD PT OF BEG IS 2744.55 FT S 29 DEG 22 MIN 24 SECS E FROM NW COR OF SEC 32 T14S R7W, S 06 DEG 29 MIN 02 SECS W 231.98 FT, S 85 DEG 53 MIN 01 SECS E 172.65 FT. N 06 DEG 29 MIN 02 SECS E 224.87 FT, N 83 DEG 31 MIN 19 SECS W 172.51 FT TO MIN 17 BEG IN SEC 32 T14S R7W & CONTG .90461 AC W/IMPS (#244751 832-627 FROM WARREN MILLER) (1980 28 X 70 DBLWIDE CENTURION SER# C5491 A & B) Cert#7103 4266 4990 0578 1224

Tax Notice#: 201008410; BOURQUE, MICHAEL V & LAURIE K, 514 TARTAN, NEW IBERIA, LA 70563

TAXES: 71.36 WITH INTER-EST AND COST TO BE ADDED. LOT 5 WOODROW BROUS-

SARD SUB #1 OF LOTS 5-10 WARREN MILLER SUB #1 SEC 32 T14S R7W (#189931 567-131) (#250194 856-309) (#276837 953-141) 1980 WESTERN MANSION



SER NO. A680476ALS1488 LOC @ 119 JAY LANE Cert#7103 4266 4990 0578 1316

Tax Notice#: 201020900; DUPUIE, ELODIE LOTTIE ET AL, P O BOX 306, LAKE ARTHUR, LA 70549 TAXES: 22.71 WITH INTER-

EST AND COST TO BE ADDED. TOTAL ACRES: 12.62 ACS AN UND 1/4 INT IN AND TO THE FOLL: SE/4NW/4 AND E 10.50 ACS OF SW/4NW/4 SEC 13 R6W T14S (12.62)AC INT)(#106210 208- 753)(#244924 RITATION 210 205- (55)(#244924 833-160) ELODIE L DUPUIE: LIFETIME USUFRUCT & PENNY E FONTENOT: OWN-ERSHIP Cert#7103 4266 4990 0578 1392

Tax Notice#: 201056550; ROAD HOME CORPORA-TION, 1201 NORTH THIRD ST, SUITE 7-290, BATON ROUGE, LA 70802

TAXES: 1.02 WITH INTER-EST AND COST TO BE ADDED. * TOTAL ACRES: .23 AC. BEG AT A PT WHICH IS THE SE COR OF TRACT E OF THE PAUL DUHON ET AL PARTN, THENCE FROM SD PT OF BEG PROCEED ALONG THE E LINE OF SAID TRACT E 100 FT, W PRL TO N LINE OF TRACT E 100 FT, S PRL TO W LINE OF TRACT E 100 FT, E ALONG S LINE OF TRACT E 100 FT TO BEG CONTG .23 AC M/L PER PARTN #205090 648-222. (#252818 866-792) (FROM PHILLIP & ANITA BELL 866-792) (FROM #304981) Cert#7103 4266 4990 0578 1552

Tax Notice#: 201056551; ROAD HOME CORPORA-TION, 1201 NORTH THIRD ST, SUITE 7-290, BATON ROUGE, LA 70802

TAXES: 83.02 WITH INTER-EST AND COST TO BE ADDED. *TOTAL ACRES: .434 ACS. BEG ON N SIDE OF PUB HWY, 286-1/2 FT W'LY FROM INTER-SECTION ON N LINE OF SD HWY WITH W LINE OF E. O. STEWART HRS PROP. (BEING LINE OF E 26 ACS OF E/2E/2NW/4 SEC 1 T15S R7W, N

70 FT, W 310 FT, S 52 FT TO N LINE OF SD PUB HWY, E'LY DIR FOLL N LINE OF SD PUB HWY TO PT OF COM. CONTG 1/2 ACS M/L. (#230510 766-#229006 758-208 #229007 758- $210) (\#234475\ 784\text{-}433)\ (\#246598$ 840-9) (#306964 CASH SALE FROM GLENDA M HUBER) Cert#7103 4266 4990 0578 1569 Tax Notice#: 300031600; DAIGLE, BRENDA BENOIT,

312 ANN DR, SULPHUR, LA 70663 TAXES: 52.91 WITH INTER-

EST AND COST TO BE ADDED. LOT 3 OF DANIEL ROUX'S SUB OF PART OF LOTS 1 & 2 OF SEC 31 T15S R9W W/IMPS (#90000 162-309 ARCENEAUX CONNER TO DORESTAN & ALBERTA BROUSSARD) (#232439 775-304 SALE D BROUSSARD TO O SALTZ-MAN) (#233854 782-56 DON O SALTZMAN TO SARCENEAUX) (#235580 ACT OF CORR D BROUSSARD TO O SALTZ-MAN) (#235581 ACT OF CORR O SALTZMAN TO SARCENEAUX (CORR #245222 834-367) (AMD JUDG #246594 840-8) (CORR #246607 840-43) (CORR #246608 840-45) (#246916 841-605 SALE)

Cert#7103 4266 4990 0578 1705
 Tax
 Notice#:
 300032767;
 (#186322
 550-137).
 (COMM

 DANIELS,
 CAROLYN
 ROME
 PROP SETTLE
 #230617
 766-643)

NUNEZ) (#260894 897-824 Q/CLAIM FROM CARL & RUTH FAULK) Cert#7103 4266 4990 0578 1736

Tax Notice#: 300057700; ISTRE, FAGON & MARRIA, MURPHY 190LANE, CAMERON, LA 70631

TAXES: 45.11 WITH INTER-EST AND COST TO BE ADDED. TOTAL ACRES: 15.77 ACS THE W/2 OF E 2/3 OF NW/4NE/4 SEC 31 T14S R8W (13.33 ACS) (#160476 417-374) MARRIA L. ISTRE UND 1/2 INT; FAGON M. ISTRE UND 1/2 INT. (#239998 812-780 & INCL IN THIS ASS-M'T) FAGON ISTRE 1/2 & MAR-RIA HENDRIX 1/2 INT IN THE FOLLOWING DESC PROPER-TY: BEG AT A PT ON WEST LINE OF NW/4NE/4 SEC 31 T14S R8W 326.5 FT NORTH OF SW COR THEREOF, THEN NORTH ON WEST LINE OF SD NW/4NE/4, 494 FT, THEN EAST 289.08 FT TO LAND ALLOTTED HEREIN TO LEON G SAVOIE, THEN SOUTH ON WEST LINE OF LAND ALLOTTED TO LEON GUIDRY SAVOIE 493.7 FT TO THE NE COR OF LAND HERE-IN ALLOTTED TO AUDREY DAIGLE, THENWEST FOL-LOWING NORTH LINE OF AUDREY DAIGLE 289.08 FT TO THE WEST LINE OF NW/4NE/4 & PT OF BEG, LESS A TRACT 200 FT NORTH & SOUTH BY 181 FT EAST & WEST SOLD TO MASON ISTRE LEAVING A BALANCE OF 2.45 ACS. (#207375 659-740 SUCC OF PIERRE SAVOIE) (#243671 827-594 SUCC OF EDDIE MAE SAVOIE) (#243715 828-134 PARTN OF PROPERTY) Cert#7103 4266 4990 0578 1804

Tax Notice#: 300071472; **LEB-BAR, SAID**, P O BOX 101161, CAPÉ CORAL, FL 33910 TAXES: 40.55 WITH INTER-

EST AND COST TO BE ADDED.

TOTAL ACRES: 0.457 ACS 0.457 AC OF LAND BEING SIT IN LOT 34 OR IRR SEC 67 T14S R9W PER SUVEY DATED 3-31-2000 ATTACHED TO DEED AT COB 909 ENTRY #264559 (#259171 892-667 ACT OF IMMOBILIZATION) (#264559 909-466) (#267080 918-286) (#289940 997-224 SHERR SALE FROM IRVIN & DAPHNE PETE) (#290517 998-626 Q/C FROM TCIF LLC) (#297278 Q/C FROM TCIF REO CIT LLC (#298155 WD FROM BRYCE PETERS FINANCIAL CORP TO REONATIONWIDE LLC) (#298499 Q/C FROM REONA-TIONWIDE LLC TO SAID LEB-BAR) (#303984 ADJUDICATED FROM BRYCE PETERS FINAN-CIAL CORP) (#306547)REDEMPTION FROM CPPJ TO BRYCE PETERS) Cert#7103 4266 4990 0578 1842

Tax Notice#: 300080600; MENDEZ, FRANCISICO & MARIA, P O BOX 1433, CAMERON, LA 70631

TAXES: 65.23 WITH INTER-EST AND COST TO BE ADDED. LOT 9 OF CEDAR LANE SUB, A SUB IN IRR SEC 43 T14S R9W W/IMPS (#163756 435-5) (#203300 639-445) (#209026 666-687) (#287259 988-499 V/L FROM MARGIE N KEL-LEY) Cert#7103 4266 4990 0578 1859

Tax Notice#: 300107731; ROAD HOME CORPORA-TION, 1201 NORTH THIRD ST, SUITE 7-290, BATON ROUGE, LA 70802 TAXES: 280.28 WITH INTER-

EST AND COST TO BE ADDED. LOTS 8 & 9 BLK 1 T ROGERS SUB #2 OF SEC 12 T15S R9W W/IMPS. (#166792) (#170267)

LOT 36 & 35 BLK 1 HIGH-LAND SUB IN SEC 30 & 31 T15S R9W (#221072 720-779) (#243666 827-587 FROM MARY MILLER & JOS D MILLER) Cert#7103 4266 4990 0578 2054 Tax Notice#: 300109600;

ROUGEAU, MARCUS T & MARY, P O BOX 571, CAMERON, LA 70631

TAXES: 141.03 WITH INTER-EST AND COST TO BE ADDED. LOT 34 BLK B RIDGECREST SUB BEING LOC ALONG N R/W LINE OF PUB RD N OF GAR-BER SUB #2 IN IRR SECS 27-30 T15S R9W (#178187 507-159). (#235794 791-280) (#236398 795-279) Cert#7103 4266 4990 0583 6900

Tax Notice#: 300117200; SIMON, DONNY ET AL, P O BOX 860, CAMERON, LA 70631 TAXES: 94.48 WITH INTER-

EST AND COST TO BE ADDED. LOT 7 BLK 3 THEODORE ROGERS SUB #2 SEC 12 T15S (#127003)R9W. 283-158)(#252016 863-648 SUCCESSION OF JUNIARA MARIE SIMON TO LINCOLN J GRIFFIN JR 1/5; ELLEN G SCHOOLS 1/5, ELIZA-BETH A MUDD 1/5, LÉA ANN BREAUX 1/5 & DONNY J SIMON 1/5) Cert#7103 4266 4990 0578 2122

Tax Notice#: 300122801; TAY-LOR, MELISSA, 0300122801.00 C/O ROAD HOME CORP, 1201 NORTH THIRD ST, STE 7-290, BATON ROUGE, LA 70802

TAXES: 137.50 WITH INTER-EST AND COST TO BE ADDED. LOT 58 BLK E RIDGECREST SUB IN SEC 27-30 T15S R9W $(\#168888) \ (\#199151) \ (\#192001)$ (V/L #240421 814-738) (COMM PROP SETT #255478 878-299) Cert#7103 4266 4990 0578 2177 Notice#: 301001400;

Tax AUCOIN, MYRTLE BOUL-LION, 611 G DEERPARK TRAIL, LAFAYETTE, LA 70508 TAXES: 71.81 WITH INTER-

EST AND COST TO BE ADDED.

BEG AT THE SE COR OF LOT "L" OF RUTHERFORD BEACH SUB, THENCE N ALONG THE E LINE OF BLK "S" A DIST OF 110 FT, THENCE W 50 FT, THENCE S PARALELL WITH THE E LINE OF BLK "S" 110 FT, THENCE E ALONG THE S LINE OF BLK "L" A DIST OF 50 FT TO PT OF BEG. #138078 322-614. (DONATION #241159 816-888) Cert#7103 4266 4990 $0578\ 2221$

Tax Notice#: 301018200; COMEAUX, VERNIE M % GREG COMEAUX, P O BOX 21, CREOLE, LA 70632

TAXES: 124.26 WITH INTER-EST AND COST TO BE ADDED. * TOTAL ACRES: 65.20 ACS BEG AT SW COR OF NW/4SW/4 SEC 18 T14S R7W. E 1320 FT TO SE COR OF NW/4SW/4 SEC 18, N 2640 FT TO NE COR OF SW/4NW/4 SEC 18, W 654 FT ALONG N LINE OF SW/4NW/4 SEC 18, S 1616.1 FT, W 666 FT TO W LINE OF NW/4SW/4 SEC 18, S FOLL W LINE OF NW/4SW/4 SEC 18, TO BEG 15/32 INT IN FOLL: BEG AT NE COR OF SE/4NE/4 SEC 24 T14S R8W, S 594 FT, W 1320 FT, N 734.3 FT, S 83 DEG 30 MIN E 1328.7 FT TO BEG. (PARTN #54368 69-463) (JUDG OF JOHN PROSPER BROUSSARD 271-205) (LESS .22898 AC TO GREG COMEAUX #225947 744-865 & ASS'D TO HIM) (#251237 860-27 SUCCESSION OF EUPHEMIE **BROUSSARD - ALL TO VERNIE** COMEAUX) (#300125 CASH SALE TO GREGORY ALLEN COMEAUX & RONALD PAUL COMEAUX & INCL IN THIS ASSM'T) Cert#7103 4266 4990

 $0578\ 2283$ Tax Notice#: 301029250; ERICKSON, JEFF LEE & EST AND COST TO BE ADDED. NEIL & JENNIFER JANE * TOTAL ACRES: 2.985 ACS. LACOMBE GRANGER) {1982 14 80 PREL SER# B5AAH0321 COM AT NE COR OF SEC 31 T15S R10W, SD COR BEING LOC @ 10269 GULF HWY (FROM WILLIAM & TONI SUL-LIVAN) Cert#7103 4266 4990 INTERSECTION OF N BD LINE OF SEC 31 W/ W'RN BANK OF CAL RIVER, THEN S 500 FT 0578 2931 ALONG W'RN BANK OF CAL Notice#: MANUEL, CURTIS J JR, 569 RIVER, THEN W TO A PT ON JEFFERSÓN DRIVE, LAKE CHARLES, LA 70605 TAXES: 20.67 WITH INTER-E'RN SIDE OF LAKE CHARLES SHIP CHANNEL R/W LOC 450 FT FROM INTERSECTION OF EST AND COST TO BE ADDED. E'RN SIDE OF LAKE CHAS. SHIP CHANNEL R/W WITH * TOTAL ACRES: 5.99 ACS N'RN BD LINE OF SEC 31, COM 638.8 FT N & 30 FT E OF SW COR OF SEC 24 T12S R8W, SD PT OF COM, BEING ON E R/W LINE OF A PUB RD; E 1375.9 FT PRL TO S LINE OF THEN N'LY ALONG E SIDE OF LAKE CHARLES SHIP CHAN-NEL R/W TO INTERSECT- ION

EST AND COST TO BE ADDED.

9 BONSALL SUB OF SW/4NE/4

& SE/4NW/4 SEC 31 T14S R9W.

(WARR DEED OF 2/3 INTEREST

#257119 885-561) (#260119 895-

41 J JONES ET AL TO L

LAHASKY & INCL IN THIS ASSM'T) (#283331 975-667 DONATION FROM LEE OLA CHAUVIN TO ROBIN M SON-

NIER & INCL IN THIS ASSM'T)

(#286734 987-161; #286735 987-

162 AFFID OF HRSHP FOR

PIERRE A CONNER) Cert#7103

Tax Notice#: 400015850; CLARK, MARK ALAN, 105 PARADISE VALLEY, WEST

TAXES: 654.68 WITH INTER-

(#228745 756-886)

EST AND COST TO BE ADDED. S 60 FT OF LOT 19 OF PELI-CAN POINT SUB, PART 3, A SUB IN SEC 21 T12S R9W,

(CORR #228744 756-883) (FROM

JAMES T TRIMBLE #244432

831-505) (FROM M MCCOMBS #292952 1003-1051) Cert#7103

OUEN, BRAD & TARA, 149 LONGACRE DR, LAKE

CHARLES, LA 70607 TAXES: 155.06 WITH INTER-

EST AND COST TO BE ADDED.

SUB OF A 13.07 AC TRACT OF

LAND IN THE SW/4SE/4 SEC 1 T12S R9W (FROM DONALD R

GRANGER & GAIL A MCCAL-

LISTER #257147 885-642) [1984

14 X 70 M/H @ GRAND LAKE

TRL PARK AS PER PERMIT

#1229 DATED 10-20-93 - WHITE METAL WITH BROWN TRIM]

Cert#7103 4266 4990 0578 2818

Tax Notice#: 400034120; FOURNERAT, MICHAEL G &

SANDRA B, 114 KATHY LANE,

TAXES: 118.86 WITH INTER-EST AND COST TO BE ADDED.

* TOTAL ACRES: 0.459 ACS.

COM AT THE NW COR OF LOT

25 OF STORM HAVEN SUB, A

SUB AS PER PLAT BK 5 PG 40; N 00 DEG 16 MIN 11 SEC W, 100 FT; N 89 DEG 45 MIN E, 200 FT;

S 00 DEG 16 MIN 11 SEC E, 100

FT TO THE NE COR OF LOT 25

OF SD SUB; S 89 DEG 45 MIN

W, ALONG THE N LINE OF SD

LOT 25, 200 FT, TO THE PT OF

COM [0.458 ACS - CL III] (#288458 992-565: PLAT OF

PROPERTY FOR MICHAEL G &

SANDRA B FOURNERAT)

LAKE CHARLES, LA 70607

LOT 14 GRANGER SUB, A

Tax Notice#: 400024300; DER-

 $4266\ 4990\ 0578\ 2597$

COLUMBIA, TX 77488

4266 4990 0578 2757

LONGACRE

W/IMPS

LOT 5 (LESS S 12 1/2 FT) 8 &

OF SAME WITH ST HWY 104, THEN N'LY ALONG E SIDE OF SEC 24; N'LY 210.5 FT PRL TO ST HWY 104 TO INTERSECT-IRRIGATION CANAL; W 1165.9 ION OF SAME WITH THE N'RN FT, S 134.3 FT, W 210 FT TO E BD LINE OF SEC 31, THEN E'LY ALONG N'RN BD LINE OF R/W LINE OF PUB RD; S 76 FT ALONG THE E R/W LINE OF SEC 31 TO PT OF BEG, LESS THE FOLL DES TRACT: THAT PUB RD TO PT OF BEG. (#149306 370-65) (LESS .641 ACS CERT PARCEL SOLD #50166 TO MID STATE TRUST II DATED 5-8-46. (#94226) (#303947 LESS 1/2 OF 1% #226522 747-161) (.641 ACS FROM MID STATE #227496 750-T/SALE TO RAINBOW RIGHT-898) (Q/CLAIM #227497 751-1) (#233018 777-621) (#292746 1003-454: 100% TAX SALE FROM CURTIS J MANUEL JR & EOUS & ASS'D TO THEM) Cert#7103 4266 4990 0578 2542 Tax Notice#: 301080150; SON-NIER, ROBIN M, 15226 ST EDITH MANUEL) (REDEMP-MARY, ERATH, LA 70533 TAXES: 105.77 WITH INTER-TION #304809) (Q/CLAIM FROM EDITH #304688) Cert#7103 4266

4990 0578 3020 Notice#: 400063900; Tax MECHE, KENNETH W & ALLYSON D, 141 SANDPIPER LANE, LAKE CHARLES, LA 70607

400060880:

TAXES: 764.93 WITH INTER-EST AND COST TO BE ADDED. COM AT THE SE COR OF LOT 18 OF PELICAN POINT SUB, PART 2, A SUB IN SEC 21 T12S R9W; N 60.0 FT FOR A PT OF BEG; N 30.0 FT, E 25.0 FT, N 38.6 FT, W 167.5 FT, S 68.6 FT, E 142.5 FT TO THE PT OF BEG (#233141 778-198) (CORREC-TION FROM ERVIN RICHARD #250992 859-308) (CORREC-TION FROM GENE D REESE #250993 859-309) N 30 FT OF S 60 FT LOT 18 PELICAN POINT SUB PART 2, A SUB IN SEC 21 T12S R9W, PER PLAT #200003 622-521; CORR #219447 712-452 (FROM JERRY & PERLA GOOS #246821 841-195) (#276158 950-243: CORRECTION FROM JERRY & PERLA GOOS) Cert#7103 4266 4990 0578 3044

Tax Notice#: 400067050; MORTGAGE ELECTRONIC REGISTRATION SYSTEMS INC, P O BOX 2026, FLINT, MI 48501-2026

TAXES: 2,765.12 WITH INTEREST AND COST TO BE ADDED.

LOT 13 OF PELICAN POINT SUB, PART 2 SEC 21 T12S R9W & 1/14 INT IN LOT 12-A PELI-CAN POINT, PART 1 (#201086 627-553). (#210732 675-341). (#214278 695-330) (#214737 697-246) (#236710 797-6) S 60 FT LOT 14 PELICAN POINT SUB PART 2 SEC 21 T12S R9W (#201553 630-53). (P WHITAKER TO L T WITHROW #227067 749-124) (T/SALE #231039 768-366) (COMM PROP SETT #231148 768-817) (REDEMPT #231279 770-97). (FROM LEONARD THOMAS WITHROW #261158 (JUDICIAL SALE 898-618) FROM H FELLOWS #301783) Cert#7103 4266 4990 0578 3051

Tax Notice#: 400068120; NASH, RAMONA LYNN HEBERT, 126 BEAU CHEMIN RD, LAKE CHARLES, LA 70607

TAXES: 10.35 WITH INTER-EST AND COST TO BE ADDED. * TOTAL ACRES: 2.976 ACS.

COM AT THE SE COR OF LOT 6 OF MOISE LEBLEU SUB OF FRL SEC 2 AND LOTS 1 & 2 OF FRL SEC 11 T12S R9W; FROM SD PT OF COM, N'LY ALONG E LINE OF LOT 6 198.3 FT, W'LY

Tax Notice#: 400092600; THOMAS, STEPHEN D & CAMILLE, 5549 MT VIEW DR, OMAHA, AR 72662 TAXES: 6.87 WITH INTER-

EST AND COST TO BE ADDED. TOTAL ACRES: 2.418 ACS.

FROM NW COR SEC 30 T12S R8W PROCEED IN AN E'LY DIR ALONG THE N BDY LINE OF SD SEC 30, 1129 FT, M/L TO PT OF BEG; FROM SD PT OF BEG PROC IN A S'LY DIR IN A LINE PRL TO THE E BDY LINE OF NW/4NW/4 SEC 30 1342 FT, M/L TO THE S LINE OF NW/4NW/4 SEC 30; W'LY DIR ALONG S LINE OF NW/4NW/4 SEC 30 78.5 FT, M/L; IN A N'LY DIR PRL TO THE E LINE OF NW/4NW/4 SEC 30 1342 FT, M/L TO N LINE OF SD SEC 30, IN AN E'LY DIR ALONG THE N LINE OF SD SEC 30 78.5 FT, M/L TO PT OF BEG [2.418 ACS - 1.209 ACS CLASS III; 1.209 ACS FM] (FROM BETTY & LAWRENCE FAULK #256137 880-841) Cert#7103 4266 4990 0578 3310 Tax Notice#: 401001700;

ARMSTRONG, WILLIAM HAMILTON, IV, BALM HEIGHTS SANBAN-KAN #107, 1-30-3 KAMINOMIYA, TSURU-MI-KU, YOKOHAMA, JA 00230-0075

TAXES: 2.07 WITH INTER-EST AND COST TO BE ADDED.

* TOTAL ACRES: 2.486 ACS. UND 1/2 INT IN THE FOLL: COM AT A PT 397.56 FT E OF NW COR OF E 25 ACS OF LOT 14 SEC 14 T12S R9W, THEN E 238 FT ALONG N LINE SEC 14, THEN S 910 FT M/L TO CEN-TER OF PUB RD ALONG S SIDE OF SEC 14, THEN W 238 FT, THEN N 910 FT, M/L, TO THÉ PT OF COM, CONT 4.972 ACS [2.486 AC INT] (#125630 278-137). (SUCC CHRISTINE M H ARMSTRONG #228444 755-387) (SALE TO W DEVALL #294399; TO J NORMAN #294400) Cert#7103 4266 4990 0578 3402

Tax Notice#: 401008100; BRANTLEY, LAWRENCE H, 317 N ALBANY ST, ITHACA, NY 14850

TAXES: 19.48 WITH INTER-EST AND COST TO BE ADDED. * TOTAL ACRES: .875 ACS 35% INTEREST IN PROP PER T/SALE #299418: UND 1/4 INT IN UND 10 AC INT IN E/2W/2NW/4 SEC 12 T12S R9W (#103342 201-588) (#299418 LESS 65% PER T/SALE TO KISATCHIE TITLE MGT INC & ASS'D TO THEM) Cert#7103

4266 4990 0578 3471 Tax Notice#: 401010100; BROUSSARD, ODELON W % EDGAR T BROUSSARD, 1102 N STATE ST, JENNINGS, LA 70546

TAXES: 308.38 WITH INTER-EST AND COST TO BE ADDED.

LOT 17 BLK 5 HEBERT SUM-MER PLACE OF PART OF LOTS 25 & 26 T12S R9W. (#192576 581-275 WILLIAM E BROUSSARD & ELAINE UND 1/2 INT TO EDGAR L BROUSSARD AND MARJORIE & INC IN THIS ASS'T) (#232421 775-219 COMM PROP SETT FOR EDGAR T BROUSSARD & SANDRA P -EDGAR GETS THIS PROP & INC IN THIS ASS'T). Cert#7103 4266 4990 0578 3495

Tax Notice#: 401010600; BURLESON, GERTRUDE, 18072 HWY 111, EVANS, LA 70639

TAXES: 32.75 WITH INTER-EST AND COST TO BE ADDED.

* TOTAL ACRES: 1.485 ACS. UND 3/8 INT IN THE FOLL: UND 1/10 INT IN E/2W/2NW/4 SEC 12 T12S R9W (#100365 193-363) (LESS 1% @T/SALE #303950 TO KISATCHIE) Cert#7103 4266 4990 0578 3501

Notico# 401012100

ET AL, 5750 W CREOLE HWY, CAMERON, LA 70631

TAXES: 184.12 WITH INTER-EST AND COST TO BE ADDED. * TOTAL ACRES: 1.999 ACS. ***NOTE: THIS PROPERTY IS SUBJECT TO USUFRUCT OF 1/4 INTEREST TO ELIZABETH RICHARD*** COMM AT A PT WHICH IS 328.33 FT EAST OF THE SW CORNER OF THE SW/4SE/4 SEC 28 T14S R8W; THEN N 01DEG 49MIN 35SEC E 417.4 FT: THEN S 88DEG 49MIN 04SEC E 208.7 FT; THEN S 01DEG 49MIN 35SEC W 417.4 FT; THEN N 88DEG 49MIN 04SEC W 208.7 FT TO THE PT OF COMM CONTG 1.999 ACS M/L (#301499 DONATION FROM ELMA R HEBERT ET AL) Cert#7103 4266 4990 0578 1712

Tax Notice#: 30004990; DUPONT, JANICE MARIE PUGH & MITCHELL PAULA JEAN PUGH, 225 SMITH RD, GRAND LAKE, LA 70607

TAXES: 44.07 WITH INTER-EST AND COST TO BE ADDED. **TOTAL ACRES: .51 AC BEG AT A PT ON N R/W LINE OF ST HWY IN IRR SEC 30 T15S R9W. WHICH SD PT OF BEG IS LOC AS FOLL: BEG AT NW COR OF SD IRR SEC 30 T15S R9W, THEN S ALONG W LINE OF SD IRR SEC 30 1009.8 FT TO SD N R/W LINE OF ST HWY, THEN N 86DEG 44' E 357.7 FT TO SD PT OF BEG; THEN FROM SD PT OF BEG N 86DEG 44' E ALONG SD N R/W LINE OF ST HWY 105.4 FT: THEN N 3DEG 44' W 214.5 FT TO S LINE OF LOT 33 BLK 1 HIGH- LAND SUB; THEN S 87DEG 34' W ALONG Ś LINE OF LOTS 33, 32 & 31 BLK 1 SD HIGHLAND SUB 102.8 FT; THEN S 3DEG 16' E 217.1 FT TO PT OF BEG W/IMPS (#224675 738-351) (#258069 888-788 BAILEY) LARRY FROM (#260787 897-554 DONATION OF RIGHT OF HABITATION) (#277992 957-103 RELEASE OF RIGHT OF HABITATION) (#279615 962-57 BKRPTCY SALE FROM IRVIN & STEPH-NEY MALLET)_ (#284378 979-449 HIBERNIA BANK TO JAN-ICE DUPONT ET AL) OWNER-SHIP: JANICE MARIE PUGH DUPONT 1/2 PAULA JEAN MITCHELL PUGH Cert#7103 4266 4990 0578 1729

Tax Notice#: 300041800; **DYSON, ADLEY L**, BOX 273, CAMERON, LA 70631

TAXES: 35.25 WITH INTER-EST AND COST TO BE ADDED. LOT 18 RATCLIFF SUB #1 IN

W/2 LOT 3 OF JOHN PESHOFF SUB IN FRL SECS 12 & 13 T15S R9W (#217953) (#240780 816-291

(#304833 CASH SALE FROM ALTUS J. GASPARD) Cert#7103 4266 4990 0578 2009

 Tax
 Notice#:
 300107732;

 DAD
 HOME
 CORPORA ROAD TION ET AL, 1201 NORTH THIRD ST, SUITE 7-290, THIRD ST, SUITE 7-290, BATON ROUGE, LA 70802

TAXES: 77.56 WITH INTER-EST AND COST TO BE ADDED. LOT 1 OF KELLEY SUB #1 OF LOT 4 OF PARTN OF DANIEL W & GEOGIANA KEL-LEY IN IRR SEC 43 T14S R9W W/IMPS (#116803 245-336) (#305298 C/S FROM JOSEPH L THERIOT) OWNERSHIP: ROAD HOME CORPORATION - 1/2 INT EDNA MAE THERIOT - 1/2 INT Cert#7103 4266 4990 0578 2016

Tax Notice#: 300107733; ROAD HOME CORPORA-TION, 1201 NORTH THIRD ST, SUITE 7-290, BATON ROUGE, LA 70802

TAXES: 123.41 WITH INTER-EST AND COST TO BE ADDED. LOTS 7 & 8 BLK 1 THOS

BONSALL SUB OF W/2 OF THOS BONSALL PROP LYING S OF CAM- CREOLE HWY IN FRL OR IRR SEC 13 T15S R9W (#154396 392-93) (#201906 631-566) (306545 FROM DELORES DUHON) Cert#7103 4266 4990 $0578\ 2023$

Tax Notice#: 300107734; ROAD HOME CORPORA-TION, 1201 NORTH THIRD ST, SUITÉ 7-290, BATON ROUGE, LA 70802

TAXES: 141.03 WITH INTER-EST AND COST TO BE ADDED.

LOT 17 OF HIGHLAND SUB SEC 30 & 31 T15S R9W. (#202918 637-743) (#306544 CASH SALE FROM ROLAND J TROSCLAIR III) Cert#7103 4266 4990 0578 2030

300107736; Notice#: Tax ROAD HOME CORPORA-TION, 1201 NORTH THIRD ST, SUITE 7-290, BATON ROUGE, LA 70802

TAXES: 218.59 WITH INTER-EST AND COST TO BE ADDED.

LOT 16 GARBER SUB W/IMPS IN SECS 27-30 T15S R9W. LOTS 15-A & 16-A GAR-BER SUB #2 IN IRR SECS 27-30 T15S R9W. (#133064 304-703). (#275626 948-859 FROM J B & NORMA BLAKE) (#306963 CASH SALE FROM JAMES KEITH STOUTE) Cert#7103 $4266\ 4990\ 0578\ 2047$

Tax Notice#: 300108400; ROBERTSON, RAYMOND JR 300108400; & MONICA C/O ROAD HOME CORP, 1201 NORTH THIRD ST STE 7-290, BATON ROUGE, LA 70802

TAXES: 347.27 WITH INTER-SALE FROM LEROY & HATTIE EST AND COST TO BE ADDED.

ANNETTE, RT 2 BOX 58, JACK-SONVILLE, TX 75766

TAXES: 125.15 WITH INTER-EST AND COST TO BE ADDED.

BEG AT A PT 67.7 FT E OF SW COR OF LOT 24 OF CEDAR LANE SUB IN IRR SEC 43 T14S R9W, AS PER SURV 3/24/54 BK 1 PG 184 #67965, THEN FROM SD PT OF BEG RUN E 68 FT, N 213.3 FT, W 68 FT, S 213.3 FT TO PT OF BEG (#94826) (#235525 789-675 DONATION FROM ENOLA SALTZMAN HER 1/2 INT IN ABOVE PROPERTY TO NELTA PESHOFF, AUDREY DENARD, ERNEST SALTZ-MAN, NOLTON SALTZMAN, LITTLETON SALTZMAN & SYBIL WOLFE EACH A 1/6. ENOLA SALTZMAN RETAINED USUFRUCT & INCL IN THIS ASSM'T) (#240506 815-200 SUCC OF NOLAN J SALTZ-MAN) (#283918 977-728 FROM NELTA PESHOFF ET AL) Cert#7103 4266 4990 0578 2375 Tax Notice#: 301065050; PARKER, JOHN W & JANICE, 10 RUE DE VERGER, NEW IBERIA, LA 70560

TAXÉS: 88.18 WITH INTER-EST AND COST TO BE ADDED. * TOTAL ACRES: 1.00 ACS. BEG AT THE SW CORNER OF LOT 17 OR FRL SEC 19 T15S R9W, THEN RUNN E'LY FOLL THE GULF OF MEXICO A DIS-TANCE OF 1-1/2 ACRES, THEN N'LY ON A PRL LINE TO SAID WEST LINE OF SD LOT 17 OR FRL SEC 19 T15S R9W, TO THE CENTERLINE OF THE OLD ABANDONED PUBLIC RD, THEN RUN NW'LY ALONG THE CENTERLINE OF SD OLD ABANDONED PUB HWY TO THE WEST LINE OF SD LOT 17 OR FRL SEC 19 T15S R9W, THEN RUN SOUTH ALONG THE WEST LINE OF SD LOT 17 OR IRR SEC 19 T15S R9W TO THE PT OF BEG CONTG 20 ACRES MORE OR LESS, WHICH SD PT OF BEG IS AT THE CENTERLINE OF OLD ABANDONED STATE HWY, THEN SOUTH FROM SD PT OF BEG 171.2 FT, WEST 208.7 FT, NORTH TO CENTERLINE OF SD OLD ABANDONED ST HWY & THEN SE'LY FOLL THE SD CENTERLINE OF OLD ABAN-DONED HWY TO THE PT OF BEG & CONTG 1 AC MORE OR LESS COMM BUILDING FOR-MERLY KNOWN AS VFW HALL (#252697 866-408 SALE FROM VFW) (#276661 952-353 FROM FRANCIS ROMAN THERIOT) Cert#7103 4266 4990 0578 2511

Tax Notice#: 301071900; RICHMOND, CARROLLA, 293 LAWRENCE RD, ORANGE, TX 77630

TAXES: 10.60 WITH INTER-

(#288714 993-302: FROM PAUL EMILE & EDNA EARLE HALE TOERNER) Cert#7103 4266 4990 0578 2894

Notice#: 400036700; Tax GOTHREAUX, MYRLE LYNN; 1020 W MCNÉESE - APT 10B, LAKE CHARLES, LA 70605

TAXES: 65.46 WITH INTER-EST AND COST TO BE ADDED. TOTAL ACRES: 2.531 ACS UND 2.916 AC INT IN THE FOLL DES PROP: E/2NE/4NE/4 SEC 1 T12S R9W & E/2SE/4NE/4 SEC 1 T12S R9W (LESS 4.99 ACS TO J P MADISON #122922 268-307) (LESS 1.00 ACS R F SCHULTZ #138331 323-723) (LESS 2.50 ACS TO A J ROCHE #138519 324-514) (LESS 2.00 ACS TO C J DOUCET #145018 350-768 #159014 411-501) (LESS 1.00 ACS TO M C DAIGLE #156920 402-588 #180222 518- $533 \ \#180927 \ 521-633 \ \#222071$ #222074) (LESS 5.00 ACS TO J P MADISON #157009 403-1) (LESS 1.00 ACS TO J P MADISON #168328 459-42) (LESS 5.00 ACS TO R LEDOUX #212498 686-136 #215317 6 699-813) (LESS 1.00 ACS TO T GOTHREAUX #206138 653-175) (LESS 1.00 ACS TO T GOTHREAUX #224807 739-2) (LESS 1.00 ACS TO J M BOUDREAUX #225503 742-524) (DON #202386 635-155) (DON #225094 740-772) (PLUS .08 ACS DON #225135 741- 14) (LESS 1.00 AC TO P SELLERS #232614 776-183) (LESS .5893 ACS TO CAMERON PARISH POLICE JURY #236741 797-114) (#280420 964-345; CORREC-TION OF DONATION #225094 & #225135) Cert#7103 4266 4990 $0578\ 2924$

Tax Notice#: 400037500; GRANGER, CHRISTOPHER N **& TONI L**, 10269 GULF HWY, LAKE CHARLES, LA 70607

TAXES: 1,217.51 WITH INTEREST AND COST TO BE ADDED.

* TOTAL ACRES: 1.00 ACS. COM AT A PT 402.0 FT E OF THE NW COR OF TRACT 2 PER PLAT ATTACHED TO ACT OF DONATION FROM MARY SUSAN GRANGER TO JOSEPH NEIL GRANGER, ET AL IN THE S/2NW/4NW/4 SEC 17 T12S R8W (#214746); S 89 DEG 14 MIN 14 SEC E ALONG THE N LINE OF SD TRACT 2, 263.78 FT; S 00 DEG 42 MIN 00 SEC W, PRL TO THE W LINE OF SD SEC 17, 165.08 FT; N 89 DEG 15 MIN 52 SEC W, ALONG THE S LINE OF SD TRACT 2, 263.78 FT; N 00 DEG 42 MIN 00 SEC E, 165.20 FT TO THE PT OF COM, CONT 1.0 ACS, M/L, W/IMPS AND A 40 FT ACCESS EASEMENT, CONT 0.369 ACS (#289970 997-311: DONATION FROM JOSEPH 4990 0578 3167

219.67 FT; N'LY 198.3 FT TO A PT ON THE S R/W LINE OF BONNIE LANE; W'LY ALONG S R/W LINE OF BONNIE LANE 162.065 FT; S'LY 198.3 FT; W'LY 109.830 FT; S'LY 198.3 FT TO THE S LINE OF LOT 6; E'LY 491.565 FT ALONG S LINE OF LOT 6 TO BEG (LESS 1.00 ACS TO PATRICIA W BARNES, #258929 W/IMPS 891-841) W/IMPS #258929 891-841) (DATION EN PAIEMENT FROM PATRICIA W BARNES FOR 1.00 ACS #265608 912-690) (LESS 1.00 ACS TO RICKY L & MARY MARGARET L BEARD W/IMPS #276842 953-188) [1.976 ACS CLASS III] (COMMUNITY PROPERTY SETTLEMENT WITH RICHARD HEBERT #252896 867-34) COM AT THE SE COR OF LOT 6 OF THE MOISE LEBLEU SUB OF FRL SEC 2 AND LOTS 1 & 2 OF FRL SEC 11 T12S R9W, PER PLAT BK H PG 462; THEN FROM SD PT OF COM, N ALONG E LINE OF LOT 6, 198.3 FT; W 219.67 FT; S 198.3 FT; E 219.67 FT TO THE PT OF COM [1.00 ACS - CL III] (#276842 953-188: FROM RAMONA LYNN BERGERON NASH) (#279518 961-759: ASSUMPTION DEED FROM MARY L BEARD TO RICKY L BEARD) (#282628 972-813: DATION EN PAIEMENT FROM RICKY L BEARD) Cert#7103 4266 4990 0578 3068

400079568; Notice#: Tax ROAD HOME CORPORA-TION, 1201 NORTH THIRD ST, SUITE 7-290, BATON ROUGE LA 70802

TAXES: 6.87 WITH INTER-EST AND COST TO BE ADDED. TOTAL ACRES: .52 AC COM AT A PT ON S LINE LOT 13 OR IRR SEC 39 T12S R9W, WHICH SD PT IS 282 FT E OF SW COR OF W 80 ACS OF E 100 ACS OF LOT 13 OR IRR SEC 39, THEN N PRL WITH W LINE OF SD W 80 ACS OF E 100 ACS OF LOT 13 OR IRR SEC 39 162.2 FT, THEN E PRL WITH SD S LINE OF LOT 13 OR IRR SEC 39 141 FT, THEN S PRL WITH SD W LINE OF W 80 ACS OF E 100 ACS OF LOT 13 OR IRR SEC 39 162.2 FT TO SD S LINE OF LOT 13 OR IRR SEC 39, THEN W ALONG S LINE OF LOT 13 OR IRR SEC 141 FT TO PT OF COM (#183273 534-179) (#186121 549- $177) \ (\#212279 \ 684\text{-}262) \ (\#212280$ 684-264) (#212281 684-266) (#218903 710-431) (FROM JOHN S & MARY HOOD AND JOSEPH D & ISABEL PAINTER #255682 879-114) (EXCHANGE WITH LEONARD E PAULEY JR & MARY ELLEN #257656 887-533) (#307028 C/S FROM LEONARD E PAULEY III) Cert#7103 4266

CAMPBELL, DOROTHY, 1408 MOCKINGBIRD, SULPHUR SPRINGS, TX 75482

TAXES: 32.75 WITH INTER-EST AND COST TO BE ADDED.

* TOTAL ACRES: 1.485 ACS. UND 3/8 INT IN THE FOLL: UND 1/10 INT IN E/2W/2NW/4 SEC 12 T12S R9W (#100365 193-363) (LESS 1% @ T/SALE #303951 TO KISATCHIE TITLE MGT INC) Cert#7103 4266 4990 0578 3525

Tax Notice#: 401018500: COULTER, LEE ANN, 1407 DUPONT DR, ORANGE, TX 77630

TAXES: 15.52 WITH INTER-EST AND COST TO BE ADDED.

TOTAL ACRES: 1.00 ACS. UND 1/2 INT IN THE FOLL DES PROP: LOTS 2 & 3 OF ISAAC HEBERT SUB OF S/2NE/4 & E $34.5\,\mathrm{ACS}\;\mathrm{OFF}\;\mathrm{SE}/4\mathrm{NW}/4\;\mathrm{SEC}\;30$ T12S R7W (SUCC FRED RICHARDSON #232244 774-185). (#275689 949-27 LESS 99% T/SALE TO A B MCCAIN & ASS'D TO HIM) (#276844 953-192 REDEMPTION CERTIFI-CATE FROM A B MCCAIN) (#280040 963-301: DONATION FROM ALICE RICHARDSON COULTER) Cert#7103 4266 4990 0578 3563

Tax Notice#: 401038900; HELMS, THOMAS BARMAN % HELMSWORKS, 5201 401038900. HELMS RD, BELL CITY, LA 70630

TAXES: 6.87 WITH INTER-EST AND COST TO BE ADDED. TOTAL ACRES: 2.00 ACS.

COM AT SW COR OF NW/4 SEC 6 T12S R7W; N 00 DEG 14 MIN 00 SEC E, 285.00 FT; S 89 DEG 20 MIN 00 SEC E, 306.00 FT; S 00 DEG 14 MIN 00 SEC W, 285.00 FT; N 89 DEG 20 MIN 00 SEC W, 306.00 FT TO THE PT OF COM [2.00 ACS] (DONATION WALTER JEROLD FROM HELMS #251344860-898) Cert#7103 4266 4990 0578 3679

Tax Notice#: 401038901; HELMS, THOMAS BARMAN, 5201 HELMS RD, BELL CITY, LA 70630

TAXES: 20.67 WITH INTER-EST AND COST TO BE ADDED.

TOTAL ACRES: 5.595 ACS. ALL THAT CERT TRACT OR PARCEL OF LAND CONT 5.595 ACS, M/L, AND BEING SIT IN THE W/2NW/4 FRL SEC 6, BEING A PORT OF GOVT LOT 5, AND THE SE/4NW/4 SEC 6 T12S R7W, AND BEING MORE PART DES AS FOLL: COM AT A FOUND 5/8" IRON ROD MONU-MENTING THE NW COR OF LOT 4 AND THE NW COR OF THE NW/4 FRL SEC 6 T12S R7W; S 00 DEG 03 MIN 06 SEC

Cont. on Page 9.



W (SIMPSON SURV S 00 DEG 40 MIN W), ALONG THE W LINE OF SD NW/4, 2368.28 FT; THEN LEAVING SD W LINE NW/4, S 89 DEG 59 MIN 25 SEC E, PASSING A FOUND 1/2" IRON ROD AS AN OFFSET CORNER, 27.95 FT, AND CON-TINUING FOR A TOTAL DIST OF 303.77 FT TO A SET 5/8" IRON ROD WITH CAP STAMPED "RPLS #4750" AND THE PT OF BEG OF HEREIN DES TRACT; S 89 DEG 59 MIN 25 SEC E. 757.15 FT TO A SET 5/8" IRON ROD WITH CAP STAMPED "RPLS #4750" THE E LINE OF THE W/2NW/4; S 00 DEG 11 MIN 56 SEC W, ALONG SD E LINE OF W/2NW/4, 322.09 FT TO A SET 5/8" IRON ROD WITH CAP STAMPED "RPLS #4750" ON THE S LINE OF SD W/2SW/4; N 89 DEG 59 MIN 25 SEC W, ALONG SD S LINE OF W/2NW/4, 756.33 FT TO A SET 5/8" IRON ROD WITH CAP STAMPED "RPLS #4750"; THEN LEAVING SD S LINE OF W/2NE/4, N 00 DEG 03 MIN 06 SEC E, PASSING A FOUND 1/2" IRON ROD, 40.08 FT, AND CONT FOR A TOTAL DIST OF 322.09 FT TO THE PT OF BEG, CONT 243,738 SQ FT OR 5.595 ACS, M/L, W/IMPS (#289729 996-905: DONATION FROM WALTER JEROLD HELMS) Cert#7103 4266 4990 0578 3686 Tax Notice#: 401063400; PAR-

DUE FLORENCE GERTRUDE BURLESON, 18072 HWY 111, EVANS, LA 70639

TAXES: 22.41 WITH INTER-EST AND COST TO BE ADDED. * TOTAL ACRES: .99 AC. UND 2/8 INT IN THE FOLL: UND 1/10 INT IN E/2W/2NW/4 SEC 12 T12S R9W (#100365 193-363) (LESS 1% @ T/SALE #303953 TO KISATCHIE TITLE MGT INC) Cert#7103 4266 4990 $0578\ 3808$

Tax Notice#: 401067075; RACCA, TIMOTHY P & MICHELLE G, 8928 BOOGA ST, LAKE CHARLES, LA 70607 TAXES: 282.54 WITH INTER-

EST AND COST TO BE ADDED TOTAL ACRES: 0.328 ACS THAT CERT TRACT OF LAND IN SEC 18 T12S R8W DES AS: COM AT A PT ON THE W SIDE OF THE OLD GULF HWY FROM LAKE CHARLES TO SWEETLAKE, LA AND AT THE SE COR OF THE PROP CON-VEYED BY ADOLPH HEBERT JR TO LUMA A HEBERT (BK 109 PG 141 #72256); THEN W 117 FT; S 122 FT; E 117 FT; N 122 FT TO THE PT OF COM, BEING BD ON THE N BY PROP ACQ BY LUMA A HEBERT; W BY PROP OF MARY ANN TRA-HAN ACQ BY 310-365; S BY PROP ACQ BY BASCOM BENOIT 126-57; E BY THE W R/W OF THE OLD GULF HWY, W/IMPS [0.328 ACS - CL III] (320-590: FROM THEO & RITA THIBODEAUX) (#282371 971-567: FROM LEORA T GRANGER ET AL) Cert#7103 4266 4990 0578 3839

Tax Notice#: 401075900; SOLARI, FLOYD JAMES, P O BOX 1702, LAKE CHARLES, LA 70602

TAXES: 999.24 WITH INTER-EST AND COST TO BE ADDED. LOT 36 OF PELICAN POINT SUB, PART 4, A SUB IN SEC 21 T12S R9W (AS PER PLAT

THE W 30 FT OF THE ABOVE 2 DESCRIBED PROPERTIES TO THE E'RN LINE OF PROPERTY BELONGING TO CRAIG LEACH AT 253 RICHARD LANE (ALSO THE W'RN LINE OF PROPERTY BELONGING TO RODNEY J GUILBEAUX (ADJACENT TO E LINE OF CRAIG LEACH PROPERTY NOTE: SEE CASH DEED DATED OCT 2002) THIS BOUD-NARY LINE RUNS IN A STRAIGHT LINE 150 FT S FROM RICHARD LANE TO DONNA DRIVE (ALSO KNOWN AS CAMERON ROAD 522 AND THE PRESENT SHORELINE OF THE GULF OF MEXICO) THE ENTIRE PROPERTY DESCRIBED BELOW: BEG AT A PT ON S LINE OF LOT 5 WHICH IS 15 FT E OF SW COR OF LOT 5 OF BLK 2 OF J.B. CONSTANCE SUB #4 IN IRREG SEC 44 T15S R13W, THENCE FROM SAID PT OF BEG RUN-NING IN A W'LY DIR ON S LINE OF LOT 5 & LOT 4 DIST OF 50 FT, THENCE N A DIST OF 75 FT, THENCE IN AN E'LY DIR PARALLEL TO S LINE OF LOTS 4 & 5 A DIST OF 50 FT, THENCE S 75 FT TO PT OF BEG. TRACT #2: E 50 FT OF FOLL: BEG ON N LINE OF LOT 2 A DIST OF 15 FT E'LY FROM NW COR OF LOT 2 BLK 2 OF J.B. CONST-ANCE SUB #4 LOC IN W/2 SEC 8 T15S R12W, AND IN SECS 43 & 44 T15S R13W., THENCE IN AN E'LY DIR. FOLL: THE N LINE OF LOTS 2 3 & 4 A DIST. OF 225 FT. THENCE S 75 FT., THENCE IN A W'LY DIR. 24 FT, M/L TO THE NW COR. OF PROP. BEL TO SMITH, THENCE S. 75 FT., TO THE S LINE OF LOT 4 THE S LINE OF LOT 4, THENCE IN A W'LY DIR 26 FT. M/L TO TO THE SE COR OF LAND BELONGING TO S.J. PRINCE, THENCE N. ON THE E. LINE OF S.J. PRINCE, 75 FT THENCE IN A W'LY DIR. FOLL THE N. LINE OF LAND BEL TO PRINCE, BROUSSARD AND DESLATTE, THENCE N 75 FT. TO THE POINT OF BEG. (#179865 515) (#112748 230-195 & #123672 270-720) (FROM SUSIE BROUSSARD #276951 953-450)(FROM R GUILBEAUX #278041 957-179) Cert#7103 4266 4990 0578 4003

Tax Notice#: 500016201; JAX, MARY L, #5 WATSON LAKÉ RD, HUNTSVILLE, TX 77340

TAXES: 82.70 WITH INTER-EST AND COST TO BE ADDED.

LOTS 9, 10, 53 & 54 BLK 1 UNIT 6 HOLLY BEACH SUB IN SECS 10-12 T15S R11W 10-12(#286786 987-228 FROM WILMA BRIDE ET AL) (#303956 T/SALE TO RAINBOW RIGHTEOUS) REDEMPTION) (#306487 Cert#7103 4266 4990 0578 4065 Notice#: 500018000; KNIGHT, KARL FREDERICK

1360 SADDLEWOOD DR, LAKE CHARLES, LA 70615 TAXES: 41.33 WITH INTER-

EST AND COST TO BE ADDED. LOTS 14 & 37 BLK 3 UNIT 4 HOLLY BCH SUB OF SEC 10-12 T15S R11W (#165458 433- 354) (#222689 728-722) (Q/CLAIM #239010 809-22) (Q/CLAIM #238980 809-79) (#238981 809-81) Cert#7103 4266 4990 0578 4102

Tax Notice#: 500024600; RACHAL, EDGAR J & REBA G. 209 RED ROSE DR, SUL PHUR, LA 70663

TAXES: 165.32 WITH INTER-

EST AND COST TO BE ADDED. BUSINESS KNOWN AS DAQUIRI DAYS AND PROPER-TY DES AS: LOTS 17, 18, 19, 20, 43, 44, 45 & 46 BLK 4 UNIT 2 HÓLLÝ BEACH SUB OF SECS 10-12 T15S R11W W/IMPS $(\#261961 \ 900\text{-}760) \ Cert\#7103$

CHARLES AVE - APT 10K, NEW ORLEANS, LA 70130-5380

TAXES: 1.67 WITH INTER-EST AND COST TO BE ADDED. ACRES: .0025 ACS. 1% INTEREST IN ALL THE FOLL: UND 1/20 INT IN ALL THE FOLL: UND 1/2 INT IN W/2SW/4SE/4SW/4, SEC 29 T14S R14W UND 1/2 INT IN LOT 2 OR E/2NW/4SE/4NW/4 SEC 13 T15S R14W (#104186 204-4) (#303960 LESS 99% T/SALE TO RAINBOW RIGHTEOUS & ASS'D TO THEM) Cert#7103 4266 4990 0578 4386

 Tax
 Notice#:
 501026733;

 HESSON,
 CHRISTIAN
 CHESSON, CHRISTIAN DREW, 2409 JOHNS ALLEY, AKE CHARLES, LA 70605

TAXES: 168.64 WITH INTER-EST AND COST TO BE ADDED. LOTS 9 & 10 BLK 14 OCEAN-

VIEW SUB OF PORT OF SEC 34 & 35 T15S R13W (#198575 616- $307) \; (\#255610 \; 878\text{-}718) \; (\#297898$ WM BAGGETT TO EMILY BAGGETT) (#297899 C/D FROM EMILY GARRISON ET AL) Cert#7103 4266 4990 0578 4560

Notice#: 501026734; ON, CHRISTIAN CHESSON, CHRISTIAN DREW, 2409 JOHNS ALLEY, LAKE CHARLES, LA 70605 TAXES: 1,778.19 WITH INTEREST AND COST TO BE

ADDED.

LOT 22 BLK 14 OCEAN VEIW SUB OF PORTIONS OF SECS 34 & 35 T15S R13W PER 848-364)#25837 (#248228)(#261790 900-330) (#293623 1005-869 KEVIN GEORGE TO CONSTR UNLIM) (#293831 1006-373 CONSTR UNLIM TO ROBERT K DOWNS) (#293832 1006-376 ACK OF SEP PROP) (#301575 C/D FROM ROBERT KEITH DOWNS) Cert#7103 4266 4990 0578 4577

Tax Notice#: 501027900; CLARK, RICKEY L & REBEC-CA A, 1114 MOON RD, WARD, AR 72176

TAXES: 198.37 WITH INTER-EST AND COST TO BE ADDED.

WATERFRONT LOTS 28,29,30,31,32,33,34 & 35 OF BLK 6 UNIT 2 HOLLY BEACH, A SUB OF PART OF SECS 10, 11 & 12 T15S R11W. (#127979 287-3) (FROM AUSTIN & DOROTHY ROBERTSON #248738 851-261) Cert#7103 4266 4990 0578 4591

Tax Notice#: 501028000: CLARKE, KENNETH W ET AL & F WILLIAM PARKER, 718 E 7TH STREET, CROWLEY, LA 70526

TAXES: 148.80 WITH INTER-EST AND COST TO BE ADDED.

LOT 8 BLK 2 UNIT 1 LONG BCH SUB OF SEC 27-30 T15S $R13W \ (\#103159 \ 201\text{-}157) \ (ADJ$ #218243 708-351) (REDEMP #229981 763-655) (SUCC JOSEPH R CLARKE JR #230943 768-272) (T/SALE #240699 815-870) (REDEMP #241947 820-497) F WILLIAM PARKER - UND 1/2 INT; MARILYN CLARKE - UND 1/4 INT; KENNETH W CLARKE UND 1/16 INT; STEPHEN R CLARKE - UND 1/16 INT; BRIAN J CLARKE - UND 1/16 INT; ALLISON CLARKE - UND 1/16 INT Cert#7103 4266 4990 0578 4607

Tax Notice#: 501033200; COULTER, LEE ANN, 1407 DUPONT DR, ORANGE, TX 77630

TAXES: 42.64 WITH INTER-EST AND COST TO BE ADDED.

TOTAL ACRES: 42.645 ACS. UND 1/2 INT IN THE FOLL 2 TRACTS: 1) AN UND 1/2 INT IN & TO: 9/56 INT IN LOT 4 SEC 12; LOT 1 SEC 13; LOTS 1, 3 & 4 SEC 14; LOTS 2, 3, 4, 5 & 6 SEC 22 T12S R14W. 2) AN UND 2/7INT IN LOT 4 SEC 12; LOT 1 SEC 13; LOTS 1, 3, 4 SEC 14; LOTS 2, 3, 4, 5 & 6 SEC 22 T12S R14W, TOTAL ACS BEING 231.86 ACS. (R-558) (80-581 & ACS OF LOT 8 OF PAVELL SUB OF 1000 ACS. SD LOT 8 BEING SIT IN SEC 31 T14S R14W, & SEC 6 T15S R14W; NE/4NE/4 SEC 8 & S/2SE/4SW/4 & NW/4SE/4SW/4 SEC 15; E/2NW/4SE/4 SEC 22 T15S R15W UND 1/4 INT IN SE/4SE/4 SEC 8 & N/2NE/4 SEC 17; UND 1/2 INT IN N/2SE/4 & SW/4 SE/4 & S/2NE/4 SEC 7 LESS UND 6 AC INT OUT OF W/2SW/4NE/4 SEC 7 T15S R14W (#295370 EXECUTOR'S DEED FROM JOHN & MARGURITTE GREEN EST) Cert#7103 4266 4990 0578 4928

Notice#: 501069000; Tax HEARN, MARTIN LUTHER & JOYCE A, 1243 HICKORY RIDGE RD, LEESVILLE, LA 71446

TAXES: 66.97 WITH INTER-EST AND COST TO BE ADDED. BEG AT A PT 530 FT S OF NW COR OF BLK 1 UNIT 1 HOLLY BCH SUB OF PART OF SEC 10-12 T15S R11W, RUN S ON SD W Tax Notice#: 501100300; MOORE, BARTLETT DOE JR % ANN M WINKELMANN, LINE OF SD BLK 1 UNIT 1 OF SD SUB 70 FT, W 25 FT, N ON PRL LINE WITH W LINE OF SD BLK 1 UNIT 1 70 FT, E 25 FT TO BEG. W/2 OF THE FOLL: COM AT A PT 530 FT S OF NW COR OF BLK 1 UNIT 1 HOLLY BCH SUB OF SEC 10-12 T15S R11W, ON W LINE OF BLK 1 40 FT, É TO E LINE OF BLK 1; N 40 FT, W TO BEG W/IMPS. (#142963 341-568) E/2 OF THE FOLL: COM AT A PT 530 FT S OF NW COR OF BLK 1 UNIT 1 HOLLY BCH SUB OF SEC 10-12 T15S R11W, S ON W LINE OF SD BLK 1 40 FT, E TO E LINE OF BLK 1, N 40 FT, W 40 FT TO BEG. (#190839 571-523) (#224305 736-502) (T/SALE ADJ #235683) (#236749 797-127 REDPT (JUD BILL OF SALE #237236 800-400) (FROM RAYMOND & HAZEL GUILLORY #246691 840-508) Cert#7103 4266 4990 0578 5000 501070100;

Tax Notice#: 501070100; HEBERT, KELLY ET AL, 13723 VETERANS MEMORIAL DR, KAPLAN, LA 70548-9316

TAXES: 12.41 WITH INTER-IN SECS 15, 16, & 17 T15S R12W. (#299439 LESS 1 % PER EST AND COST TO BE ADDED. 99% INTEREST IN THE FOL-LOWING: UND 1/2 INT IN LOT 60 BLK 7 UNIT 1 HOLLY BEACH SUB, A SUB OF PART OF SECS 10-12 T15S R11W (#223533 733-15) (#223862 734-Tax Notice#: 501109000; **PETERSON, WILLIE N & ARCHIE**, 8323 ROCKHILL, HOUSTON, TX 77061 TAXES: 69.62 WITH INTER-443). (#296832 JOP EVELYN L HEBERT TO JOSEPH K HEBERT JR 1/3; MERLIN HEBERT 1/3 & BLAINE HEBERT 1/3) (#303968 T/SALE-FOR 1% TO RAINBOW RIGHT-EOUS & ASS'D TO THEM) OWNERSHIP: KELLY HEBERT 1/2 JOSEPH K HEBERT JR 1/6 BEG AT A PT 15 CHS W OF NE COR OF NE/4NE/4 SEC 12 T15S MERLIN HEBERT 1/6 BLAINE HEBERT 1/6 Cert#7103 4266 $4990\ 0583\ 5019$

Notice#: 501075600; Tax HORTMAN, JACOB CYRUS &, III REBECCA L, 17966 HWY

371, MINDEN, LA 71055 TAXES: 206.70 WITH INTER-EST AND COST TO BE ADDED. LOTS 7, 8, 9, 54, 55, & 56 OF BLK 2 UNIT 3 OF HOLLY BEACH A SUB OF PART OF SEC 10, 11, & 12 T15S R11W. (#147326 361-371) (#255355 877-857 CURTIS & AZELIA TRA-HAN) LOTS 5, 6, 57 & 58 BLK 2 UNIT 3 HOLLY BEACH A SUB OF PART OF SECS 10, 11 & 12 T15S R11W (#260675 897-284) Cert#7103 4266 4990 0583 5040

501076100: Tax Notice#: 501076100; HOUSSIERE, CHARLES R, III, 1990 POST OAK BLVD STE 800, HOUSTON, TX 77056-3812 TAXES: 17.85 WITH INTER-EST AND COST TO BE ADDED.

* TOTAL ACRES: 18.21 ACS. BERRY, **ELEANOR**, 505 S LEBANON, MAPLEWOOD, LA 70663 AN UND 50% IN THIS ENTIRE ASS'T: UND 8.323300% INT IN THE FOLL: UND 27/40 INT IN S/2NE/4, N/2SE/4 & SW/4SE/4 SEC 5 T12S R13W, LESS INT OF JOHN B DAIGLE. UND 3/4 INT IN LOTS 1-3 SEC 36 T12S R15W & LOTS 2-5 SEC 1 T13S R15W, LESS INT OF J B DAIGLE $\begin{array}{l} (\#72864) \ UND \ 1/4 \ INT \ IN \ NW/4, \\ N/2NE/4 \ \ SEC \ \ T12S \ \ R13W \\ (\#72864) \ W/2SE/4 \ \& \ THAT \ PART \end{array}$ OF NE/4SW/4 LYING S & E OF RIVER; THAT PART SE/4NW/4 S & E OF RIVER SEC $(\#109642 \ \#110332 \ \#110333$ #110334 #110335 #110336 #111508 & INCL IN THIS ASS'T) NW/4NE/4, E/2NE/4 SEC 7 T12S R13W LESS THE INT OF J B DAIGLE (#72864) (#72864) (#128827 289-591) (#192565 581-210). (JUDICIAL BILL OF SALE TO AMOCO #237238 800-401) (#258868 891-653) (#290401 998-206 1873 PATENT TO ALEXAN-DER GILMER) Cert#7103 4266 4990 0583 5057 Tax Notice#: 501084500; LANGE, PRESTON A, 2729 ANNE ST, PORT ARTHUR, TX 77640 TAXES: 33.05 WITH INTER-EST AND COST TO BE ADDED. BEG AT SW COR OF LOT 1 BLK 4 OF BLKS NO'S 1, 2, 3, & 4 J B CONSTANCE SUB #4 LOC IN W/2 SEC 8 T15S R12W & IN SECS 43 & 44 T15S R13W, E ON S LINE 50 FT, N 100 FT, W PRL TO S LINE OF LOT 1 50 FT & S 100 FT TO PT OF BEG. (50 FT X 75 FT PIECE SOLD TO P J LANGE #201414 629-20). BEG 100 FT N OF SW COR OF LOT 1 OF BLK 4 PLAT OF SURVEY OF BLK NOS 1, 2, 3, & 4 OF J B CONSTANCE SUB NO 4 LOCATED IN W/2 SEC 8 T15S R12W & IN SECS 43 & 44 T15S R13W, FROM SD PT OF BEG RUN N 50 FT, E PRL WITH S LINE OF LOT 1 50 FT, S 50 FT, W PRL WITH S LINE OF LOT 1 50 FT TO BEG. (#149230 369-641, #176682 500-149) Cert#7103 4266 4990 0583 5101

Tax Notice#: 501090980; MASSEY, DAVE, 4021 BYRON, LA 71101 HOUSTON, TX 77005 TAXES: 33.05 WITH INTER-

501096900;

216-224)

EST AND COST TO BE ADDED.

6 BLK 1 HENRY DAIGLE SUB IN W/2 SEC 44 T15S R13W.

(#119249 254-178) (#288979 994-

7) FROM PAUL & PATRICIA

HAEUBER) Cert#7103 4266 4990

Tax Notice#: 501096900; MECHE, JEAN CLAYUS % MONA LEDOUX, 3926 HWY

TAXES: 49.62 WITH INTER-

WATERFRONT LOTS

EST AND COST TO BE ADDED.

12 & 51 BLK 6 UNIT 5 HOLLY

BCH, A SUB OF PART OF SECS

10-12 T15S R11W (#108645 216-

Cert#7103 4266 4990 0583 5224

2807 BELUCHE DR, GALVE-

EST AND COST TO BE ADDED.

OF 1/4 OF N/2NE/4 SEC 5 T12S

R13W. (DOUBLE ASSESSED

WITH J B DAIGLE EST., MRS

EMMA SMITH DAIGLE, MRS

MARY E JONES, A M MAYO HEIRS ET ALS, & THE TEXAS

CO). (86-218: DONATION FROM

KILBURN MOORE) (#192565

581-210).(#290401 998-206 1873

PATENT TO ALEXANDER GILMER) Cert#7103 4266 4990

SON, CLIFFORD B & THEL-

MA, 316 BEACHVIEW CIR, HOT

TAXES: 1.67 WITH INTER-EST AND COST TO BE ADDED.

FOLL PER T/SALE #303969: 99% INT IN ALL THE FOLL PER

T/SALE #2599439: LOT 46 OF

REVISED PEVOTO BCH A SUB

T/SALE TO RAINBOW RIGHT-

EOUS & ASS'D TO THEM)

(#303969 LESS 10% PER T/SALE

TO RAINBOW RIGHTEOUS &

ASS'D TO THEM) Cert#7103

EST AND COST TO BE ADDED.

ACS. AN UND 1/4 INT IN & TO

ALL OF THE FOLL TO-WIT:

R15W, W 5 CHS, S 20 CHS, E 5

CHS, N 20 CHS TO PT OF BEG

AN UND 1/40 INT IN THE

FOLL: S/2N/2, N/2S/2, N/2NW/4

NW/4NE/4 SEC 12 T15S T15W N/2S/2, N/2 SEC 11 T15S R15W

L&E 4 ACS WHERE OIL WELL

MACHINERY STOOD. BEG AT

PT 75 CHS W OF NE COR OF

NW/4SE/4 SEC 32 T14S R14W, W

12 CHS 50 LKS, S 100 CHS, E 12 CHS 50 LKS TO PT 75 CHS W

OF NE COR OF NW/4NE/4 SEC

5 T15S R14W, N 100 CHS TO PT

OF BEG - ÁLSO KNOWN AS

LOT 7 PAVELL SUB AN UND 45-

5/7 ACS INT IN N 3/4 OF SEC 10

(#299440 LESS 1/4 OF 1% INTEREST PER T/SALE TO RAINBOW RIGHTEOUS &

ASS'D TO THEM) Cert#7103

Tax Notice#: 501115100; RAS-

TAXES: 1.67 WITH INTER-

STANLEY

&

 $4266 \ 4990 \ 0583 \ 5392$

TOTAL ACRES: 50.8725

4266 4990 0583 5286

90% INTEREST IN THE

SPRINGS, AR 71913

Tax Notice#: 501102400; NEL-

0583 5231

TAXES: 3.97 WITH INTER-

* TOTAL ACRES: 4.0 ACS. 1/5

STON, TX 77551-1509

(#108645

104, OPELOUSAS, LA 70570

0583 5170

LOT 5 & W 12 FT 6IN OF LOT

TAXES: 82.70 WITH INTER-EST AND COST TO BE ADDED. LOTS 1, 2, 3 & 4 BLK 1 UNIT

2 HOLLY BEACH, A SUB OF PART OF SECS 10-12 T15S R11W W/IMPS (FROM JOSEPH C TALBOT #247469 844-134) (#265135 911-185 INT FROM SHERYL R SCOTT) Cert#7103

4266 4990 0583 5491 Tax Notice#: 501126000; SELLERS, JOHN W & LONA, 9908 US HWY 167, ABBEVILLE, LA 70510

TAXES: 12.41 WITH INTER-EST AND COST TO BE ADDED. ***WATERFRONT*** UND 1/2 INT IN LOT 60 BLK 7 UNIT 1 HOLLY BEACH SUB, A SUB OF PART OF SECS 10-12 T15S R11W (#223533 733-15) (#223862 734-443). Cert#7103 4266 4990 0583 5507

Tax Notice#: 501129900; SPURNY, BETTY, 522 BERES-FORD, HOUSTON, TX 77015-2802

TAXES: 37.19 WITH INTER-EST AND COST TO BE ADDED.

* TOTAL ACRES: 25.5 ACS. UND 1/2 INTEREST IN ALL THE FOLLOWING PROPERTY: UND 1/4 INT IN THE FOLL: BEG AT A PT 15 CHS W OF NE COR OF NE/4NE/4 SEC 12 T15S R15W, THEN W 5 CHS, S 20 CHS, E 5 CHS, N 20 CHS TO PT OF BEG. UND 1/40 INT IN THE FOLL: S/2N/2, N/2S/2, N/2NW/4, NW/4NE/4 SEC 12 T15S R15W, N/2S/2, N/2 SEC 11 T15S R15W; S/2S/2 SEC 2 T15S R15W, LESS 4 ACS. BEG AT A PT 75CHS W OF NE COR OF NW/4SE/4 SEC 32 T14S R14W, THEN W 12CHS 50LKS, S 100 CHS, E 12CHS 50LKS, TO A PT 75 CHS W OF NE CÓR OF NW/4NE/4 SEC 5 T15S R14W, THEN N 100 CHS TO PT OF BEG - ALSO KNOWN AS LOT 7 PAVELL SUB UND 45-5/7 AC INT IN N 3/4 OF SEC 10 & S/2S/2 SEC 3 T15S R15W (AFFID OF EVELYN M YOUNG #231044 768-376) (AFFID OF EVELYN M YOUNG #232091 773-538) Cert#7103 4266 4990 0583 5569

Tax Notice#: 501132500; STEVENS, ALLEN RAY, 1633 DUHON RD, DUSON, LA 70529 TAXES: 20.71 WITH INTER-

EST AND COST TO BE ADDED. LOT 44 BLK 4 UNIT 1 HOLLY

BCH SUB OF SEC 10-12 T15S R11W (#170711 470-179) (#210734 675-343) (#210735 675-345). (#214049 694-253) (#215916 701-996).(#288398 992-449 SUR-VEY PLAT) (#288918 993-722 JOP MABLE B STEVENS TO EMERY STEVENS) (#288919 993-725 DONATION EMERY STEVENS TO ALLEN RAY STEVENS) Cert#7103 4266 4990 0583 5576

Tax Notice#: 501132501; STEVENS, ALLEN RAY, 1633 DUHON RD, DUSON, LA 70529 TAXES: 41.33 WITH INTER-

EST AND COST TO BE ADDED. LOTS 45 & 46 BLK 4 UNIT 1 HOLLY BCH, A SUB OF PART OF SECS 10-12 T15S R11W, W/IMPS (#218304 708-570). (#288398 992-449 SURVEY PLAT) (#288918 993-722 JOP MABLE B STEVENS TO EMERY STEVENS) (#288919 993-725 DONATION EMERY STEVENS TO ALLEN RAY STEVENS) Cert#7103 4266 4990 0583 5583 Tax Notice#: 501141828; TRUESDELL, JEFF ET AL, 1011 ROUNDABOUT TR,

ANDERSON, SC 29625 TAXES: 1.00 WITH INTER-EST AND COST TO BE ADDED.

TOTAL ACRES: .01 ACS. 1% INTERST IN ALL THE FOL-LOWING: 30% INTEREST IN THE FOLLOWN T/SALE #299427: UND 1/3 INTEREST IN ALL THE FOL-LOWING: 90% INT IN THE FOLL PER T/SALE #226884: UND 1/10 INT IN E/2SW/4SW/4 SEC 12 T15S R15W (T/SALE #226884 748-592) (.20 AC INT) (*.067 AC INT*) 5% INT IN THE FOLL PER T/SALE #231022: 90% INT IN THE FOLL: UND 1/10 INT IN E/2SW/4SW/4 SEC $12 \ T15S \ R15W \ (T/SALE \ \#231022)$ (.09 AC INT) (*.03 AC INT*) 50% INT IN THE FOLL PER T/SALE #235668: 95% INT IN THE FOLL: 90% INT IN THE FOLL: UND 1/10 INT IN E/2SW/4SW/4 SEC 12 T15S R15W (T/SALE #235668 790-51). (.855 AC INT) (*.285 AC INT*) 65% INT IN THE FOLL PER T/SALE #240701: 50% INT IN THE FOLL: 95% INT IN THE FOLL: 90% INT IN THE FOLL: UND 1/10 INT IN E/2SW/4SW/4 SEC 12 T15S R15W. (LESS 10% T/SALE #226884 748-592) (LESS 5% OF 90% T/SALE #231022) (LESS 50% T/SALE #235668 790-51) (T/SALE #240701 815-874) (.556 AC INT) (*.185 AC INT*) 100% INTEREST IN THE FOLL PER T/SALE #250499: 99% INT IN THE FOLL: 35% INT IN THE FOLL: 50% INT IN THE FOLL: 95% INT IN THE FOLL: 90% INT IN THE FOLL: UND 1/10 INT IN E/2SW/4SW/4 SEC 12 T15S R15W. (LESS 10% T/SALE #226884 748-592) (LESS 5% OF 90% T/SALE #231022) (LESS 50% T/SALE #235668 790-51) (LESS 65% T/SALE #240701 815-874) (LESS 1% T/SALE #245519 835-246) (#250499 857-261 T/SALE 100%) (.296 AC INT) .0987 AC INT*) (#285209 982-572 JOP JOHNIE R & PATSY CHENEY) (#293177 1004-538 BUY/SALE AGREEMENT) OWNERSHIP: MICHAEL R CHENEY 1/2 INT; MICHELLE R CHENEY 1/2 INT (#299427 T/SALE FROM MICHAEL R CHENEY ET AL) (#303972 LESS 99% TAX SALE TO RAINBOW RIGHTEOUS & ASS'D TO THEM) Cert#7103 4266 4990 0583 5620 Tax Notice#: 501142500; UNDERWOOD, OSCAR W JR (PROF) ESTATE, 311 EDNAM DR, CHARLOTTÉSVILLE, VA 22903

#201552 630-46); 1/6 INT IN LOT 36-A PELICAN POINT SUB, PART 4. A SUB IN SEC 21 T12S R9W (#224388 736-812). S 20 FT OF LOT 35 OF PELICAN POINT SUB, PART 4, A SUB IN SEC 21 T12S R9W (#228431 755-304). Cert#7103 4266 4990 0578 3853 Tax Notice#: 401076700:

STEMMLER, KATHERINE L ET AL, 4125 ALMA LANE, LAKE CHARLES, LA 70605

TAXES: 37.90 WITH INTER-EST AND COST TO BE ADDED.

TOTAL ACRES: 10.90 ACS. UND 1/44 INT IN NW/4NE/4 SEC 6 T12S R6W (AUGUST LEDOUX EST) UND 1/4 INT IN NE/4NW/4 SEC 6 T12S R6W (#154185 391-314). (DON FROM LEBLEU WOODROW TO KATHERINE STEMMLER ET AL #231752 772-229) (#272292 937-642: DONATION OF USUFRUCTARY INTEREST FROM RELEY C LEBLEU TO WOODROW WILSON LEBLEU) WOODROW LEBLEU KATHERINE USUFRUCT: LEBLEU STÉMMLER - 1/4 INT, ANTHONY JOHN LEBLEU - 1/4 INT, GERALD LEE LEBLEU -1/4 INT, DWIGHT JAMES LEBLEU - 1/4 INT. Cert#7103 4266 4990 0578 3877

500012601; Notice#: FINCHER, WILLIAM F & PENNY E, 155 DELTRA HARDIN RD, HACKBERRY, LA 70645

TAXES: 18.21 WITH INTER-EST AND COST TO BE ADDED.

BEG ON THE S LINE OF LOT 3 A DIST OF 225-FT E'LY FROM THE SW COR. OF LOT 1 OF BLK 2 OF J.B. CONSTANCE SUB #4, LOC IN FRL SEC 44, T15S R13W, THENCE IN AN E'LY DIR FOLL THE S LINE OF LOTS 3 & 4 A DIST. OF 76 FT., THENCE N 75 FT, THENCE WLY PRL TO THE S LINE OF SAID LOTS 3 & 4 A DIST OF 76 FT AND THENCE S 75 FT TO THE PT OF BEG TOGETHER WITH ALL BLDGS AND IMPS THEREON. BEG ON THE N LINE OF LOT 2 AT A DIST OF 165 FT E'LY FROM THE NW COR OF LOT 2 OF BLK 2 OF J.B. CONSTANCE SUB #4 LOC IN THE W/2 OF SEC 8, T15S R12W AND IN SECS 43 & 44 T15S R13W THENCE IN AN E'LY DIR 80 FT TO THE NW COR OF A TRACT OF LAND BEL TO THEO PRINCE, THENCE S 75 FT TO SW COR OF THEO PRINCE LAND. THENCE IN A W'LY DIR 80 FT OT SE COR OF MRS. LILLIAN MANN LAND, THENCE N 75 FT TO PT OF BEG & THE NE COR OF MRS. LILLIAN MANN LAND, W/IMPS. (ACT OF CORR #168956 462-165)(#238222 805-502 #238223 805-510) (LESS 4266 4990 0578 4225 Tax Notice#: 500031985: TRA-

HAN, HELEN % AMANDA LEGÉR, 6514 GULF BEACH HWY, CAMERON, LA 70631

TAXES: 41.33 WITH INTER-EST AND COST TO BE ADDED. TOTAL ACRES: .4997 ACS

ALL THAT CERTAIN LOT OR PARCEL OF LAND SIT IN JOHNSON BAYOU TO WIT: BEG AT A PT 626.1 FT NORTH OF THE SW CORNER OF LOT 1 OF THE PLAT OF SURV OF THE PARTN OF THE A J BIL-LEAUD EST OF THE W/2SE/4 & E/2SW/4 SEC 11 T15S R14W THEN E 104.3 FT, THEN N 208.7 FT, THEN W 104.3 FT, THEN S 208.7 FT TO THE PT OF BEG (THIS PROP IS NORTH OF PORTION OF LAND OF CHRIS & AMANDA LEGER PURCHASED #250962) (R/W GRANTED - SEE DEED) (#270542 930-304 FROM ROY BILLIEAUD) Cert#7103 4266 4990 0578 4294

Tax Notice#: 501004600; BARCLAY, ROSE O % BREN-DA GOTCHER, 3015 MEM-PHIS, NEDERLAND, TX 77627

TAXES: 248.02 WITH INTER-EST AND COST TO BE ADDED

LOTS 1 & 20 BLK 15 OCEAN VIEW SUB OF PORT OF SEC 34 T15S R13W & SEC 35 T15S R13W (#154946 394-40) LOT 18 BLK 15 OCEAN VIEW SUB OF PORT OF SEC 34 & 35 T15S (#156451 400-748) 747-676) (WILL R13W (#226627)#227438) Cert#7103 4266 4990 0578 4348

Notice#: 501004700; Tax BARCLAY, ROSE O % BREN-DA GOTCHER, 3015 MEMP-NIS, NEDERLAND, TX 77627

TAXES: 99.25 WITH INTER-EST AND COST TO BE ADDED. COM 50 FT S OF SE COR OF

OT ACQUIRED CLARENCE SANDEFER, THEN S 25 FT, W 50 FT, N 85 FT, E 50 FT TO PT OF BEG (#154155 391-223) LOT 6 ZINA HILLS SUB IN SEC 40 T15S R13W (#202021 633-511). (WILL #227438 750-591). Cert#7103 4266 4990 0578 4355

Tax Notice#: 501006000; BEARB, AMELIA, 120 HAR-LOW ST, DUSON, LA 70529

TAXÉS: 41.33 WITH INTER-EST AND COST TO BE ADDED.

LOTS 47 & 48 BLK 4 UNIT 1 HOLLY BEACH SUB, A SUB OF PART OF SECS 10-12 T15S R11W W/IMPS (#153295 387-272) (#222708 729-7) (#225908 744-682) (IMMOB #236933 798-141) (#236980 798-668) (#240660 815-852) Cert#7103 4266 4990 $0578\ 4362$

Tax Notice#: 501009500; BLOCH, MOISE, 2100 ST

582) (#157387 404-423) (SUCC FRED RICHARDSON #232244 774-185). (#275694 949-43 TAX SALE FROM ALICE RICHARD-SON COULTER) (#276843 953-191REDEMPTION FROM J P CONSTANCE) (#280040 963-301 DONATION FROM ALICE R COULTER) Cert#7103 4266 4990 0578 4669

Tax Notice#: 501039700; DARBY, MELVIN B, BOX 310, ARNAUDVILLE, LA 70512

TAXES: 1.00 WITH INTER-EST AND COST TO BE ADDED. * TOTAL ACRES: .1875 ACS. 30% INT IN FOLL PER T/SALE #299434: UND 1/8 INT IN THE FOLL: AN UND 5 AC INT OUT OF UND 4/5 INT OF UND 1/5 INT IN S/2N/2, N/2NW/4, NW/4NE/4, N/2S/2 SEC 12; S/2S/2 SEC 2; N/2, N/2S/2 SEC 11 T15S R15W (#211285 679-197). (#285797 984-185 DONATION FROM JAMES CARROLL DARBY) (#299434 LESS PER T/SALE TO RAINBOW RIGHTEOUS & ASS'D TO THEM) Cert#7103 4266 4990 0578 4713

Tax Notice#: 501054400; FLANAGAN, CHRISTIE JR ET AL, 4305 FOREST DR, PORT ARTHUR, TX 77640

TAXES: 19.84 WITH INTER-EST AND COST TO BE ADDED. TOTAL ACRES: 20 ACS. W/2SE/4SE/4 SEC 21 T15S R15W. {MARY FLANAGAN, CATHERINE SIMMS & CHRISTOPHER FLANAGAN, JR} (SUCC OF MARY FLANA-GAN #204829 646-705 & INC IN THIS ASS'T). Cert#7103 4266 4990 0578 4829

Tax Notice#: 501063500; GREEN, JOHN RANDALL, P O BOX 15, VASHON ISLAND, WA 98070

TAXES: 7.78 WITH INTER-EST AND COST TO BE ADDED.

* TOTAL ACRES: 3.95 ACS. UND 1/2 INTEREST IN ALL THE FOLLOWING PROPERTY: UND 2.18% INT IN THE FOLL: UND 7/8 INT IN UND 1/4 INT IN N/2S/2 SEC 1; N/2SE/4 SEC 2 T15S R15W & N/2SW/4 SEC 6 T15S R14W, LESS UND 4 AC INT BEING UND 66 AC INT IN ABOVE; UND 82.75 AC INT OUT OF W'RN 3/4 OF LOT 8 OF PAVELL SUB. BEG AT A PT 87CHS 50LKS W OF NE COR OF NW/4SE/4 SEC 32 T14S R14W; THEN W 12CHS 50LKS TO A PT, THE NW COR OF NW/4SE/4 SEC 31 T14S R14W; THEN E 12CHS 50LKS TO A PT 87CHS 50LKS W OF SE COR OF NW/4SE/4 SEC 6 T15S R14W THEN N 100 CHS TO PT OF BEG CONT 125 ACS, LESS UND 6 AC INT OUT OF W'RN 93.75

Tax Notice#: 501088900; LOUISIANA JETTY & LIGH-TERING % GEORGE WHIT-NEY, 19415 LATERRE DR, KILŃ, MS 39556-6418

TAXES: 317.41 WITH INTER-EST AND COST TO BE ADDED. TOTAL ACRES: 120.0 ACS LOTS 1 & 2 SEC 20 T15S R15W. (C-150) Cert#7103 4266 4990 $0583\ 5149$

Tax Notice#: 501090975; MASSEY, DAVE & BETTY, 4021 BYRON, HOUSTON, TX 77005

TAXES: 66.12 WITH INTER-EST AND COST TO BE ADDED.

LOTS 3 & 4 BLK 1 HENRY DAIGLE SUB LOC IN W/2 SEC 44 T15S R13W W/IMPS (#142012 338-28) (FROM I DOMMERT #276100 950-159) Cert#7103 4266 4990 0583 5163

EST AND COST TO BE ADDED. **UNDERWATER** BEG ON E LINE OF FRL SEC 43 T15S R13W AT NW COR OF LOT 36 OF J.B. CONSTANCE SUB #2 IN S PORT OF FRL SEC 44, T15S R13W. W 25 FT ON A LINE WHICH RUNS S 82 DEG W, S PRL WITH E LINE OF FRL SEC 43 175 FT, M/L, TO SHORE LINE OF GULF, E FOLL SHORE LINE OF GULF, TO E LINE OF FRL SEC 43, N ON E LINE OF FRL SEC 43 & W LINE OF J.B. CONSTANCE SUB #2 175 FT, M/L, TO PT OF BEG, SD PROP BEING 25 FT IN WIDTH RUN-NING E TO W & APPROX 175 FT IN DEPTH RUNNING FROM N TO S. (#154017 390-625) (#157750 405-642). Cert#7103 4266 4990 0583 5408

Notice#: 501118448; HOME CORPORA-Tax ROAD TION, 1201 NORTH THIRD ST, SUITE 7-290, BATON ROUGE, LA 70802

TAXES: 41.33 WITH INTER-EST AND COST TO BE ADDED.

LOTS 18 & 33 BLK 2 UNIT 4 HOLLY BEACH SUB OF SECS 10, 11 & 12 T15S R11W (#181253 & #192175).(#202305 634-506). (#307016 CASH SALE FROM RAYWOOD & ALMA LANDRY) Cert#7103 4266 4990 0583 5439

Tax Notice#: 501124900; SCHEXNYDER, RICKY J & ANNETTE M, 114 DRONET ST, KAPLAN, LA 70548

TAXES: 124.00 WITH INTER-EST AND COST TO BE ADDED. LOTS 4 & 5 BLK 4 UNIT 3 HOLLY BCH SUB OF PART OF SECS 10-12 T15S R11W (#210773 675-452). LOTS 58 & 59 BLK 4 UNIT 3 HOLLY BCH SUB OF PART OF SECS 10-12 T15S R11W, SAME BEING S/2 E 50.66 FT OF JOS CORMIER HRS PARTN (#235035 787-623). (#258161 889-153 FROM J. BROUSSARD) Cert#7103 4266 4990 0583 5477

Tax Notice#: 501124901; SCHEXNYDER, RICKY J & ANNETTE M, 114 DRONET ST, KAPLAN, LA 70548 TAXES: 23.14 WITH INTER-

EST AND COST TO BE ADDED. E/2 OF W 74.34 FT OF LOT 2 OF JOS CORMIER HRS PARTN BEING DES AS LOTS 1, 2, 3, 4, 5, 58, 59, 60, 61 & 62 BLK 4 ÚNIŤ 3 ĤOLLY BCH SUB OF SEC 10-12 T15S R11W. (#195417 596-498)(#219950 714-500). (LESS TRACT 37.17 X 62.50' TO ROSE LEBLANC ET AL #233289 778-739). (#265283 911-583 SUCC MABLE P CHOATE) (#300245 C/D FROM FRANK CHOATE) Cert#7103 4266 4990 $0583\ 5484$

Tax Notice#: 501125300; SCOTT, GREGORY, 1718 CEN-TENARY BLVD, SHREVEPORT,

TAXES: 1.00 WITH INTER-EST AND COST TO BE ADDED. * TOTAL ACRES: .62 ACS. AN UND 1/64 INT IN AND TO NW/4SW/4 SEC 9 T12S R12W.

(#102701 199-500). OSCAR W. UNDERWOOD III 1/3; ELLEN UNDERWOOD ECKFORD 1/3; VIRGINIA MERILL UNDER-WOOD 1/3. Cert#7103 4266 4990 Page 10, The Cameron Parish Pilot, Cameron, La., April 3, 2008



0583 5637

Tax Notice#: 501146800; WHEELER, LENORA ET AL % LINDA WHEELER-LAPONTA, 110 W BAYSIDE DR, MABANK,

TAXES: 132.27 WITH INTER-EST AND COST TO BE ADDED.

UND 1/2 INTEREST IN ALL THE FOLLOWING: LOTS 21 & 22 OF BLK 13 OF THE OCEAN VIEW SUB A SUB OF PORT OF IRR SEC 34 & 35 T15S R13W W/IMPS. (#88905 158-415 FROM CHARLES F HEBERT) (#125215 276-734 LOUIS WHEELER JR TO LINDA WHEELER) (#151874 381-108 LINDA WHEELER TO LEWIS WHEELER JR & LENO RA) (#172935 482-708 JOP LEWIS WHEELER TO LENORA WHEELER ET AL) OWNER-SHIP: LENORA WHEELER - 1/2 & USUFRUCT LINDA WHEEL-ER - 1/4; JANICE WHEELER GUINS 1/4 Cert#7103 4266 4990 0583 5651 Tax Notice#: 600004900;

BILLEDEAUX, COREY, 175 RAYMOND SANNER LANE, HACKBERRY, LA 70645

TAXES: 229.97 WITH INTER-EST AND COST TO BE ADDED. TOTAL ACRES: .8984 ACS

COM S 0 DEG 55" 08" E 693.3 FT FROM THE NE COR OF THE NW/4NE/4 SEC 32 T12S R10W SD PT BEING ON THE E LINE OF SD FORTY; THEN N 59 DEG 36' 28" W 457.1 FT TO THE CEN TERLINE OF A DRIVEWAY; THEN N 66 DEG 23' ALONG SD DRIVEWAY 211.65 FT; THEN S 32 DEG 22' 32" E 374.2 FT TO THE PT OF COM., CONTG 0.8984 ACS (#303496 ACT OF DONATION FROM NITA SANNER ET AL TO COREY BILLEDEAUX Cert#7103 4266 4990 0583 5743

Tax Notice#: 600011335; COLON, MARIA D % CHAR-LENE M MARTINI, 449 LAKE BRREZE DR, HACKBERRY, LA 70645

TAXES: 399.53 WITH INTER-EST AND COST TO BE ADDED. LOTS 16 & 17 BLK 2 LAKE BREESE SUB, A SUB OF A PORT OF S/2S/2 OF E 110 ACS OF FRL SEC 46 12S R10W. (#253488 869-877 H THOMAS TO C MARTINI) (#269993 928-398 C/D C MARTINI TO PIPECO PARTNERS) (1998 14 X 80 WESTERN ADVANTAGE SER#12-99-660-0675B LOC @ 441 LAKEBREEZE RD AS PER PERMIT #2702) (#288575 992-858 CASH WARRANTY DEED FROM PIPECO PARTNERS LTD MARIA COLON) Cert#7103 4266 4990 0583 5866 Tax Notice#: 600021050; ELLIOTT, MICHAEL J, 15005 MINTZ LANE, HOUSTON, TX 77014

TAXES: 848.58 WITH INTER-EST AND COST TO BE ADDED.

COM AT A PT ON E SIDE OF PUB RD 60 FT, NE FROM NW COR OF LOT 1, BLK 4, LAKE BREEZE SUB OF FRL SEC 46-48 T12S R10W, THEN NE ALONG SD E SIDE OF PUB RD 60 FT, E 160 FT TO W BANK OF CAL LAKE, THEN SW ALONG W BANK OF CAL LAKE 60 FT, W 160 FT TO PT OF COM (#182019)W/IMPS. 526-577)(#207142 658-508) (#274557 945-249 AFFIDAVIT OF NAME) (#286722 987-76 CASH WAR-RANTY DEED FROM BOBBY

TILA TO ELLIOTT) JO STANSEL &

6115

Tax Notice#: 600041052; MONCEAUX, STEVE ALLEN & MARY LEE, 399 LAKE BREEZE DRIVE, HACKBERRY, LA 70645 TAXES: 225.36 WITH INTER-

EST AND COST TO BE ADDED. TOTAL ACRES: .88 ACS BEG 244.35 FT W OF THE SE COR OF LOT 7 OF BENJAMIN ELLENDER PARTN IN SEC 23 T12S R10W, W 108.95 FT, T THE SW COR OF LOT 7, N ON THE W LINE OF SD LOT 7, 353.3 FT, E 108.95 FT, S 353.3 FT TO THE PT OF BEG, CONTG .88 ACS M/L. (#297469 WARRANTY DEED FROM URETTA FRA-ZIER TO STEVE ALLEN MON CEAUX & MARY LEE Cert#7103 4266 4990 0583 6122 Tax Notice#: 600046200; RAF-

CECELIA, FIELD. 3213BROUSSARD RD, SULPHUR, A 70665

TAXES: 122.93 WITH INTER-EST AND COST TO BE ADDED.

* TOTAL ACRES: .96 AC. COM AT A PT 4200.8 FT N 89 DEG 13' E 330 FT S & 132 FT W OF NW COR SEC 40, T12S R10W, S 165 FT, W 254 FT, N 165 FT, E 254 FT TO PT OF COM. (#148645 367-480). Cert#7103 4266 4990 0583 6177

Tax Notice#: 600048338; **ROAD HOME CORPORA-TION**, 1201 NORTH THIRD ST, 600048338; SUITE 7-290, BATON ROUGE LA 70802

TAXES: 56.36 WITH INTER-

EST AND COST TO BE ADDED. LOT 2 BLK 1 DENNIS CON-STANCE SUB OF FRL SEC 42 T12S R10W, W/IMPS. (#161853 424-146) (#305127 C/S FROM WHITNEY J & DEBORAH DROUNETT) Cert#7103 4266 4990 0583 6207

Notice#: 600052150 SHULL, DOROTHY, 2550 W NORMAN CIRCLE, ORANGE, TX 77630

TAXES: 93.93 WITH INTER-EST AND COST TO BE ADDED. AN UND 1/2 INT IN THE FOLL: LOT 58 OF E 50 ACS OF FRL SEC 50 T12S R10W $(\#188430\ 559-787)\ (\#267231\ 918-6)$ 736 COMM PROP) (#291887 1001-605 DONATION FROM CARL L SHULL TO DOROTHY M SHULL - CARL 1/2 & DOROTHY 1/2) (#295736 SALE FROM CARL LEVONE SHULL TO KELLY C BICKHAM & ROBIN) Cert#7103 4266 4990

 $0583\ 6214$ Tax Notice#: 600067300; WILLIAMS, BELINDA ESTATE, P O BOX 36, HACK-BERRY, LA 70645

TAXES: 170.74 WITH INTER EST AND COST TO BE ADDED. LOT 44 OF E 50 ACS OF FRL SEC 50 T12S R10W (#182072 527-49) (#222324) (1983 RIVZ 14 80 SER# ROBO5711AL) (#262625 903-267 DON G KEI GLEY TO R SIMMONS) (#262626 903-268 R SIMMONS TO B WILLIAMS) (#284184 978-

655 JUDGMENT OF POSSES SION OF RODNEY R SIMMONS BELINDA WILLIAMS) Cert#7103 4266 4990 0583 6276

Tax Notice#: 601001500; ANCELOT, DARRELL & FER-NELL, 909 SARAH ST, SUL-PHUR, LA 70663 TAXES: 85.41 WITH INTER

EST AND COST TO BE ADDED. **TOTAL ACRES: .33 ACS BEG AT NE COR OF LOT 4 BENJAMIN ELLENDER SUB THEN W 561.95 FT TO PT OF COM, S 127.91 FT, W 110.6 FT, N 128.03 FT, E 110.06 FT TO PT OF COM IN SEC 23 T12S R10W (#221386 722-570) Cert#7103 4266 4990 0583 6306

Tax Notice#: 601040100; GORUM, H W PETE % TERRY

TY THAT IS LEFT IS THE ROADS IN HURD SUBDIVI-SION** BEG AT SW COR OF SEC 41 T12S R10W, THEN N 42DEG E UP W LINE SEC 41, 1171 FT, S 6DEG 30MIN E 147 FT, N 84DEG 15MIN E 268.5 FT, N 1DEG 36MIN W 156 FT, E 279.3 FT, S 1DEG 36MIN E 907.4 FT TO S LINE SEC 41, THEN W BETWEEN SEC 41 & 42 1367.6 FT TO PT OF BEG. (#241512 818-454 R HURD TO N JINKS (#241516 818-464 R HURD TO G PORTIE) (#241517 818-465 DRY AGMT) (#242626 823-852 R HURD TO J HURD) (#247994 846-747 R HURD TO W PEARCE) (#247995 846-749 R HURD TO L PEARCE) (#248011 846-799 R HURD TO R MAD-DOX) (#248142 847-798 CORR) (#252488 865-464 R HURD TO J THIBODEAUX) (#252732 866 556 R HURD TO C BROWN (#258719 891-57 R HURD TO L WHATLEY) (#261006 898-170 R HURD TO K ANGE) (#262533 902-853 R HURD TO L PEARCE) (#267124 921-832 R HURD TO J PATIN) (#278577 959-403 JOP R HURD TO L HURD) (#280712 965-313 CASH SALE FROM LIL-LIAN J HURD TO LONNIE J BURNS & LYNDA) (#293054 1004-179 CASH DEED FROM LILLIAN ETHEL HURD TO ERNEST J WELCH & RUBY (#293315 1004-820 CASH DEED FROM LILLIAN ETHEL HURD TO LONNIE J BURNS & LYNDA) (#293441 1005-184 CASH DEED FROM LILLIAN ETHEL HURD TO CORY DWAYNE WELCH & MISTY) (#293515 1005-508 RATIFICA-TION & CONFIRMATION OF LILLIAN HURD) (#293516 1005-510 CASH SALE FROM LIL-LIAN ETHEL HURD TO AARON C SAVOIE) (#306859 CORREC-TION TO LONNIE BURNS FOR #280712 - LOT 12) Cert#7103 $4266\ 4990\ 0583\ 6535$

Tax Notice#: 601057125; LANDRY, LOUISE CATHER-INE WOLFF, 4773 WINDSONG PARK DR, COLLIERVILLE, TN 38017

TAXES: 59.76 WITH INTER-EST AND COST TO BE ADDED. TOTAL ACRES: 2.3525 ACS

AN UND 7/720 INT IN & TO THE FOLL 2 TRACTS: A). THE SE/4SE/4 SEC 14 T13S R10W. (40 ACS) (.388885 AC INT) B). AN UND 1/4 INT IN & TO THE SW/4NE/4 SEC 33 T12S R10W. (10 ACS) (.097216 AC INT) (#258265 889-412 SUCC N VIN-CENT) AN UND 7/36 INT IN & TO THE FOLL TRACT: TRACT 2: BEG AT A PT 208.7 FT S OF THE NW COR OF SW/4NE/4 OF SEC 28 T12S R10W, THEN S 902.6 FT, THEN E 365.5 FT, THEN N 1111.3 FT, THEN W 156.8 FT, THEN S 208. 7 FT, THEN W 208.7 FT TO PT OF BEG. (8.33 ACS) (1.619716 AC INT) (#258265 889-412 SUCC N VINCENT) (#288123 991-614 SUCC RICHARD A LANDRY TO LOUISE CATHERINE WOLFE LANDRY) (#288840 993-516 CASH DEED FROM NANCY LANDRY, LOUIS LANDRY, RONALD LANDRY, JEANNE M COMEAUX, BETTY ANN HUBER, CATHERINE LANDRY & LOUISE C LANDRY TO LON-NIE & MELANIE LITTLE) #288840 993-516 CASH DEED FROM NANCY LANDRY, LOUIS LANDRY, RONALD LANDRY, JEANNE M COMEAUX, BETTY ANN HUBER, CATHERINE LANDRY & LOUISE C LANDRY TO LONNIE & MELAINIE LIT-TLE) (#288840 993-516 CASH DEED FROM NANCY LANDRY, LOUIS LANDRY, RONALD LANDRY, JEANNE M COMEAUX, BETTY ANN ANN HUBER, CATHERINE LANDRY & LOUISE C LANDRY TO LON-

Broccoli Pasta

Yield: Makes 4 servings.

- 1 pound pasta (spaghetti or fettuccine)
- **3** cloves garlic, pressed
- 1 head broccoli, chopped
- freshly grated Parmesan cheese

1 medium onion, chopped 3 tablespoons olive oil

1 tablespoon lemon juice

Cook pasta in boiling water until al dente, and drain. While pasta is cooking, saute the onion and garlic in the olive oil. Add the chopped broccoli and lemon juice, and continue cooking, stirring occasionally, until tender but not soft. Serve over the drained pasta, and garnish with Parmesan cheese, as desired.

Chicken with Artichokes

Yield: 4 to 6 servings

4 whole chicken breasts, boned and split

1/2 cup Italian salad dressing

1 cup sliced mushrooms (canned or fresh)

1 can (8-1/2 ounces) artichokes, guartered

1 cup chicken broth

1 teaspoon cornstarch

In a large heavy skillet, combine the chicken, salad dressing, mushrooms, artichokes, and broth. Cover and cook over medium heat until the chicken is cooked through, 20 to 25 minutes. Turn the chicken once during the cooking. Remove the chicken, mushrooms, and artichokes to a warm serving platter and keep warm. Dissolve the cornstarch in a little water. Add to the liquid in the skillet, bring to a boil, and cook until the sauce is bubbly and thickened. Pour the sauce over the chicken and serve.

201 S COLLEGE RD, APT #102, LAFAYETTE, LA 70503

EST AND COST TO BE ADDED.

1 AC SQ IN THE NW COR OF 10 AC SIT IN W 40 ACS OF IRR SEC 47 T12S R10W, BEG AT A PT ON S LINE OF SEC 47, 660 FT E FROM SE COR OF 8 AC TRACT IN SEC 35 T12S R10W AN UND 1/7 INT IN E 40 ACS OF W 80 ACS SEC 47 T12S R10W. UND 1/7 INT IN W/2NE/4 SEC 14 T13S R10W (#95216 179-(#223380)732-304)478) 4(8) (#225560 152 552) Cert#7103 4266 4990 0583 6733 Tax Notice#: 601102200; **VIN**-

CENT, JAMES ALEE, 6644 CHOUPIQUE RD, SULPHUR, A 70665

TAXES: 169.08 WITH INTER-EST AND COST TO BE ADDED. AN UNDIVIDED 1/3 INTER-EST IN THE FOLL: LOTS 62 63 & 64 BLK 2 PAR 3 LAKE BREEZE, A SUB OF A PORT OF THE S/2S/2 OF THE E 110 ACS OF FRL SEC 46 T12S R10W. (#117207 246-617). (#162211 & #162212) (#245433 835-139 DIST OF TRUST) Cert#7103 4266 4990 $0583 \ 6856$

Tax Notice#: 1300002430; BILLY B INC, 7500 HARBOR-SIDE DR, GALVESTON, TX 77554

TAXES: 9,334.03 WITH INTEREST AND COST TO BE ADDED.

M/V NAUTILUS Cert#7103 4266 4990 0578 0784

Notice#: 1300002900; Tax BUCKTOWN BARGES INC, 1704 CHANTILLY LAPLACE, LA 70068 DR,

TAXES: 2,341.55 WITH INTEREST AND COST TO BE WITH ADDED.

M/V LAURA Cert#7103 4266 4990 0578 0791

Tax Notice#: 1300009500; ENVIRONMENTAL TREAT-MENT TEAM, P O BOX 84127, BATON ROUGE, LA 70884-4127

CAMERON MEADOWS #26 #168862 - CAMERON MEAD-OWS #38 #168863 - CAMERON MEADOWS #39 #213827 CAMERON MEADOWS #42 CAMERON MEAD #213828 -OWS #43 #157795 - CAMERON MEADOWS #33 #150556 CAMERON MEADOWS #16

Cert#7103 4266 4990 0578 1071 Tax Notice#: 1500007950; PETROLEUM CAPITAL L C, JIM RENFRO, P O BOX 796245, DALLAS, TX 75379

8,726.26 WITH INTEREST AND COST TO BE ADDED.

CAMERON MEADOWS FIELD - SEC 16 T14S R13W: MEADOWS #224358 - CAMERON PARISH SCHOOL BOARD #1 #215451 CAMERON PARISH SCHOOL BOARD #2 #216036 - CAMERON PARISH SCHOOL BOARD #3 Cert#7103 4266 4990 0578 1088

On the date of sale, I will sell such portions of the property as each debtor will point out and in case the debtor will not point out sufficient property, I will at once and without further delay, sell the least quantity of said property of any debtor which any bidder will buy for the amount of taxes, interest and costs due by the said debtor.

The sale will be without appraisement for cash in legal tender money of the United States, and the immovable property sold will be redeemable at any time for the space of three years by paying the price given, including costs and five per cent penalty thereon with interest at the rate of one percent per month until paid.

/s/ Theos Duhon THEOS DUHON, SHERIFF AND EX-OFFICIO TAX COLLECTOR

WITNESSES: /s/ Belinda Dockins **BELINDA DOCKINS** /s/ Carla S. Richard CARLA S. RICHARD

5. Drilling Permits:

a. ExxonMobil Production <u>Company</u> - E. Mud Lake Field, Section 19, T14S, R10W, (proposed 6-inch pipeline and separator to serve J.W. Mecom "B" No. 1 Well), Cameron Parish, LA. (080401)

b. ExxonMobil Production <u>Company</u> - E. Mud Lake Field, Section 19, T14S, R10W, (proposed drillsite and structures for drilling J.W. Mecom "B" No. 1 Well), Cameron Parish, LA. (080402)

c. <u>Rozel Operating Company</u> -Creole Field, Section 4, T15S, R8W, (proposed 3-inch pipeline), Cameron Parish, LA. (080403)

d. Manti Operating Company Lacassine National Wildlife Refuge, Section 6, T12S, R4W, (proposed board road, drillsite, and structures for drilling Lacassine 6 No. 1 Well), Cameron Parish, LA. (080404)

e. <u>Forest Oil Corporation</u> -Sweet Lake Field, Section 21, T13S, R8W, (proposed well location to drill Yount Lee Oil Company Well No. 90), Cameron Parish, LA. (080405)

f. <u>Mack Energy Company</u> Mallard Bay, Section N/A, T13S, R4W, (proposed 4-inch & 8-inch pipelines for producing SL 18505 No. 1 Well), Cameron Parish, LA. (080406)

g. <u>Manti Operating Company</u> Lacassine National Wildlife Refuge, Section 27, T12S, R5W, (proposed well location to drill Lacassine Co. Inc., et al. Well No. 1), Cameron Parish, LA. (080409) 6. Other Permits:

<u>Gulfport</u> Energy Corporation - Hackberry, Sections 34,35, & 36, T11S, R11W, (proposed wave dampening terraces for mitigation under P20071602), Cameron Parish, LA. (080407)

<u>Gulfport</u> Energy Corporation - Hackberry, Sections 34,35 &36, T11S, R11W, (proposed wave dampening terraces for mitigation under P20071609),

TAXES: 9.39 WITH INTER-* TOTAL ACRES: 4.5325 ACS. AN UND 1/4 INT IN THE FOLL:

MICHAEL Cert#7103 4266 4990 0583 5941 Tax Notice#: 600021101; ERICKSON, JEFF, R 2 BOX 58, JACKSONVILLE, TX 75766

TAXES: 17.09 WITH INTER-EST AND COST TO BE ADDED. HOUSE (#208557 664-169) (#208558 664-170) (#247200 842-575 G HANSEN TO L BELLARD Cert#7103 4266 4990 0583 5958

Tax Notice#: 600023800; GILMORE, ELLEN, 2291 WEST RAPHAEL SQUARE, LAKE CHARLES, LA 70611

TAXES: 170.74 WITH INTER-EST AND COST TO BE ADDED.

LOT 24 OF THE E 50 ACS OF FRL SEC 50 T12S R10W. (#245390 834-849 W LEE TO H GILMORE) (#282487 971-842 JUDGMENT OF POSSESSION OF HAROLD W GILMORE TO ELLEN GILMORE) (#298675 WARRANTY DEED & ACT OF IMMOBILIZATION FROM ELLEN M GILMORE TO DAVID V CURRIE & LENA) Cert#7103 4266 4990 0583 6023

Tax Notice#: 600039600; MATTE, DAVID & GEORGIE, P O BOX 251, EDWARDS, MS 39066

TAXES: 112.70 WITH INTER-EST AND COST TO BE ADDED.

TOTAL ACRES: .44 ACS. BEG AT A PT 264 FT E & 330 FT S OF NW COR OF E 79.9 ACS OF SEC 40, T12S R10W, FROM SD PT E 80 FT, N 60 FT, W 80 FT, S 60 FT TO PT OF BEG, W/IMPS THEREON SIT & BEG AT A PT 264 FT E & 330 FT S OF NW COR OF E 79.9 ACS OF SEC 40, T12S R10W E 125 FT, N 115 FT, W 125 FT, S TO BEG W/IMPS (#161546 422-716). Cert#7103 4266 4990 0583 6092

Tax Notice#: 600041051; MONCEAUX, STEVE A & MARY LEE, P O BOX 324, HACKBERRY, LA 70645 TAXES: 1,639.11

WITH INTEREST AND COST TO BE ADDED.

BEG AT A PT 135.4 FT W OF SE COR OF LOT 7 OF THE BENJAMIN ELLENDER EST PARTN OF A PERT OF LOTS 2 & 8 IN SEC 23 T12S R10W., THEN W 108.95 FT, N 353.3 FT E 108.95, S 353.3 FT TO PT OF BEG. W/IMPS CONTG .88 ACS M/L ALSO KNOWN AS MARSH-LAND MOTEL & GRILL. (#237987 804-298 PAMELA LAFLEUR SOLD TO KAYE DESORMEAUX) (#245589 835-**529 ERNIE KAY DESORMEAUX** SOLD TO PAMELA LAFLEUR ET AL) (#250665 857-827 M LAFLEUR & PAM ET AL TO H GILMORE) (#282760 973-221 V/L ELLEN GILMORE TO STEVE A MONCEAUX & MARY LEE) Cert#7103 4266 4990 0583

L GORUM, 1086 SUN MEAD-OW DR, BEAUMONT, TX 77706 TAXES: 11.94 WITH INTER-

EST AND COST TO BE ADDED. IMPS ON LEASED LAND Cert#7103 4266 4990 0583 6498

Tax Notice#: 601047500; HENSHAW, SYBILEEN O'BRYAN, 4548 SUMMERDALE ST, LAKE CHARELS, LA 70605 TAXES: 17.09 WITH INTER-

EST AND COST TO BE ADDED. TOTAL ACRES: 5.245 ACS UND 1/6 INT IN ALL THE FOLL: COM AT SE COR FRI SEC 43 T12S R10W, THENCE W TO PT APP 450 FT, W OF THE CAL. LAKE, THENCE N EQUIDISTANT BET N & S LINE OF SD FRL SEC APP 457.5 FT, THENCE E TO THE E BD LINE OF FRL SEC 43, THENCE IN A S'LY DIR FOLL THE E BD LINE OF SD FRL SEC TO PT OF BEG, UND 1/4 INT IN SW/4NW/4NW/4 SEC 28 T12S R10W, LESS 2 ACS IN A SQUARE IN NW COR OF SD LAND & LESS 2 ACS IN A SQUARE IN SW COR & LESS E 1/5 OF N/2SW/4NW/4NW/4 SEC 28 T12S R10W. COM 2725 FT N & 349 FT E OF SW COR OF LOT 1 OF DOIRON SUB OF SECS 46-49, INC, T12S R9W, THENCE N 10 DEG 30 MIN W 1538.15 FT, TO N LINE OF SEC 46, THENCE S 80 DEG 30 MIN E 242.8 FT ALONG N LINE OF SEC 46 TO MEANDER LINE BY WILLIAMS IN 1833 OF W BANK OF CAL. LAKE, THENCE S 25 DEG 0 MIN É ALONG WILLIAMS LINE OF CAL. LAKE 1550 FT, THENCE S 81 DEG 0 MIN W 635 FT TO PT OF BEG. (CONTG 15.09 ACS) (#150131 373-184) (#193730 586-763) (T/SALE #218178 708-224) (REDEMPT #221157 721-275A) Cert#7103 4266 4990 0583 6504

Tax Notice#: 601050200; HOUSSIERE, CHARLES R, III HOUSSIERE, DURANT & HOUSSIERE, 1990 POST OAK BLVD., STE 800, HOUSTON, TX 77056

TAXES: 30.75 WITH INTER-EST AND COST TO BE ADDED.

* TOTAL ACRES: 1.20 ACS UND 1/2 INT IN & TO THE FOLL: UND 8.32330% INT IN THE FOLL: N 30 ACS OF LOT 7 OF SEC 43 T12S R9W (#72864) (#258868 891-653 ACT OF DIS-TRIBUTION) Cert#7103 4266 4990 0583 6528

Tax Notice#: 601050890; HURD, LILLIAN JORDAN, 13 CLUB RD, JACKSONVILLE, AR 72076-2601

TAXES: 1.73 WITH INTER-EST AND COST TO BE ADDED.

* TOTAL ACRES: .3764 ACS. **THE FOLLOWING PROPER-

NIE & MELAINIE LITTLE) (#297022 CASH DEED FROM BETTY A HUBER, JEANNE M COMEAUX, LOUISE C COMEAUX, LOUISE C LANDRY, NANCY N LANDRY, CATHERINE A LANDRY, LOUIS LANDRY & RONALD J LANDRY TO CRAIG E VIN-CENT). (#297023 CASH DEED FROM BETTY A HUBER, COMEAUX, JEANNE \mathbf{M} LOUISE C LANDRY, NANCY M LANDRY, CATHERINE A LANDRY, LOUISE J LANDRY & RONALD J LANDRY TO CRAIG E VINCENT) Cert#7103 4266 4990 0583 6580

Notice#: 601066450; MITCHELL, JOHN WESLEY, 715 FM 1959 #305, HOUSTON, TX 77034

TAXES: 597.63 WITH INTER-EST AND COST TO BE ADDED. UND 1/2 INT IN THE FOLL: LOT 27 CHANNELVIEW HAR-BOR SUB PART 1 (A SUB IN E/2 OF E 79.91 ACS OF IRR SEC 40 T12S R10W AS PER PLAT #246979). (#248315 848-604 J & J DEVALL TO F TUCKER, JR) (#277296 954-709 COMMUNITY PROPERTY SETTLEMENT BETWEEN MARIE O TUCKER & FREDERICK TUCKER JR) (#294999 CASH SALE FROM FREDERICK TUCKER JR TO JOHN WESLEY MITCHELL 1/2 & DONALD ALAN BENNETT 1/2) Cert#7103 4266 4990 0583 6627

Tax Notice#: 601073700; PAR-SONS, INA L % DON A PAR-SONS, 4706 TILSON LANE, HOUSTON, TX 77041

TAXES: 85.41 WITH INTER-EST AND COST TO BE ADDED.

W/2 LOT 15 OF E 50 ACS SEC 50 T12S R10W (#193508 585-(#234928 749) 787-242)Cert#7103 4266 4990 0583 6665 Tax Notice#: 601077000; FISTERER, CHARLENE, **PFISTERER, CHARLENE**, 13157 BAY MEADOW AVE,

CHINO, CA 91710 TAXÉS: 17.09 WITH INTER-

EST AND COST TO BE ADDED. * TOTAL ACRES: 5.25 ACS UND 17/336 INT IN & TO THE FOLL: W/2SW/4 SEC 27; E 10 ACS OFF LOT 6 SEC 22; 5 ACS SIT IN N END OF LOT 5 GRIF-FITH SUB OF NE/4SW/4 SEC 27: S 3-2/7 ACS OF LOT 7 OF W T GRIFFITH SUB OF NE/4SW/4 SEC 27 LESS 11-1/7 ACS OFF N SIDE OR END OF NW/4SW/4 SEC 27; ALL LOT 6 OF WM T GRIFFITH SUB OF NE/4SW/4 & NW/4SE/4 SEC 27 T12S R10W. (#140601 332-433) (#216913 704-1089) Cert#7103 4266 4990 0583 6696

Notice#: 601087600; **ROUNTREE, RICHARD J EST** % CHRISTIAN ROUNTREE.

TAXES: 5.094.67WITH INTEREST AND COST TO BE ADDED.

WAKEFIELD 689C RDCert#7103 4266 4990 0578 0821 Tax Notice#: 1300027800;

REC MARINE INC, 19101 OIL CENTER BLVD, HOUSTON, TX 77073

TAXES: 33,792.89 WITH INTEREST AND COST TO BE ADDED.

M/V TRINITY SEAL Cert#7103 4266 4990 0578 0883 Tax Notice#: 1300030550; SIEMENS FINANCIAL INC,

170 WOOD AVE SOUTH, ISELIN, NJ 08830 TAXES: 7,047.17 WITH INTEREST AND COST TO BE

ADDED. BARGE OR 5325 Cert#7103 4266 4990 0578 0913

Tax Notice#: 1300031000; SOUTHERN STATES OFF-SHORE INC, 19101 OIL CEN-TER BLVD WEST, HOUSTON, TX 77073

36.304.87 WITH TAXES: INTEREST AND COST TO BE ADDED.

M/V SOUTHERN DANCER Cert#7103 4266 4990 0578 0920 Tax Notice#: 1300031200: STANCO BOAT RENTAL LTD, EAST BRAZOS. 1201FREEPORT, TX 77541 TAXES: 12,163.32 WITH

INTEREST AND COST TO BE ADDED. M/V STANCO EXPLORER

Cert#7103 4266 4990 0578 0944 Tax Notice#: 1400001145; DFS FUNDING LP PPT TAX DEPT, P O BOX 80889, AUSTIN, TX 78708-0889

TAXES: 23.44 WITH INTER-EST AND COST TO BE ADDED. LEASED EQUIPMENT LOC @ THE FOLL IN BELL CITY, LA: DINAH LANDRY - 191 LEBOEUF RD Cert#7103 4266 4990 0578 0975

Tax Notice#: 1500007945: PETROLEUM CAPITAL L C **JIM RENFRO**, P O BOX 796245,

DALLAS, TX 75379 TAXES: 14,070.88 WITH INTEREST AND COST TO BE ADDED.

CAMERON MEADOWS FIELD - SEC 22 T14S R13W: 14 OIL WELLS; 1 GAS WELL; 1 SWD WELL #146394 -CAMERON MEADOWS #2 #146396 - CAMERON MEAD-#146394 OWS #5 #147197 - CAMERON MEADOWS #8 #147664 -CAMERON MEADOWS #9 #148680 - CAMERON MEAD-OWS #6 #148681 - CAMERON MEADOWS #12 #150555 -CAMERON MEADOWS #151387 - CAMERON MEAD-OWS #18 #151931 - CAMERON MEADOWS #25 #152335 -

NOTICE MORTGAGE CREDITORS

In conformity with Section 63 of Act of 1888, notice is hereby given to all parties holding mortgages upon real estate, located in the Parish of Cameron, State of Louisiana, on which the taxes for the year 2007 have not been paid, that I will be in the sale of the same at the courthouse door in which the Civil Court is held on, Wednesday, May 7, 2008

and that a number of pieces of said property so delinquent are now being advertised by posting in conformity with the law preparatory to such sale. The attention of all mortgage creditors is especially called to these advertisements to tax sale and they are warned to take such steps to the sale as may be necessary to protect their interests.

/s/ Theos Duhon THEOS DUHON, SHERIFF AND

EX-OFFICIO TAX COLLECTOR WITNESSES: /s/ Belinda Dockins BELINDA DOCKINS /s/ Carla S. Richard CARLA S. RICHARD

SHERIFF'S OFFICE CAMERON, LOUISIANA In pursuance to law, I did advertise and make the following publication by advertising from the 3rd day of April, 2008 to the date of sale, the within notice of sale in the following as follows,

to-wit: THE CAMERON PARISH PILOT, official journal Cameron Parish, Louisiana. of

/s/ Theos Duhon THEOS DUHON, SHERIFF AND

EX-OFFICIO TAX COLLECTOR Cameron, Cameron Parish, Louisana

WITNESSES: /s/ Belinda Dockins **BELINDA DOCKINS** /s/ Carla S. Richard CARLA S. RICHARD

FILED:March 31, 2008 /s/ Carl E. Broussard

CARL E. BROUSSARD CLERK OF COURT CAMERON PARISH, LOUISIANA

Run: Apr. 3 & May 1 (A 10)

NOTICE MEETING TO BE HELD AT CAMERON COURTROOM CAMERON PARISH POLICE JURY AGENDA April 7, 2008 5:00 P.M. 1. Call to Order

2. Pledge of Allegiance/Prayer 3. Reading of Minutes

4. Approval for Additions to Agenda

Cameron Parish, LA. (080408)

Gulfport Energy c. Corporation - Hackberry, Sections 34,35, & 36, T11S, R11W, (proposed wave dampening terraces for mitigation under P20071608), Cameron Parish, LA. (080410)

7. Jeff Davis Electric - Mike Heinen

8. Appointments:

a. Ambulance District No. 2 -Recia Boudreaux - Edmond Trahan

b. Fire Dist. #15 - Scott Weekly, Leo Thevis - resigned; two additional openings

c. Ambulance Dist. #2 -Charlene Babineaux - term expired

d. Creole Nature Trail Scenic Byway District Board

9. Acceptance of Bids:

a. East Annex

10. Advertise for Bids: a. Sale of Surplus Equipment

Library

b. Sale of Surplus Equipment - Road & Bridge Equipment

c. Repairs to Livestock Pavilion/Demolition & Clean Up

11. <u>Plan Change</u>: a. Project 2006-14 - Parish

Road #217 - Underrun

b. Project 2007-14 - Muria Fire Station - to include 4 space heaters, 1 exhaust fan - Overrun 12. President Authority to

<u>Sign</u>: a. Lease - Solid Waste - Lowry

Lacassine Company b. Cooperative Endeavor

Agreement - Communications District - 911 Coordinator

c. Grant Application - AFG -Cameron Fire Dist. #1 - Ladder Truck

Promulgate Election 13.Results - Fire Dist. #7

14. Recreation District No. 5 -**Clarify Boundaries**

15. Ratify Calling of Election -Recreation Dist. #5

16. Intention to Abandon:

a. Parish Rd. #3150 Cameron

17. Amend Dog Ordinance

18. Amend Building Code

Ordinance 19. Amend Alcoholic Beverage

Ordinance 20. Advertise Amendment to

Dog Ordinance

21. Capital Improvements Program (3-yr) - Road & Bridge 22. Designation of Records

Management Officer

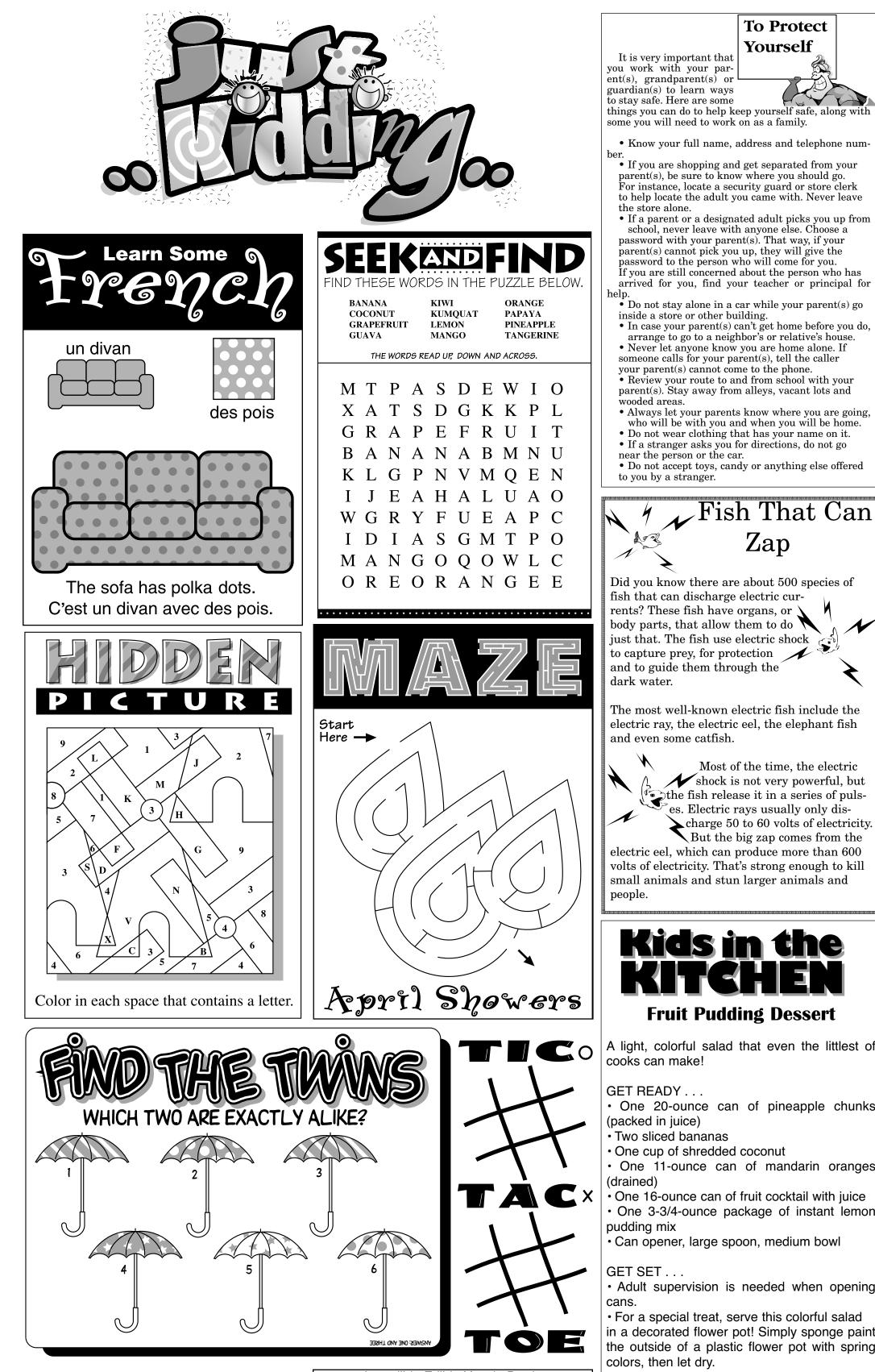
Projects 23. CIAP Engineering/Permitting

24. Limestone Request South Cameron Memorial Hospital

25. Hiring of Replacement Road Crewman - Hackberry

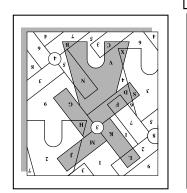
26. Pay March 2008 Bills 27. Staff Report:

Run: Apr. 3 (A 13)









Incredible Edible Veggie Bowls

Prep time: about 10 minutes 1 green, yellow, or red pepper, washed

1 bunch of celery, washed

O K E O K V N C E E

X V L Z D C K K b F

MTPADEWIO

signous [11dy

 \mathbf{T}

IDIIV R

M C K L L N E V

1 carrot, washed and peeled your favorite salad dressing

Utensils: knife (You'll need help from your adult assistant.) cutting board

Directions: Cut the pepper in half (from side to side). Clean out the seeds and gunk from the inside. Now you have two pieces. One will be your pepper-shaped bowl. Cut the other half of the pepper into skinny slices. Cut the carrot into skinny sticks about 4" long. Cut celery into skinny sticks so each one is about 4" long. Put a little salad dressing in the bottom of your pepper bowl. Put celery sticks, carrot sticks, and pepper slices into the pepper bowl.

Now you've got a portable veggie treat! You can pull out the veggies and eat them with a little dressing. Then when you're finished with the veggies, it's time to eat the bowl! Serves: 1

Nutritional analysis (per serving): 93 calories;3 g protein;1 g fat;22 g carbohydrate;4 g fiber;0 mg cholesterol;98 mg sodium;71 mg calci um;0.7 mg iron. (Note: Nutritional analysis may vary depending on ingredient brands used.)

A light, colorful salad that even the littlest of

· One 20-ounce can of pineapple chunks

• One 11-ounce can of mandarin oranges

• One 16-ounce can of fruit cocktail with juice • One 3-3/4-ounce package of instant lemon

Adult supervision is needed when opening

• For a special treat, serve this colorful salad in a decorated flower pot! Simply sponge paint the outside of a plastic flower pot with spring

GO!

Mix the pineapple chunks and juice with bananas, oranges, fruit cocktail and juice and coconut. Stirring slowly, sprinkle pudding mix into fruit mixture. Let stand five minutes. Pudding will set in fruit juice. Makes six 1/2- cup servings.

Reprinted with permission from Today's Tips for Easy Living by Dian Thomas.

"The time is always right to do what is right." - Martin Luther King Jr.

"There are no mistakes or failures, only lessons." - Dennis Waitley

Page 12, The Cameron Parish Pilot, Cameron, La., April 3, 2008



THE CAMERON Jetty Pier on the ship channel is still closed due to damage in Hurricane Rita, but fishermen are making good use of the rocks along the channel (Photo by Cyndi Sellers.) to get in some good fishing.



DEMOLITION IS under way at the Cameron Recreation Center. The remains of the pool are seen. The building is already gone, as are the tennis courts. (Photo by Cyndi Sellers.)



THE PARISH BARN and livestock arena, between Cameron and Creole, remain derelict since the storm, but plans are being made to renovate the structures. Many parish livestock shows were held in this building near Cameron, providing valuable (Photo by Cyndi Sellers.) experience for parish youngsters.



THIS FENCE on Rutherford Beach Recreation Area, leased by the parish from the State of Louisiana, is the subject of legal action by the parish.





MYRNA LEGER, the latest recipient of a new house built by Mennonite Disaster Services, received a quilted wall hanging for her new home from MDS project manager Carl Duby as her home was dedicated March 27 at Johnson Bayou. (Photo by Cyndi Sellers.)

Last MDS built home dedicated March 27

By CYNDI SELLERS Mennonite

Apartments. But all will leave with fond memories of Disaster Cameron Parish people and



GARRETT AND TRISTAN Trahan, eight and elevenyear-old sons of Don and April Trahan of Johnson Bayou, are shown with the wild turkeys they recently killed on the Long Bel lease in Reeves during a youth weekend hunt. Garrett's turkey had a ten-inch beard and Tristan's turkey had an eight-inch beard. (Photo submitted by Loretta Trahan, grandmother.)

Now you know: Louisiana law requires motorists to buckle up

Louisiana has what is called a "primary enforceup according to state law. The fine for a first offense safety-belt violation is \$25.

All other children up to All other children up to anyone needing help in teacher and are open only to age 13 must wear safety preparing for the ACT those who have completed belts while the vehicle is in Assessment. Registration for high school. For further called a primary emotor ment" safety belt law. That means that an officer can pull you over and issue a in this for preparing to the the terms of a webicle children are always safer in the terms of a webicle is in the terms of a webicle the terms of a webicle is in the terms of a webicle the terms of a webicle is in terms of a webicle is in the terms of a webicle is in terms of a webic the rear seat of a vehicle. The Louisiana Highway Safety Commission advises 10:30 a.m. each Friday all motorists to buckle up. Your chances of surviving a crash are improved by 45 percent if you are wearing



PICTURED ARE MEMBERS of the Cameron Parish 4-H Envirothon team working with Dr. Billy Delany, assistant professor of Wildlife Management at McNeese State University, to prepare for an upcoming competition on April 12 in Lafayette against other teams from around the state. Competition topics include forestry, wildlife management, energy, and environmental current events. Members of the Cameron Parish team are Mikalee Mooney, Molly Alexander, Javen Little, Katelyn Horn, and Shelby Wolfe.

ACT Prep class offered

The Cameron Community Action Agency will be holding free ACT Prep classes for through Friday, April 25 Classes will begin at

beginning May 2, and ending on Friday, June 6. Classes are taught by a certified


Services dedicated its last a strong sense of accomplishhouse in Cameron Parish on ment. Thursday, March 27. Myrna Leger, of Johnson Bayou received the keys to her new home, built entirely by vol- Hurricane Rita. Building is unteers. An group of part of the Mennonite Canadian RV-ers worked on Church philosophy, their the house for two months, getting to know her and the need. To be sure, Cameron Johnson Bayou area very Parish will never forget them well.

The project was coordinated through several agencies, including Cameron Community Action, Cameron Council on Aging, and FaithShare, AmeriCorps.

Julie Burleigh, AmeriCorps coordinator, said that at first Leger was leery of the offer to build her a house. She was to pay for the materials, and wasn't sure about writing the check. But after thoroughly investigating the people involved, she did, still a little nervous. But she was all smiles and laughter at the dedication.

MDS also dedicated a house renovation in Johnson Bayou for Archie Berwick on Thursday. The highly efficient MDS team was able to help several more families than originally planned, including remodeling a mobile home for Velma Mock in Cameron, and building porches and roofs for several others.

All the volunteers have gone back home now, to Canada, Pennsylvania, Ohio, Illinois, and other northern climes. Only the project managers remain to close out the base camp at the for-Cameron Place mer



All told, Mennonite volunteers have built 10 homes in Cameron Parish since way of helping others in and will always be grateful.

A book, "The Hammer Rings Hope," which details the work of MDS, has been donated to the Cameron Parish Library for anyone who wants to know more about this ministry. Each new homeowner also received a copy.

State law requires drivers and front-seat passengers to buckle up while a vehicle is in motion. Kids under one year of age and weighing up to 20 pounds must be secured in a rear-facing safety seat. Kids ages 1 to 4 and weighing 20 to 40 pounds must be secured in a frontfacing safety seat. Kids ages 4 to 6 and weighing up to 60 pounds must be secured in a front-facing booster seat and safety belt.

Brian McFarlain

Financial Consultant



information call Lana Miller at 598-5158 or come by the CCAA office located next to the Grand Lake fire station.



We Were in the Market for a New Financial Consultant. We Picked a Winner.

Mallard Investments is proud to welcome Brian McFarlain as a Financial Consultant. Brian entered the financial field seven years ago, and is a registered investment advisor. With his wealth of experience in working directly with people on the things that matter most, Brian is a valuable asset to the Mallard Investment team.

For more information or to schedule a consultation with Brian, call him today at (337) 312-7042.



A Subsidiary of Cameron State Bank

4440 Nelson Road • (337) 312-7042

Securities are offered by, and Investment Consultants are registered with UVEST Financial Services, member FINRA/SIPC. UVEST and Mallard Investments are independent entities Not Bank Guaranteed

Not FDIC Insured

May Lose Value