Delinquent tax list published

The Cameron Parish

"Cameron .. The Great Outdoors Parish"

PAT HOWERTON, Grand Lake-Sweet Lake school board

member, and Jim Paul Dupont made a presentation to the Grand

Lake - Sweet Lake Action Alliance Group on the proposed plans

for new buildings at Grand Lake High School. A 4.4 million dol-

lar improvement bond issue will be voted on in the district on

May 4. Public information meetings are set for April 18 and 25 at

ballot on May 4th

Absentee voting for the May and acquire fire protection

equipment.

Fire Protection District 9

(Grand Chenier, East Creole,

Creole area)--to levy 2.54 mill

tax for ten years to maintain the

district's fire protection facilities

and pay the cost of obtaining

water for fire protection includ-

ing charges for fire hydrant

rentals and service.

information.

Aid offered

with cooling

Anyone wishing to make an application for aid with high

home cooling bills can call the

Cameron Council on Aging at 775-5145 in Cameron or 598-

5158 in Grand Lake for more

incorrect in the last week's arti-

The telephone number was

5 Propositions on

6:30 p.m.at the Grand Lake High School Gym.

4 election in Cameron Parish

will be held April 22-27 in the

Registrar of Voters office in the

to 4:30 p.m., Monday-Friday

and 8 a.m. to noon on Saturday.

(Cameron Area)--5.28 mill tax

for 10 years to operate the dis-

Lake-Sweet Lake area)--issue

20-year general obligation

bonds in the amount of

\$4,400,000 for school improve-

ments, equipment and construc-

Recreation District 6 (Cameron area)--levy 6.93 mill

property tax for 10 years to

operate the district's recreation

(Klondike area)--levy a 8 mill

tax for ten years to maintain the

district's fire protection facilities

Fire Protection District 15

trict's water system.

Voting will be from 8:30 a.m.

Propositions on the ballot

School District 4 (Grand

Waterworks District 1

basement of the courthouse.

A list of all property in Cameron Parish on which the 2001 taxes have not been paid can be found elsewhere in this issue of the Pilot.

The notice, published by the Cameron Parish Sheriff's Dept., states that if the taxes are not paid by Wednesday, May 15 the property will be sold for taxes at a public sale at 11 a.m. at the courthouse

In addition to the taxes owed, interest since Jan. 1 and advertising cost will be added to the tax collectible.

Taxes can be paid at the tax office on the main floor of the Cameron courthouse.

Man arrested on warrant from Cameron

(AMERICAN PRESS)

Calcasieu Sheriff's deputies arrested a local man Friday for an outstanding warrant in Cameron Parish. The man they arrested is also wanted locally for kidnapping a 14-year-old boy and raping him in Calcasieu

Deputies arrested Scott Mueschke, 40, 2436 Heron Road, Holly Beach, and booked him into the Calcasieu Correctional Center.

Mueschke was arrested on an outstanding warrant in Cameron parish for contributing to the delinquency of a juvenile.

He was taken back to
Cameron Parish and booked

into jail there. Late Friday night, Calcasieu Sheriff's detectives obtained a warrant for Mueschke's arrest,

charging him with second degree kidnapping and forcible

The kidnapping and rape occurred in Calcasieu Parish on Thursday.

Detective Ramby Cormier said Sheriff's deputies got a call Friday afternoon about the kid-

When deputies responded, they learned from the 14-yearold victim that he was abducted and raped by Mueschke.

The boy was able to escape from Mueschke on Friday.

April is National Cancer Control Month -

Women over 40 should have a yearly mammogram. Men over 50 should have a yearly PSA test.



SHOWN ABOVEon the steps of the Capitol in Baton Rouge were Cameron Parish support personnel and bus operators who attended a rally in Baton Rouge on April 3 in support of a state

Bus drivers go to Baton Rouge

Approximately 50 Cameron parish school support personnel and bus operators attended a rally in support of state pay raises on Wednesday, April 3 at the state capitol in Baton Rouge.

Dorothy LaBove, president of the Cameron Parish Bus Operators Association, said a number of representatives came out on the capitol steps and spoke in support of pay raises which they said were long over-

LaBove thanked Ron Vining, parish supervisor of transportation, and Superintendent Judy Jones for arranging for two buses to take the group to Baton Persons making the trip from Cameron Parish were:

Hackberry - Jo Arceneaux; Angela Busby; Linda Carroll; Evelyn Constance; Dorothy LaBove; Mae Doris Little; Sandra Mire; Margaret Shove; Anita Trahan.

Johnson Bayou - Lawana Welch; Mary K. Savoie; Julie Billiot; Judy Harrington; Larry Jinks; Shannon Jinks; Margaret Saltzman; Connie Trahan; Juanita Trahan.

Cameron Elementary -Shirley Bonsall; Deann LaBove; Glenda McClelland.

Grand Lake - Delores Aguillard; Frances Bellard; Genny Broussard; Ruthie Cox; Janice Crador; Christine Gothreaux; Carol Granger; Tammy Guidry; Debbie Nunez; Sandy Reon; Ida Whetstone; Elaine Young.

South Cameron Elementary Melasey Baccigalopi; Carolyn Benoit; Quida Boudreaux; Margaret Boudreaux; Dora Dyson; Ella Mae Little; Barbara Portie; Gail Shay; Allie Mae Theriot.

South Cameron High - Pat Duhon; Ina Gaspard; Tammy LaBove; Margaret Little; Tammy Little; Diane Oliver; Sandra Reed.

Phillip Bell went from the central office.

Library open house to be Mon., April 15

April 11, 2002

Vol. 46--No. 15

Cameron, La. 70631

The Cameron Parish Library will hold an open house at 2 p.m., Monday, April 15 at the library. The public is invited to

Quilts and handicrafts made by the Crafty Ladies of the Methodist Church and wood carvings by Robert Schwark will

be on display.

Jerry Wise, who with his wife Joy, founded the Cameron Parish Pilot in 1956 will relate the history of the paper, now in its 46th year of operation.

Wise was born in Leesville and grew up on a cotton farm in Natchitoches Parish. He graduated from Northwestern State University in 1949 and worked for several years for newspapers in New Iberia, Lake Charles, Shreveport and Sulphur before starting the Pilot.

The Wises also established the Westlake News, which they later sold. They bought the DeQuincy News in 1956 which they have published ever since along with the Cameron Pilot.

Children to be given free eye screening

The Cameron Lions Club will host a sight screening program for children ages 0-3 years old free of charge at the Cameron Council on Aging Senior Center, 723 Marshall street in Cameron on April 22. The event will be held at 9:30 a.m. to 12 noon.

Please call the COA at 775-5668 to add your child's name to the list. This screening allows doctors the opportunity to detect eye problems early in a child's life. The screening only takes a few minutes. It is a simple photograph that is taken and submitted to an optometrist.

For more information call Dinah Landry at 775-5655 or Tina Wolfe at 775-5145.

Softball registration set April 16

Softball registration will be held Tuesday, Apr. 16 at the Cameron Rec/plex at 5:30 p.m.

All divisions of boys slow-pitch and girls fast and slowpitch will be registered.

Divisions are T-ball, Coach Pitch, 10 & under, 12 & under, 14 & under, 16 & under, 18 &

Contact: Anne Henry 775-5721 or Robin Roberts 775-5041 for more information.

A coach or representative for each team must attend. permission slips for registration can be obtained at your child's school, or at the Cameron Rec/Plex.

to School Board School District 4, the Grand Chenier-Creole area, now has a new school board member, Dorothy Theriot who was elected

Theriot elected

in a special election last Saturday.

Theriot, of Grand Chenier, received 216 votes or 52.8 percent to 193 votes or 47.2 percent for Sheila Conner of Creole.

Theriot, who will take her seat on the school board at the monthly meeting at 3 p.m., Monday, will complete the term of Bill Morris who was recalled by voters in October.

Theriot was one of the persons who sought to have Morris recalled asserting that he hadn't tried hard enough to keep the Grand Chenier Elementary School open.

(The school was consolidated with the South Cameron Elementary School September.)

Theriot was employed by the U. S. Postal Service for 30 years and served as postmaster in Creole, Grand Chenier and Cameron before her retirement.

Clarence Vidrine was served as the interim board member since the recall election. He did Dorothy not seek the post.

Bill OKed to merge 2 districts

By JIM BEAM American Press

The Louisiana House has given final legislative approval to a Senate bill affecting Cameron Parish.

The House voted 105-0 for a bill by Sen. Jerry Theunissen, R-Jennings, that merges Cameron parish Waterworks District 1 and Cameron Parish Sewerage District 1. The senate earlier gave the merger its unanimous approval.

Both existing boards serve the same residents. The new board will become the Cameron Parish Water and Wastewater Board for District 1.

Theunissen said existing taxes levied by the two boards will be eliminated and replaced with a smaller tax. He said savings realized by merger of the two boards will result in lower costs of maintenance and opera-

F. Bureau sets annual meeting

The Cameron Parish Farm Bureau will hold it's annual meeting on Sunday, May 5, at 4 p.m. at the Creole Knights of Columbus Hall. A meal will be served with a charge of \$3 for member and one guest. Deadline for registration is April

The farm bureau queens contest will be held during the annual meeting. Any girl between the ages of 16 and 19, and whose parents are farm bureau members may enter.

The 2001 queen will receive \$500 college scholarship and trip to New Orleans June 27-30

to compete for the state title. For more information contact the farm bureau office at 542-4807. Deadline for entries are April 24.



Dorothy Theriot

Theriot to be sworn in Monday

Theriot, newly elected school board member from District 4, will receive her oath of office preceding the Cameron Parish's School Board's agenda meeting

at 3 p.m., Monday, April 15.

At the regular meeting which will follow at 4 p.m. the board will consider accepting the low bid for a special education classroom at Grand Lake High School.

Special recognition will be given students who won at the district rally, Eagle Scout Glenn Trahan, 4-H Clubs, student councils and others.

The board will also receive a revision to the Student Code of Conduct that will add cameras to items not permitted in classrooms, which presently includes radios, TVs, tape recorders and electronic games.

Several appointments will be made by the board, including the assistant principal at South Cameron High School.

Dinner will benefit rodeo arena Sunday

Barbecue brisket or chicken dinners will be sold for \$5 Sunday, April 14 at the K. C. Hall in Creole to raise funds to repair and maintain the Cameron Rodeo Arena. Serving will be from 9 a.m. to 1 p.m.

A silent auction will be held with the high bidders announced at 1 p.m. Items will be delivered to bidders not present.

The benefit is sponsored by the Cameron parish Riders Club. For more information call Brandon Hebert at 538-2473 or

Open House set

In observance of National Community Action Month the Cameron Community Action Agency will hold an open house Tuesday, May 21 at 2 p.m. at the Agency's offices at 723 Marshall St. in Cameron. The entire community is invited.

Contact the Cameron agency at 775-5145 for more informa-

H'berry Ramblers to be honored

(Southwest Daily News)

For nearly seven decades, the Hackberry Ramblers have played a toe-tapping blend of Cajun music and western swing, with a dash of Gulf Coast "swamp pop," classic country, rock 'n' roll, and rhythm and blues.

In recent years the band has performed all over America and this summer the band will debut in Europe. But hometown appearances in Lake Charles are rare. So don't miss the Hackberry Ramblers Friday, April 12, at McNeese State University.

The Grammy-nominated band will perform at 7:30 p.m. in Bulber Auditorium, not Parra Ballroom as originally scheduled, as part of the 2002 McNeese Banners Series. Tickets are \$7 for adults, \$3 for students and free to MSU students and are available at the McNeese Bookstore, McNeese Connection and at the door.

Then at 7:30 p.m. Saturday, April 13, the Hackberry Ramblers will be back at McNeese for a free

Ballroom. Directed by documentary filmmaker John Whitehead of Saint Paul, Minn., "Make 'Em Dance!" covers the Hackberry Ramblers' long, distinguished and still on-going career.

Whitehead will attend the screening and discuss the film. He'll stay in town a few days to do more filming on the project, which is a work-in-progress.

He has already filmed the Ramblers in and around Lake Charles, as well as at the Grand Ole Opry, the New Orleans Jazz & Heritage Festival, the House of Blues and the Liberty Theater in Eunice. (Incidentally, Whitehead is seeking old photos and/or home movies of the Hackberry Ramblers for use in "Make 'Em Dance!" Readers who know of such material are asked to call 477-0655 or 598-2338, in Lake Charles.)

One of the most powerful scenes in "Make 'Em Dance!" was shot in Hackberry when Luderin Darbone and Edwin Duhon, the band's co-founders, visited the very spot where they formed the "sneak preview" screening of band back in 1933. In those early "Make 'Em Dance!" in Parra days, the Hackberry Ramblers band back in 1933. In those early

were an all-acoustic string band. Darbone played fiddle while Duhon played guitar. Darbone and Duhon have used

different instruments employed many musicians since then. Some of the notable members from years past include Floyd Rainwater, Lonnie Rainwater, Joe Werner, Crawford Vincent, Lennis Sonnier and Grover Heard, among

Besides filling dance floors, Darbone and Duhon brought two important innovations to south Louisiana music. They were the first to blend Cajun music, sung in French, with Anglo-American country songs sung in English.

Before the Hackberry Ramblers came along, the two musical traditions were completely separate.

The Hackberry Ramblers were also the first band to introduce electronic amplification to local dance halls. Many of these rural places had no electricity, so Darbone powered his Sears-Roebuck "public address system" from the idling engine of his car.



REPRESENTING THE Southwest Louisiana Lions Clubs at a zone meeting held at the Maplewood-Hollywood Club were Kim Raymond, Mid City; Matt Knighting, Vinton; Billy Roy Thompson, Starks; Maurice Marshall, Lake Charles Evening; Jack Trouard, Carlyss; Dinah Landry, Cameron; Bill Bookout, Sulphur; Wilmer Dugas, Sulphur; and Bob Brinkline, Maplewood.



PICTURED ABOVE, from left, were: Assistant D.A. Cecil Sanner, Kristin Junod-Rape Crisis Counselor, Bonnie Hines Palombo-Director of Rape Crisis Center, and William Daigle, Director of Victim Assistance Program. Angela Jouett, Cameron Outreach Cooridinator also attended the open house.

The CAMERON PARISH PILOT USPS 086980 Telephones: 786-8131 or 786-8004

Jerry and Joy Wise, Editors & Publishers; Jeffra Wise DeViney, Advertising Manager; Shirley Johnso roduction Manager; Wendi Burnett, News and Classifieds; Bunnie Peloquin, Annette Brown, and Julie

The Cameron Parish Pilot, P.O. Drawer 1486, Cameron, La. 70631-8998. Published Weekly. Entered as periodical mail at Cameron, Louisiana and Lake Charles, Louisiana Post Office, Periodical Postage paid.

We little knew that morning that God was going to

In life we loved you dearly, in death we do the

It broke our hearts to lose you, you did not go

You left us peaceful memories, your love is still our

guide and though we cannot see you, you are always

Our family chain is broken and nothing seems the

Love, Diane, Derrik Armentor

Austin Pearce and Family

same, but as God calls us one by one, the chain will

alone, for part of us went with you the day God

POSTMASTER; Send address changes to: The Cameron Parish Pilot, P.O. Box 995 DeQuincy, La. 70633.

Subscription Rates: \$16.30 a year (tax included) in Cameron & Calcasieu Parishes 16.64 elsewhere in La., \$26.00 elsewhere in USA

In Loving Memory

KENNETH

ARMENTOR

April 14, 2001

called you home.

link again.

Rape Crisis center has

The Rape Crisis Center, a branch of the Calcasieu-Women's Shelter, recently held an Open House to showcase it's new facilities on 10th Street in L.C.. The Open House was held in conjuction with the kickoff announcement of APRIL being Sexual Assault Awareness Month.

Attending the Open House from Cameron Parish were Assistant District Attorney Cecil R. Sanner, William J. Daigle-Director of the Victim Assistance Program, and Angela Jouett-Outreach Coordinater for Cameron Parish.

For more information on the Rape Crisis Center or Sexual Assualts please call 1-800-223-

Funerals

MRS. CONSTANCE C. SIMS

Funeral services for Mrs. Constance C. Sims, 73, of Lake Charles will be held at 10 a.m., Friday, April 12 in University Methodist Church in Lake Charles.

The Rev. Mike McLaurin will officiate and burial will be in the McCall Cemetery in Grand Chenier, under the direction of Hixson Funeral Home.

A native of Grand Chenier, Mrs. Sims died Monday, April 8, 2002 at her home.

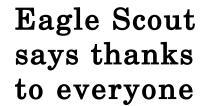
She lived in lake Charles for 54 years. Was a member of University United Methodist Church, the Chancel Church Choir, UnitedMethodist Louisiana Choral Women, Foundation.

She had her Masters Degree and taught for the Calcasieu Parish School Board and retired from Nelson Elementary School.

Survivors include two sons, Lael Sims, Lake Charles and Gerald Sims, Champayne, Ill.; one daughter, Sheila Sims Peavey, Edgerly; one foster sister, Ruby Danforth, Dallas, Tex.; five grandchildren and one great-grandchild.



open house



Grand Lake

Achievement Day will be held at

Grand Lake School, Saturday,

Apr. 13. The Jr. Club will sell

Contraband Days 2002 "Trap & Clay Target competition" at the

Lake Charles Gun club. Sunday.

May 5. There will be 4 divisions: Men, Women, Jr. and Sub. Jr. Shotguns will be given to the winner in each division.

Grand Lake 4-H banquet will be held May 11 at the Grand

Lake Firemen Center at 6 p.m.

Each member will bring a home-

Members who attended the workshop following the meeting

were Chiquita Johnson, Lance Beard, Trevor Russell, Kirstyn

Vincent, Amber Trahan, Victoria

Nunez, Rachel Jones, Kallan

Mudd, Taylor Smith, Tasha

Fontenot, Jordan Poole, Levi Stephenson, Britney Picket, and

LaRayne Picou. They worked on

Cover Tips for the next school

year. the next meeting will be

The Jr. club will host the

parish

Cameron

refreshments.

made dessert.

Dear Editor,


I would like to say thank you to many people who helped me to complete my Eagle Scout Project including the Cameron Parish Council on Aging for giving me information on the senior citizens who live in the East Creole area, the senior citizens that allowed me into their mes and supported me in my efforts to complete my project.

Thanks to everyone who sent me money to purchase the smoke alarms and my fellow Boy Scouts, my parents, and my scoutmaster for helping me plan and especially carry out my pro-

ject.
Finally, I would like to thank the Cameron Pilot for their interest in my project and continuous support by publishing articles. Without the help of all of these people, my Eagle Scout Project may never have become a reality.

Joby Richard





Rabies Clinic for dogs and cats will be held Saturday, April 13. The vaccination fee is \$7 and includes tag and certificate. Vaccinations will be given at the following locations: Cameron Hackberry Multipurpose bldg. 3-Multipurpose bldg.-1-2:30 p.m.; 4:30 p.m.

SHOWN WITH ONE of the new Creole Nature Trail Scenic Byway signs that have been put up

in Cameron Parish are, from left: Capt. Sammie Faulk, Cameron Parish Tourist Commission; Rob

The annual Cameron Parish Grand Lake Multipurpose bldg.-1-2:30 p.m.; Johnson Bayou Multipurpose bldg. 1-2:30 p.m.; Creole Multipurpose bldg. 3-4:30 p.m.; Grand Multipurpose bldg. 3-4:30 p.m.;

FINDING HAPPINESS

What things might help us to find Happiness? Healthy lifestyle; Adaptability; Prayer; Perserverance; Interesting Work; Neighbors; Exercise; Simplicity; Sleep.

Jeanne Danielson, Calloway, Minn.

Cameron Pilot

Customer Services

Complete the appropriate section(s) below and mail entire coupon to: CAMERON PILOT, P.O. Box 995, DeQuincy, La. 70633-0995 Allow Two Weeks For Processing.

Change of Address?

If You're Planning A Move, Please Attach Your Newspaper Label Here, Then Print Your Name and Address In The Box Below. Send Early To Ensure Continuous Service.

Easy Renewal

To Renew Your Current Subscription, Please Check The Appropriate Box Below, Then Print Your Name and Address In The Box Below.
☐ Cameron & Calcasieu Parish
Elsewhere In Louisiana & Texas\$16.64
☐ Elsewhere In The United States

Want Advertising Info?

Please Check The Box Below and Print Your Name and Address In The Section Below.

Yes. Please Send Me Advertising Rate Information.

Name and Address

Be Sure To Complete You've Filled In Abov From:	This Section In Addition To e.	o Any of The Sections	
Name			
Address			
City	State	Zip	
Don't Forget To Include Your Payment For Your Subscription.			
7	The Cameron Pilot Makes a	Welcome Gift. And It's	



So Easy To Give. Simply Fill Out The Recipient's Name and Address Below, Then Print Your Name

☐ Cameron & Calcasieu Parish\$16.30 ☐ Elsewhere In Louisiana & Texas \$16.64 ☐ Elsewhere In The United States\$26.00

(For More Than One Gift, Please Attach A Separate Sheet.)

- RABIES CLINIC -


The annual Cameron Parish Rabies Clinic for dogs and cats will be held Saturday, April 13th. The rabies vaccination fee is \$7.00 and includes tag and certificate. Vaccinations will be given at the following locations:

> Grand Lake Multi-Purpose Bldg. 1-2:30 p.m. Johnson Bayou Multi-Purpose Bldg.1-2:30 p.m. Creole Multi-Purpose Bldg.3-4:30 p.m. Grand Chenier Multi-Purpose Bldg.3-4:30 p.m.









MRS. INA ARMENTOR of Creole announces the engagement and forthcoming marriage of her granddaughter, Chantel M. Broussard, to Cody A. Thibodeaux, son of Effrey (Junior) and Jackie Thibodeaux of Holmwood. The wedding is set for Saturday, May 11 at St. Mary of the Lake Catholic Church in Big Lake at 2 p.m. A reception will follow in the church hall. Through this means, friends and relatives are invited to attend.

Hackberry News

By Grace Welch

By GRACE WELCH

Congratulations to the following from St. Peter's Church in Hackberry who made their confirmation Saturday, Apr. 6 at

St. Theresa in Carlyss:
Leah Billedeaux; Megan Broussard; Layne & Marcus Bufford; Melissa East; Lindy Delome; Nicole Fenetz; Aaron Granger; Kristen Gray; Miranda Hicks; Haley Labove; Laura Sargent; Bethany Richard; Paige Sanders; Perry & Ernie Joseph Little.

From Johnson Bayou were: Joshua Barrentine; Jane Benoit; Juanita Cox; Laura Griffith; Brandon and Brina

SCHOLARSHIP

Jake D. Buford, graduating senior from Hackberry High won the 2002 Scholarship from Cameron Communication. He is the son of Lee and Joelyn Buford and plans to major in finance at McNeese. Jake is class president, active in sports, student government and merit award winner. The two year scholarship is given every year for an milk.

associate degree at McNeese and is open to seniors from Hackberry, Johnson Bayou, Grand Lake and Sulphur.

School menus

Lunch menus for the week of Apr. 12 - 18 for all Cameron parish schools are as follows:

Fri., Apr. 12 - Chicken fried steak, mashed potatoes, sweet peas, cinnamon cookie, sliced bread, white sauce.

Mon., Apr. 15 - Barbecue burger, oven fries, baked beans, chocolate cake, chocolate glaze, hamburger bun, catsup.

Tues., Apr. 16 - Chicken fajitas, fixings cup, baked potato, banana split dessert, flour tor-

Wed., Apr. 17 - Stromboli, tator tots, baked beans, pickle wedges, chilled peach slices, cat-

sup.
Thurs., Apr. 18 - Roast beef, fresh fruit cup, green beans, wheat rolls, rice.

All meals are served with

Sales & Service - New & Used W e Service All Makes & Models In Lake Charles Shetler Lincoln - Mercury

478-1720 Or 1-800-460-5461

3201 HWY.

TERMITE SWARMING SEASON IS HERE! We Will Gladly Inspect Your Home or Business

Give Us A Call 478-7826 "Stan — Your Bug Man"

Senior Citizen (**Discount**

PEST CONTROL, Inc. Celebrating 50 Years of Service

President-Owner

Sentricon*




Yes, we print signs!

Check out these prices! 25 plus...\$5.50 50 plus...\$5.00 75 plus...\$4.50 100 plus...\$4.00 The prices shown are for

white corplastic signs Size 18 x 24

One color print on Both sides of signs

*Colored corplastic available Special pricing for large orders give us a call for a quote!



TOTSIE ROBERTS of Prairieville announces the engagement and forthcoming marriage of her daughter, Terri Elizabeth Roberts, to Paul Wayne Batts, son of Wayne Batts of Kingwood, Tex., and Mona Batts of Sweet Lake. The wedding is set for Saturday, May 18 at 1 p.m. at University Methodist Church on the LSU campus in Baton Rouge. Terri is the daughter of the late

Birth told

MARCI NICOLE HACKLER

Misty Romero and Barry Hackler of Creole announce the birth of their daughter, Marci Nicole, Tuesday, March 27, 2002 at Women & Children's Hospital in Lake Charles. She weighed 6

Grandparents are Andy & Diane Oliver of Creole and Vivian Hackler of Dayton, Tenn. Great-grandparents are Lorena "Toupee" Richard of Creole and Andrew Harris of

S. Cameron FBLA busy

Dayton, Tenn.

South Cameron FBLA started the school year with a fundraiser in October selling sportswear. Matt Miller was the top sales person. He received a fleece jacket.

In November, the members donated over 200 can goods to the Council on Aging. In December, the club donated items to swing bed patients of South Cameron Memorial Hospital.

In January, the club donated pennies totaling \$150 to the March of Dines project. In February, the club worked with the student council in raising money to buy new tables for Tarpon Hall.

The following students will attend the state conference in April: Scott Myers, Kesha January, Brandi Doucet, Serena Richard, and Matt Miller.

Brandi Doucet, Reporter

Food to be distributed to seniors

The Cameron Community Action Agency will distribute food for seniors to the surrounding communities.

Cameron, Creole, and Grand Chenier areas - April 18, 1 - 4 p.m. and April 19, 8 - 12 noon (Close for lunch) and 1 - 4 p.m., Cameron Council on Aging

Grand Lake & Sweetlake areas - April 18, 10 - 12 noon, Grand Lake Fireman's Center. Hackberry area - April 18, 10 Hackberry noon,

Remember

BY JERRY WISE

Does any of the Cameron Pilot's readers remember The Cameron Courier, a weekly newspaper that was printed in Lakeside in the 1920s. The editor was L. J. Nunemaker.

Lakeside, which is located south of Lake Arthur just inside the Cameron Parish line, apparently was more thriving 80 years ago than it is today. At that time, much of the travel to and from lower Cameron parish was on the Mermentau River between Lake Arthur and Grand Chenier.

The Pilot has several letters written by Mr. Nunemaker to the Cameron Parish Police Jury asking for their official printing. In one dated Nov. 12, 1921 he wrote:

"To the Honorable Police Jury of Cameron Parish: The Courier has been published for quite a few years (12) and after the death of its founder (Dr. C. J. Edwards) has come under the exclusive control of the Lakeside

"The parish printing has been done by parties outside the parish heretofore. The law, as affirmed by act of July 5, 1910 requires it to be done in the parish and to be paid for at the legal rate of 50 cents per square (100 words) and all of the job work for the police jury, school board, town or city council shall be charged for at the lowest current rates. I hereby present my application for this work and promise to get it out promptly and in good shape. L. J.

Nunemaker." It is not know whether the Lakeside Printing Co., the publishers, and Mr. Nunemaker, editor were awarded the parish printing or not.

If any of our readers remember the old Cameron Courier or Mr. Nunemaker or have a copy of the old paper, we would like to hear from them.

Community Center.

Johnson Bayou & Holly Beach areas, no delivery, will deliver food for seniors with regular commodities on April 25, at

If you have any questions or want to apply for commodities, please contact Darla at 775-5668 or Gail at 598-5158 to make an appointment.

Railroad Festival to be the Courier? held in DeQ. this week

The annual Louisiana Railroad Days Festival will be held Thursday-Saturday, April 11-13, with the following schedule of events:

Thurs, April 11 - 5 p.m., opening celebration - food booths open, carnival rides begin; 5:30 - talent show sponsored by DFSL - Perry Comeaux, disc jockey; 7:30 p.m., Louisiana Railroad Days Festival pageant. Festival closes at 11 p.m.

Fri., April 12 - 1 p.m., carnival rides open, food booths open, arts and craft show opens; 2 p.m., parade line-up at Nichols, bicycle parade line-up at Exxon;

2:30 p.m., bike parade judging at Exxon; 3 p.m., parade begins at Nichols, bicycle parade beings; 3:30, introduction of 2002 Louisiana Railroad Days Festival Queen, Jr. Queen and Parade Marshall, parade and contestposter winners announced; 4-5:15, karaoke;

5:45-9:30, gospel night featuring local talent; 9:45-11, disc jockey Perry Comeaux; festival closes Scavenger hunt daily - get

MR. AND MRS. Danny (Gail) Shay of Creole announce the

engagement and forthcoming marriage of their daughter,

Danielle Tiffany, to Lane Matthew Bonsall, son of Mr. and Mrs.

Elton (Charlotte) Bonsall, Jr. of Creole. The wedding is set for

Saturday, April 27 at Sacred Heart Catholic Church in Creole at

2 p.m. Through this means, friends and relatives are invited to

your team ready. Sat., April 13 - 7-11 a.m., Lions Club street drive; 8-9 a.m., registration domino/chess tourney; 8:30, Cannon Ball 5k run sponsored by Knights of Columbus; 9, carnival rides begin, all booths open, railroad museum opens, model train show, arts and craft show, domino/chess tournament, Fort Polk armor display; 10, Old Timers reunion at city hall; 12, talent show winners, special guest and queens recognized; 12:30, diaper derby; 1-2:15 and 2:30-3:45, Kingfish; 4-5, Five Against One; 5:15-6, parent/child look alike contest; 6:15-7:30, Key West; 8-9:30, country artist Doug Stone; 10-12, street dance.

Activities for children Sat., April 13, Kids Stage in the Park - 10 a.m., preschool; 11 a.m., elementary K-2nd; 12 noon, elementary 3rd-5th.





GROWING TOGETHER

Celebrating 34 Years Of Service!!! 8' HAYCUTTER

Long Agribusiness **Creating New Solutions**

SPECIAL...

We're geared up for spring with a huge inventory of **Tractors, Implements & Hay Equipment**

We work on all makes of tractors

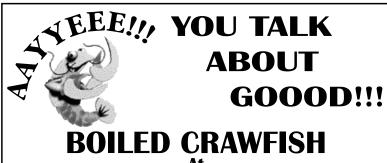
In -house Financing and Special Delivery on Tractors & Bailers

Trade-ins Welcome!!!

Foster Tractor Sales

1024 S. Grand Ave., Hwy 27 South, DeQuincy, LA

(337) 786-2446



CREOLE CRAWDADS

3 1/2 Lbs.(Tax Included) \$11.00 5 1/2 Lbs.(Tax Included) \$18.00

All orders include Corn & Potatoes

OPEN FRIDAY & SATURDAY -- 4 P.M. - 9 P.M. Located off W. Creole Hwy. - 1 Mile West of Signal Light

542-4322

Jonathan (Jon-Jon) & Becky Trahan



WINNERS IN THE Grand Lake Jr. 4-H club Rabbit Cook-off were, from left: first place, Tommy Precht, Paul Gay, and Captain Mark Bertrand, sponsored by Grand Lake Feed and Farm Supply; and third place, Lori Broussard, Lisa Hebert, Coach Shawn Hebert, and Melissa Aguillard, sponsored by Cameron State Bank. Second place was won by Wayne Hebert and Co., sponsored by Grand Lake Feed and Farm Supply.



MS. ANGIE WELDEN'S first grade class dressed up for Camouflage Day at Cameron Elementary School.

South Cameron Sports News

The District Track Meet will be held on April 19th at Basile. The Prom will held on April

20th from 8:00 - 12:00. The Regional Track Meet will be held on April 23rd at

Danceline Tryouts will be held April 22nd - 24th.

BASEBALL

Grand Lake 15; Lacassine **4** - Eric McCombs got the win for the Hornets. Jay Bergeron led Grand Lake on offense going 3-4 with a homerun. McCombs was 2-3. The Hornets improve to 8-8 overall and 5-1 in district.

Hackberry 33; Starks 2 -Brett Stansel and Jody Savoie combined for a no hitter in five innings as the Mustangs hammered the Panthers. Hackberry drew 22 walks in the game.

Top hitters for Hackberry were Jake Buford, 2-3 with 2 homeruns and 3 RBIs; Curtis Welch, 2-3 with a homerun, aouble and 4 RBIs; Wade LaBauve, 3-6 with 5 RBIs; and Blake Murphy, 1-2 with a RBI.

Hackberry improves to 8-2 overall and 2-0 in district.

SOFTBALL

South Cameron 21; East Beauregard 0 - The Lady Tarpons clinched at least a share of the district title when they blanked the Lady Trojans.

employment:

1. Must be 18 Years old.

2. Seasonal Employment.

5. Trial Basis for 2 Weeks.

6. 40 Hour Work Week.

3. Rate of Pay \$6.00 Per Hour. 4. No Comp-time or Over Time.

2. Have Own Transportation.

ARE YOU AGE 50 OR OLDER?

If you cannot work because of illness, injury or physical/mental conditions

and you have been denied Social Security disability benefits, call:

HENRY C. REMM

Former Social Security Judge

ATTORNEY AT LAW

3639 Ambassador Caffery Pkwy. • Lafayette

1-800-550-9805 or (337) 983-0011

CAMERON PARISH WATER AND

SEWER DISTRICT NO. 1

QUALIFICATIONS:

JOB SPECIFICS:

3. Must live in Water and Sewer District.

1. Job begins June 1st and ends August

4. Must have a Valid Drivers License.

7. Job lasts approximately 12 Weeks.

APPLICATION DUE PRIOR TO 4:00 P.M.

ON APRIL 25, 2002

RUN: April 4, 11 & 18 A-15)

Applications are being taken for summer

It took Brittany Mudd and company just innings to complete the game.

Mudd struck out seven of the ten batters she faces. Katie McKoin went 1-1 with a homerun and a RBI. Sabrina Conner had a grand slam. South Cameron improves to 19-3-1 on the year and 8-0 in district.

Grand Lake 19; Lacassine 4 - Cheri Sammis and Shelly Granger pitched for the Lady Hornets. Lauren Courville had a triple, 3 RBIs and scored 3 times. Maggie Garven had a double with 2 RBIs and a run and Tiffany Breaux had a base hit with 3 RBIs. Lacassine pitchers gave up 15 walks.

South Cameron 1; Oberlin $\boldsymbol{0}$ - Nicole Higgins doubled home Santana Connor with 2 outs in the top of the first inning and that was all the Lady Tarpons needed as they improve to 21-3-1 overall and 10-0 in district. Brittany Mudd struck batters to record her 19th win of the year.

Grand Lake 5; Centerville 0 - Cheri Sammis threw her third no-hitter in district play as the Lady Hornets shut out Centerville. With the win Grand Lake improves to 14-7 overall and 7-1 in district and clinches at least a share of the district title.

Top hitters for Grand Lake

Michel Miller's descendents still around

By MURPHY MILLER

What do Ella Mae Miller, better known as "T. Mae" of Booth's Grocery, Martha L. Mhire and Warner Dua Miller have in common? Michel Miller. He is buried on Cow Island, Circle Cemetery. Michel Miller is the 2nd great-grandfather of T. Mae and the 3rd great-grand-father of Martha L. Mhire and Warner Dua Miller.

Michel and wife Hiacinthe LeJeune's first child, born on 1830, was Michel, Jr. He married Mary Elena Broussard in 1849. Michel Miller died in 1864 on Bayou Bouef on his way home to Grand Chenier after serving in the Civil War. Martha Leonor Mhire is a descendent of this family through the marriage of Michel, Jr. and Mary Elena's daughter Uranie Miller.

Uranie married John Thomas Bonsall. Mary Alice Bonsall was the sixth child of Uranie and John T. Bonsall. She married Apolinaire Mhire. Son Horace Pervis Mhire and Rosa Thibodeaux are Martha's parents. Martha married George Homer Miller while a student at USL Lafayette in 1945. George H. Miller is a Pennsylvania Miller and not part of the Louisiana Miller families. George died in 1998. Martha still lives in Pottstown surrounded by some of her children and grandchildren. She has many family members in Cameron parish and visits periodically.

Horace P. Mhire, Martha's father, was one of four descendants born in the house built by Michel "Micheau" Miller, Jr. An active leader in the community, he was a farmer, a cattleman, a carpenter and contractor. He contracted and built the Sacred Heart Catholic Church in Creole, La. He served in the U. S. Coast Guard Patrol during World War II, in the Cameron

Mr. Mhire was elected to the Police Jury, Ward One, in 1940 and remained in office for 32 years, retiring as the Dean of all his predecessors. In 1972, he was cited as a devoted Public Official and a tireless worker for a better Cameron Parish. He was a leader in the proposal to create the Hug, the Coast Highway system in Cameron Parish. It was through Mr. Mhire's leadership and foresight that Louisiana Highway 82 from Grand Chenier to Pecan Island became a reality and part of the State Highway system crossing some of the worst marshland on the Louisiana Gulf Coast.

In 1966, Mr. Mhire coauthored the 1.5 million dollar blacktopping (asphalt surfacing) program in the parish, with an ultimate goal of blacktopping every shell and gravel road in the parish. He also coauthored legislation to pass a hospital tax. The tax provided the revenue for the construction of the hospital in Lower Cameron Parish.

He also led a fight to have a tax millage approved for construction of a Parish Library, which he worked to have built. Horace Mhire was also instrumental in the passage of A Health Unit Parish Tax. He was a strong backer of the Mosquito Control program and a guardian for improved hunting and fishing in the parish.

were Natalie Prect, 1-2, solo homerun; Sarah Brister, 2-3 with a RBI; Shelly Granger, 1-3 with 2 RBIs and 2 runs; and Sammis, 1-3 with a RBI and a



There are 293 ways to make change for a dollar. Can you think of each?




The first child of John T. Bonsall and Uranie Miller is Odelia Bonsall. She married Joseph Thozine Miller. They are half-second cousins once removed. Odelia and Joseph Thozine Miller are the grand-parents of Warner Dua Miller, a retired LA Highway Police Officer. His parents are Dua Joseph Miller and Melanie Portie. Warner and his wife, Julie, live in Port Arthur.

Joseph Thozine Miller's parents are Andeol Miller and Sidalise Miller, Sidalise Miller's ancestry is not known. Andeol's parents and grandparents are Jean Baptiste Miller and wife Celistine Roy and Jean Miller and his wife Marie Magdelaine Boutin, respectively. Andeol is a Civil War veteran and served in Company G of the La. Heavy Artillery.

Ella Mae Miller, known as T. Mae, owner of Booth's Grocery, is a descendant of Michel, Jr.'s brother, Drosin, born in 1848. Drosin married Ellen Trahan and their second child, Clementine Miller, married Celestin Miller, a 2nd cousin and descendant of François Xavier Miller, son of Jean Miller and Marie Francois Mayer. Clementine and Celestin are T. Mae's grandparents.

Her parents are Drozan Joseph Miller and Clodia Boudoin. In his early career Drozan went to Pecan Island by boat to sell appliances. He later opened Gas Appliance Store on Ryan Street in Lake Charles. Today his son, Lee, is still running the retail business.

But who are Michel Miller and his wife Hiacinthe LeJeune? Michel Miller is the eighth child of eleven born to Jean Miller and Marie Françoise Mayer. Jean is the seventh child of



Horace Mhire and Drozan Miller

Jacob Miller and Anne Marie Thegin. Michel was born in 1807. He married Hiacinthe LeJeune in 1828. They had nine children. Hiacinthe's family roots go back to Pierre LeJeune and Marie Thibodeaux, the same family roots as Jean Miller's 2nd wife, Marie M.

Hiacinthe LeJeune was the seventh child of Blaise LeJeune, Jr. and Anne Adelaide Quintero. The LeJeune's were one of the families required to leave Acadia beginning September 5, 1755. The British Crown began a cruel systematic program of deportation of Acadian ancestors from their homes in Nova Scotia, the former colony of Acadia. The exile became known as Derangement."



Headstone for Michel Miller

It is only with the heart that one can see rightly; what is essential is invisible to the eye.

4-H Achievement Day to be held April 13

annual Achievement Day ia set for Saturday, April 13 at Grand Lake High School. Registration begins at 8 a.m. with an opening assembly at 9 a.m.

4-Hers will have the opportunity to test their knowledge in various areas by taking tests in various project areas. Clubs will start the day at the assembly with a club yell contest.

The contest available for Cameron 4-H youth are automotive, child development, compact tractor, computer science, consumer foods, judging, forestry, insect identification, meat identification, horticulture product identification, photo exhibits, photography, plant science, clothing, t-shirt decorating, tennis shoe decorating, tractor driving, wildlife habitat judging, rice cookery, favorite foods contest, stamp collections, insect collections, and leaf collections.

This is the last big 4-H contest for the year. This contest gives youth the opportunity to compete for a trip to Astroworld for the Junior Winners Trip. Senior level youth will be competing for final spots on the Cameron 4-H Short Course Team. They will represent Cameron Parish at State 4-H Short Course June 18-21 on the LSU campus in Baton Rouge.

Winners will receive awards

at Achievement and other Parish Awards at the Annual Cameron 4-H awards night set for Friday, April 19 in the Cameron Elementary Auditorium beginning at 6:30 p.m.

If you are an adult who would like to serve as a judge at this contest, please contact the 4-H office at 775-5516.

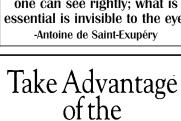


FOR HOMES BEYOND THE GAS MAINS COOKING * WATER HEATING

REFRIGERATION - CLEAN - ECONOMICAL FREEZERS AND AIR CONDITIONERS **BUTANE GAS RANGES** WATER HEATERS

GAS **APPLIANCE** COMPANY

1227 RYAN St. - LAKE CHARLES PHONE: 439-4051



Invest with the names you know and trust.

SOUTHERN FARM BUREAU LIFE NOW OFFERS T. ROWE PRICE AND FIDELITY® INVESTMENT OPTIONS!

A Variable Annuity contract from Southern Farm Bureau Life offers quality investment choices. Choose from T. Rowe Price or Fidelity funding options. Call today for a free insurance and investment review and develop a strategy that fits your individual needs.

Wilson LeJeune



542-4807



outhern Farm Bureau Life Insurance Company Jackson, Mississippi

ecurities products and services offered through: outhern Farm Bureau Fund Distributor, Is 1401 Livingston Lane, Jackson, MS 39213, 601-981-7422 outhern Farm Bureau Life Insurance Company.

Jackson, MS egistered representative. You should carefully read the prospect before investing in the Variable Annuity contract. The value of the Variable Annuity subaccounts will fluctuate, and when leemed, your contract may be worth more or less than you

Fidelity Investments is a registered trademark

FBL 2000 289

NOTICE

The Cameron Parish Waterworks District #11 are at this time taking applications for the following position: Maintenance Person & Relief Secretary with computer knowledge.

Applications can be obtained from the Waterworks Office at 111 Dennis Lane. All applications will have to be

RUN: Apr. 4, 11, 18, 25 (A-19)

JOB APPLICATION

The Grand Chenier Recreation District No. 9 is employer.

RUN: Apr. 4, 11, 18, 25 (A-16)

accepting job applications for lifeguards for this summer. If you are interested, please contact Darrell Williams at 775-5718 (Ext. 106) or Phyllis Swire at 538-2595 for more information. The Grand **Chenier Recreation District is an equal opportunity**

turned in by 5 p.m. on April 30, 2002

Harold Savoie, Chairman

REAL ESTATE

HOUSE FOR Sale: Bedroom, 1 bath, utility with washer/dryer, central air/heat. Appraised at \$65,000. Will sell in low \$50's. Better price if moved. Home located at 195 Boudreaux Lane in East Creole. Call Kim Bourriaque at 542-4264 after 5 p.m. 3/28-4/18p.

HOUSE FOR Sale: Bonsall St. 2508 sq. ft. of living, 3 bedroom, 3 bath, 2 kitchens, 2 living rooms. 775-5971. 4/11-

REAL ESTATE

HOUSE FOR Sale or Rent: 3 Bedroom, 2 bath on piers at 114 Mudd Rd. For details call Russell Corley at 214-354-0786 or 337-775-5260. 4/11-5/2p.

GRAND LAKE, near school. New Acadian Style Home on 1 acre with large workshop, covered porches, lots of trees. 4 bedrooms, 2 1/2 baths, 3000 sq. ft. \$159,000. 337-598-4431. 4/4-24p.

TWO ADJOINING 2.75 acre tracts off Cameron Parish line. Dirt work and culvert complete.

PERFECT STARTER Home in Creole. Two bedroom, one bath. \$43,000. Call for details.

Call ERA Moffett Realty, Inc. 436-6639 ext. 261 and ask for Grace - 598-2573 home or 490-5140 pager. 2/14tfc

FOR SALE

FOR SALE: 1998 Skyline 16' x 80' mobile home, 3 bedroom, 2 bath. Call 775-5929. 3/14-4/4p.

ABSENTEE VOTING

Absentee voting for the May 4, 2002 election in Cameron Parish will be April 22-27 from 8:30 to 4:30 p.m. Monday thru Friday and on Saturday from 8 a.m. to 12 p.m. Voting will be done in the Cameron Registrar of Voters Office in the basement of the Cameron courthouse.

RUN: April 11 & 18 (A-31)

JOB AD -

The Cameron Parish School Board is accepting applications for the position of sweeper (6 hours per day) at South Cameron High School.

Contact Eddie Benoit, Principal of South Cameron High School, Phone: 542-4628.

The deadline for submitting applications is Thursday, April 11, 2002 at 10:00 a.m.

RUN: Mar. 28, Apr. 4 & 11 (M-54)

— **JOB AD** —

The Cameron Parish School Board is accepting applications for a child specific aide for Grand Lake High School. Contact: David Duhon, Principal, Grand Lake High School; phone: 337-598-2231.

Applicants must be at least 21 years of age, possess a high school diploma, and score satisfactorily on an achievement test. The test for applicants is scheduled for Friday, April 12, 2002 at 8:30 a.m. at the Cameron Parish School Board Office, Cameron, LA.

The deadline for submitting applications is Thursday, April 11, 2002 at 10:00 a.m.

RUN: Mar. 28, April 4, 11 (M-53)

— JOB AD —

The Cameron Parish School Board is accepting applications for a computer lab technician for Johnson Bayou High School. Contact: Doug Welch, Principal, Johnson Bayou High School; phone: 337-569-2138.

Applicants must be at least 21 years of age, possess a high school diploma, and score satisfactorily on an achievement test. The test for applicants is scheduled for Friday, April 12, 2002 at 8:30 a.m. at the Cameron Parish School Board Office, Cameron, LA.

The deadline for submitting applications is Thursday, April 11, 2002 at 10:00 a.m.

RUN: Mar. 28, April 4, 11 (M-55)

— PUBLIC NOTICE —

CAMERON PARISH COASTAL ZONE MANAGEMENT COMMITTEE

Notice is hereby given that the Cameron Parish Coastal Zone Management program will conduct a local coastal program periodic review on Thursday, May 9, 2002 at the Police Jury Meeting Room at 2:00 o'clock p.m., as required by Louisiana State Rules and Regulations at LAC 43:1.725F. The review will include an analysis of present parish coastal zone management ordinances and other coastal zone regulations, coastal use permitting procedures and processes, and any other pertinent information to the Cameron Parish program. This meeting is open to the public for comments and/or suggestions. Public participation and discussion is encouraged. Interested parties are invited to submit comments for consideration during this review. Correspondence should be addressed to: Cameron Parish Coastal Zone Management Program, P. O. Box 366, Cameron, LA 70631. For further information please contact Tina Horn, Coastal Program Administrator.

Earnestine T. Horn, Parish Administrator CAMERON PARISH POLICE JURY

RUN: April 11 (A-38)

FOR SALE

FOR SALE: 1983 12 X 60 Magnolia Mobile Home. Good condition. New vinyl siding and new metal roof. 337-775-5001 or 337-775-5729. 4/11tfc.

FOR SALE: Hospital Bed, Electric, adjustable, \$900. Call Kim Bourriaque at 542-4264 after 5 p.m. 3/28-4/18p.

METAL OUTLET Metal Roofing ~ Carports ~ Metal Buildings ~ Patio Cover Kits ~ C's & Z's ~ Custom Trim ~ RV & Equipment Covers ~ Metal Doors Windows. 337-625-2778. 2241 E. Napoleon, Sulphur. Open

Mon.-Fri. 7 am-5 pm, Sat. 7 am-

12 noon. tfc.

FORGET SOMEONE'S Birthday? Let them remember you all year long with a subscription to The Cameron Parish Call (337)786-8004,(337)786-2870, or 1-800-256-7323

for rate information. With advance payment, we will be happy to send a card announcing your gift.

HELP WANTED

HELP WANTED: CDL driver needed, must have clean driving record, apply in person at Coastal Steel Service, 1545 Marshall Street, Cameron, La.

HELP WANTED: I am looking for someone to do ironing. If interested call 775-5493 or 542-4132. 4/11-18p.

GARAGE SALES

T-GAIL'S Thrift Shop bag sale from April 15 - April 27. 30% Entire stock, \$5 bag sale. 542-4824. 4/11-18p.

HAVE OLD or unusual items that are still in good condition and you would hate to throw them away. Have a Garage Sale! Put a classified ad in our paper to announce your Garage Sale! Cost: \$4 for 25 words or less and just 10¢ a word after that. Prepaid please! Remember to put the location, date, times, address, and any unique item in your ad. Due by 10 a.m. Tuesday. Mail to: Ad and payment to P. O. Box 995, DeQuincy, La 70633 or stop by Clipper Office Supply, 128 School St. in Cameron. (337)786-8004.

RV SALES

RVBLOWOUT Sale Celebrating 40 years. Monaco Motor Homes have arrived. Kite Bros RV Hwy 171 N DeRidder. Mon-Sat 8-5, 1-800-456-2724. www.kitebros.com 4/4tfc.

NOTICES

MATTHEW 18 Vs. 7: Woe unto the world because of offenses! For it must needs be that offenses come; but woe to that man by whom the offense cometh! 4/11p.

I WILL not be responsible for any debts other than my own. /s/ Carl E. Trahan 134 Uria Lane

Cameron, LA 70631 RUN: Mar. 28 - Apr. 19

HAPPY ADS are here again!!! Place a happy ad for as little as \$20.50. Price includes photo and art work. Bring your request along with photo and payment to Clipper Office Supply by 4 p.m. Monday or mail to P.O. Box 995, DeQuincy, LA 70633. Ads must be signed.

DIRT & GRAVEL

DIXIE DIRT and Sand serving Cameron Parish with top soil, sand, clay, building house pads, driveways clearing land, delivery of limestone, road base, bottom ash rock. Local owners are Butch and Jackie Bertrand, 24 hour answering service 598-2485, Office 542-4693. 2/21-5/9p.

WORK WANTED

ROOFING, VINYL Siding and carpentry. Call 542-4021. 3/28-4/25p.

USED CARS

FOR SALE: Take up notes. 2002 Mitsubishi Mirage, Mileage 9,500. Black 2 door standard. Call 538-2455 or 489-4775. 3/21-4/11p.



NOTICE •

The Johnson Bayou Recreation Center will be hiring lifeguards. Anyone interested needs to contact the recreation center at 569-2288. Deadline is April 30, 2002.

RUN: Apr. 11, 18, 25 (A-39)

Page 5, The Cameron Parish Pilot, Cameron, La., April 11, 2002 Cameron Outdoors

By Loston McEvers

Bird Festival, Lake Arthur.

length 16 inches, limit 4.

April 21 - Oct. 31 - Red snap-

April 29 - Lacassine National

May 1 - Lemesche Bass Club

May 25 - Sept 2. CCA

May 26 - Lemesche Bass

per season opens, minimum

Refuge Pool opens, Call 774-

meets, K. C. Hall, Creole, 6:30

statewide tournament and

Club Tournament, Big Burns,

DeQuincy, LA

Sat. April 6, 2002

Livestock receipts cattle 914, horses 6, hogs 20, sheep 31, and goats 96. BABY CALVES: Dairy

 $30^{\underline{\omega}}$ 60 $^{\underline{\omega}}$ per HD, beef $95^{\underline{\omega}}$ 150 $^{\underline{\omega}}$ per HD, Roping Calves 1.50-2.00 per Ib. **STEER & HEIFER CALVES**: 200-300 lb. Steers 1.10-1.90 per lbs,

Heifers 1.00-1.85 per lb, 300-400 lbs. Steers 1.05-1.25 per lb, Heifers .95-1.15 per lb, 400-500 lbs.

MILLER LIVESTOCK

MARKETS INC.

DEQUINCY SATURDAY, APRIL 13TH

(DURING OUR REGULÁR SALE)

SPECIAL HERD SELL-OUT

75HD QUALITY CROSSBRED COWS

4-8 Y/O, AGED & PREGNANCY TESTED

FROM THE CARLYSS AREA

CHAROLAIS & BLACK BULLS & WOULD

MAKE A FINE ADDITION TO ANY HERD.

DANNY ALLEN (337) 794-5550 CELL

NEXT HORSE SALE: MONDAY, APRIL 15 - DEQUIN

FMI: JIM MILLER

(337) 786-2995 OFFICE

anglers rodeo. 225-952-9200.

draw partners.

DOGFIGHTS TO BEGIN

The annual "Dogfights" held each year in different parts of Southwest Louisiana are soon to

There were great dogfights held at Lacassine National Refuge for a number of years, but due to the drought, Lacassine Pool has been closed to fishing, although it is to reopen this year, it's "Catch & Release" only, with no tournaments. It will take a few years to get the pool back like it was, with over 11 pounders caught, but if it can get back like it was, lets hope there's some restrictions on sizes, limits and the number of big bass that can be

The dogfights at the Gibbstown Bridge will begin on Monday night, April 22. Starting time will be 5:30 p.m., and weigh-in will be at "Dark Thirty," meaning the anglers will decide what time to be in line for the weigh-in, announced before each kick-off at 5:30 p.m.

The fishing areas will be the Intracoastal System, to include the outside-of-pool areas of Lacassine Refuge, including the Bell City Drainage Ditch, Lake

Entry fees will be team on singles, \$30 for stringers, \$10 for Big Bass (optional), \$2 for choupique, optional. If you're fishing it all, it's \$42 total, team or singles.

Anglers will weigh-in 3 live bass minimum length of 11 inches, however if a bass is dead for weigh-in, a 2 pound penalty per bass will be taken off the anglers total weight.

George Melancon will be weigh-master and judge. Get yourself ready, as this is a well wanted event in the area.

LEMESCHE BASS CLUB

The Lemesche Bass Club held their second tournament of the season last Sunday. Fishing out of Amoco, fishing was tough. Southeast winds were blowing 25 to 30 miles per hour, lots of muddy waters, but still a good tournament for those who found fish, but not so good for those of us who didn't find fish.

The largest team stringers were: 1st. Ricky Canik, fishing by himself, 5 bass weighing in at 7.85; 2nd Carl Broussard and Todd Morales, 5 bass, 7.50; 3rd. Todd Conner and Rod Richard, 5 bass, 6.60; 4th Rudy McEvers and Richard Duhon, 5 bass, 5.75; 5th Darren Richard and Tom Hess, 5 bass, 5.25; 6th George Melancon and Tony Conner, 5 bass, 5.10; 7th Loston McEvers and Jeb Linscombe, 2 bass, 2.75 and 8th Cory Broussard and Johnny LeDeoux, 2 bass, 2.60.

The largest bass went to: 1st. Todd Conner and Rod Richard, 2.20. 2nd. Carl Broussard and Todd Morales, 2.15. 3rd. Ricky Canik, 2.10. 4th. Rudy McEvers and Richard Duhon, 1.85. 5th. Cory Broussard and Johnny LeDeoux, 1.70. 6th. (tie) Darren Richard and Tom Hess, George Melancon and Tony Conner, 1.50. 7th. Loston McEvers and Jeb Linscombe.

Tom Hess had the largest weighing choupique pounds.

The next tournament will be May 26, draw parties out of the Big Burns.

DAYTIME FISHING TIMES

Fri., Apr. 12 - best, 11:45 a.m. good, 5:45 a.m. & 5:45 p.m. Sat., Apr. 13 - best, 12:30 p.m.. Good - 6:15 a.m. & 6:30

Sun., Apr. 14 - best, 1:15 p.m.

Good - 7 a.m. to 7:15 p.m. Mon., Apr. 15 - best, 2 p.m. Good - 7:45 a.m. & 8:15 p.m. Tues., Apr. 16 - best, 3 p.m.

Good - 8:45 a.m. Wed., Apr. 17 - best, 3:45 p.m. Good 9:30 a.m.

Thurs., Apr. 18 - 4:45 p.m. Good 10:30 a.m. DATES TO REMEMBER

April 11-13 - Southwest La.



The Big 3-0Mappy Birthday

> Love, Angie, Jared, Jordan & Jade

Supplement may be Oked

The Louisiana Senate adopted an amendment authored by Sen. Hines (D-Avoyelles) that will provide a onetime supplement for Education Support Professionals of approximately

In original form House Bill 132 provided \$65 million for State Employee Group Benefits and another \$65 million to the new LSU Hospital System. But with Hines' amendment, \$18 million of the money for the hospital system will be set aside for an ESP salary supplement.

"Education support professionals deserve this supplement and LAE is urging the members of the House of Representatives to vote for concurrence on this bill," said LAE President Carol Davis. "ESPs are the people who support our teachers, keep up the school buildings and transport our children to and from their

CAMERON FOOD MART Miller Livestock Markets Inc.

Gunter Large Eggs.. . Doz. 79¢ Best Yet Milk. Coke, Dr. Pepper, or Sprite 12/12 Oz. \$3.39 Reg. or Diet. .3 Ltr. Bottle \$1.69 **Budweiser or Bud Light** Milwaukee Best or Best Light... ...12/12 Oz. \$5.29 Orelda French Fries All Cuts.....28-32 Oz. \$1.99

— JOB AD —

Title: Assistant Principal of South Cameron High School.

Qualifications: Must hold a valid Type A Louisiana teaching certificate with endorsement as a principal, elementary school principal, or secondary school principal as prescribed by the La. State Department of **Education Bulletin 746.**

Contact: Mr. Eddie Benoit, Principal, South Cameron High School, P. O. Box 10, Creole, LA 70632. Phone: 337-542-4628.

The deadline for submitting a letter of application and a resume is Thursday, April 11, 2002 at 10 a.m.



Steers: <u>.95-1.15</u> per lb, Heifers <u>.85-1.10</u> per lb, 500-600 lbs steers: <u>.75-.85,</u> Heifers: <u>.72-.84</u> per lb 600-700 lbs steers: <u>72-76</u> per lb, Heifers: <u>65-75</u> per lb. **COWS:** Cutter 8 Utility: <u>42-45</u> per lb. Canners: <u>37-42</u> per lb. Fat Cows: <u>38-41</u> per lb. Thin Cows: .29-.35 per lb. Slaughter Bulls: .54-.60 per lb. Feeder Bulls: .60-.68 per lb. COW/CALF PAIRS: 650[∞] 875[∞] per pair. PREGNANCY TEST **ED COWS:** $\underline{500}^{\infty}$ 825 $^{\infty}$ per head. **HOGS:** Choice barrow and gilts $\underline{.49-53}$, medium barrow and gilts $\underline{.33-.38}$, butcher pigs $\underline{.55-.65}$ per lb, feeder pigs $\underline{.50-60}$. Sows 300-500 lbs $\underline{.32-.36}$, boars $\underline{.10-.15}$ per lb. **HORSES:** .38 - .50 per lb., **GOATS & SHEEP:** Per head 28° - 175°. APPROX. 35 PAIRS & 40 HEAVY BRED COWS THESE COWS WILL BE BRED TO TOP NOTCH (337) 562-8111 AFTER 7PM ELMO DAVIS (318) 358-3223 AFTER 7PM

RUN: Mar. 28, Apr. 4, 11 (M-56)

Are Here Again!!!



Birthday *Anniversary *Promotion

*League Championship Graduation

New Baby Bon Voyage

Good Luck

Place A Happy Ad For As Little As

by 4 p.m. Monday or Mail

to P.O. Box 995, DeQuincy,

La. 70633. Ads must be signed.

Bring

request

Congratulations! You've found a terrific way to send your best wishes to someone special for any occasion

The Cameron Pilot

Call or come by now and make someone's day! 786-8004 or Toll Free: 1-800-256-7323

LEGAL NOTICES

LEGAL NOTICE This is to advise that the Cameron

Parish Water and Sewer District No. 1 meeting in regular session convened on the 27th day of February 2002 accepted as compete and satisfactory the work performed under Project Number 2001-15: Sewer Line Replacement Adjacent to Parish Road 3107 pursuant to the certain contract between KCS Construction, Inc. and said Cameron Parish Water and Sewer District No. 1 under File No. 273637, in the Book of Mortgages, Cameron

Louisiana. NOTICE IS HEREBY GIVEN that any person or persons having claims arising out of the furnishing of labor, supplies, material, etc., in the construction of the said work should file said claim with the Clerk of Court of Cameron Parish, Louisiana on or before forty-five (45) days after the first publication hereof, all in the manner and form as prescribed by law. After the elapse of said time, the Cameron Parish Water and Sewer District No. 1 will pay all sums due in the absence of any such

/s/ By: J. C. Murphy, President RUN: Mar. 7 thru Apr. 18 (M-9)

"EXHIBIT A"

NOTICE OF SPECIAL ELECTION Pursuant to the provisions of a resolution adopted by the Cameron Parish Police Jury, the governing authority of Fire Protection District No. Nine, Cameron Parish, Louisiana, on February 4, 2002. NOTICE IS HERE-BY GIVEN that a special election will be held in Fire Protection District No. Nine, Cameron Parish, Louisiana, on Saturday, May 4, 2002, and that at said election there will be submitted to all registered voters of said Parish qualified and entitled to vote at the said election under the Constitution and laws of the State of Louisiana and the Constitution and laws of the United States, the following Proposition, to-

PROPOSITION

SUMMARY: AUTHORITY FOR FIRE PROTECTION DISTRICT NO. NINE TO COLLECT, FOR 10 YEARS, A TAX OF TWO AND FIFTY-FOUR HUNDREDTHS MILLS PER ANNUM FOR THE PURPOSE OF OPERATING AND MAINTAINING THE DISTRICT'S FIRE PROTECTION FACILI-TIES AND PAYING THE COST OF OBTAINING WATER FOR FIRE PRO-TECTION PURPOSES, INCLUDING CHARGES FOR FIRE HYDRANT RENTALS AND SERVICE IN SAID DISTRICT

Shall Fire Protection District No. Nine of the Parish of Cameron, be authorized to levy a tax of two and fiftyfour hundredths (2.54) mills on the dollar of assessed valuation on all property subject to taxation in said District, for a period of ten (10) years, commencing with the year 2003, for the purpose operating and maintaining the District's fire protection facilities and paying the cost of obtaining water for fire protection purposes, including charges for fire hydrant rentals and service in said District?

NOTICE IS HEREBY FURTHER GIVEN that said special election will be held at the polling places set forth below, all situated within Fire Protection District No. Nine, Cameron Parish, Louisiana, which polls will open at six o'clock (6:00) a.m. and close at eight o'clock (8:00) p.m., in compliance with the provisions of Section 541 of Title 18 of the Louisiana Revised Statutes of 1950, as

amended (R.S. 18:541): ELECTION DISTRICT 4; PRECINCT 1, GRAND CHENIER FIRE STATION, ALL, GRAND CHE-

ELECTION DISTRICT PRECINCT 2, AMERICAN LEGION ALL, GRAND CHENIER, LOUIŚIANA

ELECTION DISTRICT 4; PRECINCT 3, MURIA FIRE STATION PORTION, EAST CREOLE, LOUISIANA

ELECTION DISTRICT 5; PRECINCT 1, CREOLE MULTIPUR-POSE BLDG., PORTION, CREOLE, LOUISIANA

NOTICE IS HEREBY FURTHER GIVEN that the said special election will be held in accordance with the provisions of the Louisiana Election Code (Title 18 of the Louisiana Revised Statutes), including Chapter 6-A thereof, and other constitutional and statutory authority supplemental thereto. Such officers appointed to hold the said election, and such substitutes therefor as are selected and designated in compliance with law, will make due returns thereof to the Clerk of Court of Cameron Parish and to the Cameron Parish Police Jury, the governing authority of said District

NOTICE IS HEREBY FURTHER GIVEN that the commissioners-incharge duly certified by the Clerk of Court of Cameron Parish and selected by the Parish Board of Election Supervisors as provided for in R.S. 18:433, as amended, are hereby designated as the commissioners-in-charge to serve at the polling places designated in the election herein called. The commissioners of election and alternate commissioners of election shall be appointed by the Cameron Parish Clerk Court, in accordance with R.S. 18:1286, as amended. In the event the election herein called held at the same time as the election of public officials the commissioners and alternate commissioners shall be those commissioners and alternate commissioners selected for the election of public officials, in accordance with R.S.18:1286, as

NOTICE IS HEREBY FURTHER GIVEN that the Police Jury, the governing authority of Fire Protection District No. Nine, will meet at its regular meeting place, the Cameron Parish Police Jury Annex Building, Cameron, Louisiana, on Monday, the 3rd day of June, 2002, at 5:00 PM, and will then and there, in open and public session, proceed to examine and canvass the returns as certified by the Clerk of Court of Cameron Parish, Louisiana, and declare the result of the said special election.

All registered voters of Fire Protection District No. Nine, Cameron Parish, Louisiana are entitled to vote at said special election and voting machines will be used in the conduct of

the election. THUS DONE AND SIGNED on this, the 4th day of February, 2002.

APPROVED:

CHARLES PRECHT, III,

PRESIDENT

CAMERON PARISH POLICE JURY

BONNIE W. CONNER, SECRETARY RUN: Mar. 14, 21, 28, Apr. 4, 11, 18, 25, May 2 (M-19)

"EXHIBIT A" NOTICE OF SPECIAL ELECTION

Pursuant to the provisions of a resolution adopted by the Cameron Parish Police Jury, the governing authority of Fire Protection District No. Fifteen, Cameron Parish, Louisiana, on February 4, 2002. NOTICE IS HERE-BY GIVEN that a special election will be held in Fire Protection District No. Fifteen, Cameron Parish, Louisiana, on Saturday, May 4, 2002, and that at said election there will be submitted to all registered voters of said Parish qualified and entitled to vote at the said election under the Constitution and laws of the State of Louisiana and the Constitution and laws of the United States, the following Proposition, to-

PROPOSITION

SUMMARY: AUTHORITY FOR FIRE PROTECTION DISTRICT NO. FIFTEEN TO COLLECT, FOR 10 YEARS, A TAX OF EIGHT MILLS PER ANNUM FOR OPERATING AND MAINTAINING SAID DISTRICT'S FIRE PROTECTION FACILITIES AND ACQUIRING FIRE PROTECTION EQUIPMENT WITHIN SAID DISTRICT.

Shall Fire Protection District No. Fifteen of the Parish of Cameron, be authorized to levy a tax of eight (8.00) mills on the dollar of assessed valuation on all property subject to taxation in said District, for a period of ten (10) years, commencing with the year 2002, for the purpose of operating and maintaining said District's fire protection facilities and acquiring fire protection

equipment within and for said District? NOTICE IS HEREBY FURTHER GIVEN that said special election will be held at the polling places set forth situated within Fire District No. Fifteen, below, all Protection Cameron Parish, Louisiana, which polls will open at six o'clock (6:00) a.m. and close at eight o'clock (8:00) p.m., in compliance with the provisions of Section 541 of Title 18 of the Louisiana Revised Statutes of 1950, as amended (R.S. 18:541):

ELECTION DISTRICT 4; PRECINCT 4, KLONDIKE COMMU-NITY CENTÉR, ALL, KLONDIKE,

NOTICE IS HEREBY FURTHER GIVEN that the said special election will be held in accordance with the provisions of the Louisiana Election Code (Title 18 of the Louisiana Revised Statutes), including Chapter 6-A thereof, and other constitutional and statutory authority supplemental thereto. Such officers appointed to hold the said election, and such substitutes therefor as are selected and designated in compliance with law, will make due returns thereof to the Clerk of Court of Cameron Parish and to the Cameron Parish Police Jury, the governing authority of said District.

NOTICE IS HEREBY FURTHER GIVEN that the commissioners-incharge duly certified by the Clerk of Court of Cameron Parish and selected by the Parish Board of Election Supervisors as provided for in R.S. 18:433, as amended, are hereby designated as the commissioners-in-charge to serve at the polling places designated in the election herein called. The commissioners of election and alternate commissioners of election shall be appointed by the Cameron Parish Clerk Court, in accordance with R.S. 18:1286, as amended. In the event the election herein called held at the same the commissioners and alternate commissioners shall be those commissioners and alternate commissioners selected for the election of public officials, in accordance with R.S.18:1286, as

NOTICE IS HEREBY FURTHER GIVEN that the Police Jury, the governing authority of Fire Protection District No. Fifteen, will meet at its regular meeting place, the Cameron Parish Police Jury Annex Building, Cameron, Louisiana, on Monday, the 3rd day of June, 2002, at 5:00 PM, and will then and there, in open and public session, proceed to examine and canvass the returns as certified by the Clerk of Court of Cameron Parish, Louisiana, and declare the result of the said special election.

All registered voters of Fire Protection District No. Fifteen, Cameron Parish, Louisiana are entitled to vote at said special election and voting machines will be used in the conduct of the election.

THUS DONE AND SIGNED on this, the 4th day of February, 2002.

APPROVED:
CHARLES PRECHT, III, PRESIDENT

CAMERON PARISH POLICE JURY BONNIE W. CONNER, SECRETARY RUN: Mar. 14, 21, 28, Apr. 4, 11, 18, 25, May 2 (M-20)

EXHIBIT A"
NOTICE OF SPECIAL ELECTION

Pursuant to the provisions of a resolution adopted by the Board of Commissioners of Recreation District No. Six, Cameron Parish, Louisiana, the governing authority of the District, on January 16, 2002, NOTICE IS HEREBY GIVEN that a special election will be held in Recreation District No. Six Cameron Parish, Louisiana, on Saturday, May 4, 2002, and that at said election there will be submitted to all registered voters of said Parish qualified and entitled to vote at the said election under the Constitution and laws of the State of Louisiana and the Constitution and laws of the United States, the following Proposition, to-

PROPOSITION

SUMMARY: AUTHORITY FOR RECREATION DISTRICT NO. SIX TO COLLECT, FOR 10 YEARS, A TAX OF SIX AND NINETY-THREE HUN-DREDTHS MILLS PER ANNUM FOR OPERATING AND MAINTAINING DISTRICT'S RECREATION FACILITIES WITHIN AND FOR SAID DISTRICT.

Shall Recreation District No. Six of the Parish of Cameron, be authorized to levy a tax of six and ninety-three hundredths (6.93) mills on the dollar of assessed valuation on all property subject to taxation in said District, for a period of ten (10) years, commencing with the year 2003, for the purpose of operating and maintaining said District's Recreation facilities within and for said District?

NOTICE IS HEREBY FURTHER GIVEN that said special election will be held at the polling places set forth below, all situated within Recreation District No. Six, Cameron Parish, Louisiana, which polls will open at six o'clock (6:00) a.m. and close at eight o'clock (8:00) p.m., in compliance with the provisions of Section 541 of Title 18 of the Louisiana Revised Statutes of

1950, as amended (R.S. 18:541): ELECTION DISTRICT 1; PRECINCT 1, JOHNSON BAYOU COMMUNITY CENTER, PORTION, JOHNSON BAYOU, LOUISIANA

ELECTION DISTRICT PRECINCT 2, CAMERON PARISH POLICE JURY ANNEX, ALL; CAMERON, LOUISIANA

ELECTION DISTRICT 5; PRECINCT 1, CREOLE MULTIPUR-POSE BLDG., PORTION, CREOLE, LOUISIANA

ELECTION DISTRICT PRECINCT 1, OUR LADY OF THE SEA CATHOLIC CENTER, ALL, CAMERON, LOUISIANA

NOTICE IS HEREBY FURTHER GIVEN that the said special election will be held in accordance with the provisions of the Louisiana Election Code (Title 18 of the Louisiana Revised Statutes), including Chapter 6-A thereof, and other constitutional and statutory authority supplemental thereto. Such officers appointed to hold the said election, and such substitutes therefor as are selected and designated in compliance with law, will make due returns thereof to the Clerk of Court of Cameron Parish and to the Board of Commissioners of Recreation District No. Six, Cameron Parish, Louisiana, the governing authority of said District.
NOTICE IS HEREBY FURTHER

GIVEN that the commissioners-incharge duly certified by the Clerk of Court of Cameron Parish and selected by the Parish Board of Election Supervisors as provided for in R.S. 18:433, as amended, are hereby designated as the commissioners-in-charge to serve at the polling places designated in the election herein called. The commissioners of election and alternate commissioners of election shall be appointed by the Cameron Parish Clerk Court, in accordance with R.S. 18:1286, as amended. In the event the election herein called is held at the same time as the election of public officials the commissioners and alternate commissioners shall be those commissioners and alternate commissioners selected for the election of public officials, in accordance with R.S. 18:1286, as amended.

NOTICE IS HEREBY FURTHER that the Board Commissioners of Recreation District No. Six, Cameron Parish, Louisiana, the governing authority of said District, will meet at its regular meeting place, the Recreation District No. Six Recreation Center Cameron, Louisiana, on Wednesday the 15th day of May, 2002, at 6:30 PM, and will then and there, in open and public session, proceed to examine and canvass the returns as certified by the Clerk of Court of Cameron Parish, Louisiana, and declare the result of the said special election.

All registered voters of Recreation District No. Six, Cameron Parish, Louisiana are entitled to vote at said special election and voting machines will be used in the conduct of the elec-

tion.
THUS DONE AND SIGNED on this, the 16th day of January, 2002.

APPROVED:
MARY RICHARD, PRESIDENT
RECREATION DISTRICT NO. SIX ATTEST: BELINDA DOCKINS, SECRETARY

RUN: Mar. 14, 21, 28, Apr. 4, 11, 18, 25,

"EXHIBIT A"

Pursuant to the provisions of a resolution adopted by the Board of Commissioners of Waterworks District No. One, Cameron Parish, Louisiana, the governing authority of the District, on February 27, 2002, NOTICE IS HEREBY GIVEN that a special election will be held in Waterworks District No. One, Cameron Parish, Louisiana, on Saturday, May 4, 2002, and that at said election there will be submitted to all registered voters of said Parish qualified and entitled to vote at the said election under the Constitution and laws of the State of Louisiana and the Constitution and laws of the United States, the following Proposition, to-

PROPOSITION

SUMMARY: AUTHORITY FOR WATERWORKS DISTRICT NO. ONE TO COLLECT, FOR 10 YEARS, A TAX OF FIVE AND TWENTY-EIGHT HUN-DREDTHS MILLS PER ANNUM FOR OPERATING AND MAINTAINING SAID DISTRICT'S WATER SYSTEMS WITHIN AND FOR SAID DISTRICT.

Shall Waterworks District No. One of the Parish of Cameron, be authorized to levy a tax of five and twenty-eight hundredths (5.28) mills on the dollar of assessed valuation on all property subject to taxation in said District, for a period of ten (10) years, commencing with the year 2002, for the purpose of operating and maintaining said District's Water systems within and for

said District? NOTICE IS HEREBY FURTHER GIVEN that said special election will be held at the polling places set forth below, all situated within Waterworks District No. One, Cameron Parish, Louisiana, which polls will open at six o'clock (6:00) a.m. and close at eight clock (8:00) p.m., in compliance with the provisions of Section 541 of Title 18 of the Louisiana Revised Statutes of 1950, as amended (R.S. 18:541):

ELECTION PRECINCT 2, CAMERON PARISH POLICE JURY ANNEX, ALL,
CAMERON, LOUISIANA
ELECTION DISTRICT 6;
PRECINCT 1, OUR LADY OF THE

SEA CATHOLIC CENTER, PORTION,

CAMERON, LOUISIANA NOTICÉ IS HEREBY FURTHER GIVEN that the said special election will be held in accordance with the provisions of the Louisiana Election Code (Title 18 of the Louisiana Revised Statutes), including Chapter 6-A thereof, and other constitutional and statuory authority supplemental thereto. Such officers appointed to hold the said election, and such substitutes therefor as are selected and designated in compliance with law, will make due returns thereof to the Clerk of Court of Cameron Parish and to the Board of Commissioners of Waterworks District No. One, Cameron Parish, Louisiana, the governing authority of said District. NOTICE IS HEREBY FURTHER

GIVEN that the commissioners-in-

charge duly certified by the Clerk of Court of Cameron Parish and selected the Parish Board of Election Supervisors as provided for in R.S. 18:433, as amended, are hereby designated as the commissioners-in-charge to serve at the polling places designated in the election herein called. The commissioners of election and alternate commissioners of election shall be appointed by the Cameron Parish Clerk Court, in accordance with R.S. 18:1286, as amended. In the event the election herein called is held at the same time as the election of public officials the commissioners and alternate commissioners shall be those commissioners and alternate commissioners selected for the election of public officials, in accordance with R.S. 18:1286, as amended.

NOTICE IS HEREBY FURTHER GIVEN that the Board of Commissioners of Waterworks District No. One, Cameron Parish, Louisiana, the governing authority of said District, will meet at its regular meeting place, the Cameron Waterboard office Cameron, Louisiana, on Thursday the 23rd day of May, 2002, at 6:00 PM, and will then and there, in open and public session, proceed to examine and canvass the returns as certified by the Clerk of Court of Cameron Parish, Louisiana, and declare the result of the said special election.

All registered voters of Waterworks District No. One, Cameron Parish, Louisiana are entitled to vote at said special election and voting machines will be used in the conduct of the election.
THUS DONE AND SIGNED on

this, the 27th day of February, 2002.

APPROVED:
J. C. MURPHY, PRESIDENT
WATERWORKS DISTRICT NO. ONE

LORI LEBLANC, SECRETARY RUN: Mar. 14, 21, 28, Apr. 4, 11, 18, 25, May 2 (M-22)

CAMERON PARISH SCHOOL BOARD

P. O. BOX 1548 CAMERON, LA 70631 NOTICE OF PUBLICATION

By virtue of and in conformity with the procedures of Section 151 through 158 of Title 30 of the Louisiana Revised Statutes of 1950, as amended, sealed bids will be received at the office of the Cameron Parish School Board in Cameron, Louisiana, on or before the 15th day of April, 2002 at 4:00 p.m., at which time all bids received will be opened by the Cameron Parish School Board for a lease covering the oil, gas, sulphur, potash, and/or other liquid gaseous hydrocarbon mineral rights in, to and under the following described property:

Section 16, Township 15 South, Range 15 West, Cameron Parish, Louisiana, containing 640.0 acres, more

Bids may be for the whole or any particularly described portions of the tract advertised herein.

All bids are to offer a CASH PAY-MENT, one-half (1/2) of which is to be bonus as full and adequate consideration for every right granted by the lease and one-half (1/2) of which is to be rental for the first year of the lease, for a lease having a primary term which shall not exceed three years. ANNUAL RENTAL for the second and third years shall not be less than the aforesaid cash payment. The lease is to be granted without any warranty or recourse against lessor whatsoever, either expressed or implied, not even for return by lessor of any payments received under the lease or being otherwise responsible to lessee. Minimum royalties shall be one-fourth (1/4) of all oil and gas produced and saved or utilized; one-eighth (1/8) of the value per long ton of sulphur produced and saved ch shall vield not less than \$2.00 per long ton; one-eighth (1/8) of the value per ton for all potash produced and saved; which shall yield not less than ten cents (\$.10) per ton; and onefourth (1/4) of all other minerals produced and saved.

All leases awarded shall be executed upon terms and conditions provided in the current Cameron Parish School Board lease form with all applicable riders appended thereto, including Approved Rider for Attachment to State Agency Lease Forms, and including, but not limited to, provisions as follows: Should lessee fail to begin the actual drilling (spudding in) of a well on the lease premises within one year from the date of the lease, the lease shall terminate as to both parties to the lease, unless on or before such anniversary date, lessee shall pay a delay rental [which shall in no event be less than the aforesaid cash payment offered for the lease], which shall cover the privilege of deferred drilling operations for a period of one year. Upon like payments annually, drilling operations may be further deferred for successive periods of one year each during the primary term of three years. The lease shall provide for drilling of offset wells where necessary to protect the Board's interest and shall contain the provisions against the assignment of sublease of the lease unless approved by the School Board. The lessee shall have the right to enter into pooling or unitization agreements with respect to development of the leased premises subject to the approval of the School Board. The Lessee shall not have the right to conduct geophysical or seismic activities or exploration on the leased premises under this lease. Such activities may be conducted only if a separate written contract or permit is granted to Lessee by the Cameron Parish School Board for which additional rights separate and additional consideration shall be

Any lease granted hereunder shall on the regular current Cameron Parish School Board lease form with Approved Rider for Attachment to State Agency Lease Forms and shall be subject to the approval of the State Mineral Board. A copy of the said lease form and rider are available for inspection at the office of the Cameron Parish School Board in Cameron, Louisiana. Certified check, bank money order, or cashier's check, payable to the Cameron Parish School Board for the full amount of the bonus, shall accompany and be submitted with each bid; and no bid thus submitted may be thereafter withdrawn or canceled; and the cash bonus accompanying the bid of the successful bidder shall be forfeited to the Cameron Parish School Board should he not return the written lease, duly executed, within twenty (20) days after his receipt of the same.

The Cameron Parish School Board reserves the right to reject any and all bids and to grant a lease on any portion of the tract advertised for a price not less than proportionate to the best bid offered for the lease on the entire tract. CAMERON PARISH SCHOOL BOARD

Judith Jones, Superintendent CAMERON PILOT ADVOCATE RUN: March 28, April 4, 11 (M 52)

NOTICE FOR QUOTES The Cameron Parish School Board will receive quotes until the hour of 11:00 a.m., Thursday, May 2, 2002, for floor covering at various schools.

Specifications and bid sheet may be obtained from Ron Vining at the Cameron Parish School Board Office, 246 Dewey Street, Cameron, La. 70631, Phone: 775-5934 ext. 14.

The Cameron Parish School Board reserves the right to reject any and all bids submitted

CAMERON PARISH SCHOOL BOARD By: /s/ Judith Jones RUN: March 28, Apr. 4 and 11, 2002

NOTICE FOR QUOTES

(M-61)

The Cameron Parish School Board will receive quotes until the hour of 11:00 a.m., Thursday, May 2, 2002, for paint work at various schools.

Specifications and bid sheet may be obtained from Ron Vining at the Cameron Parish School Board Office, 246 Dewey Street, Cameron, La. 70631, Phone: 775-5934 ext. 14. The Cameron Parish School Board

reserves the right to reject any and all bids submitted. CAMERON PARISH SCHOOL

BOARD By: /s/ Judith Jones RUN: March 28, Apr. 4 and 11, 2002 (M-62)

NOTICE FOR QUOTES The Cameron Parish School Board will receive quotes until the hour of 11:00 a.m., Thursday, May 2, 2002, for

nonpaintable walkways for various schools. Specifications and bid sheet may be obtained from Ron Vining at the Cameron Parish School Board office,

246 Dewey Street, Cameron, La. 70631, Phone: 775-5934 ext. 14. The Cameron Parish School Board reserves the right to reject and and all

bids submitted. CAMERON PARISH SCHOOL BOARD By: /s/ Judith Jones RUN: March 28, Apr. 4 and 11, 2002

PUBLIC NOTICE

Sealed bids will be received by the Cameron Parish Police Jury until 10:00 A.M., April 25, 2002 in the meeting room of the Parish Government Building, 110 Smith Circle, Cameron, Louisiana, for the renovations to the Johnson Bayou Library Branch, 4586 Gulf Beach Hwy., Johnson Bayou, Louisiana.

Bid forms may be acquired by contacting the Cameron Parish Police Jury during normal business hours. Bid forms will also be available at a pre-bid conference which will be held at the site at 10:30 A.M., Tuesday, April 16, 2002.

/s/ Bonnie W. Conner BONNIE W. CONNER, SECRETARY RUN: April 4, 11 2002 (A-5)

PUBLIC NOTICE

Sealed bids will be received by Cameron Parish Police Jury until 1:30 p.m., Monday, April 29, 2002, in the meeting room of the Parish Government Building, Cameron, Louisiana, for a contract providing security at the Jetty Fishing Pier located in Cameron, Louisiana.

All bids must be submitted on bid forms which may be obtained at the Police Jury office Cameron, Louisiana, during normal business hours

BY: /s/ Bonnie W. Conner BONNIE W. CONNER, SECRETARY RUN: Apr. 4, 11, 25 (A-12)

PUBLIC NOTICE

Sealed bids will be received by Cameron Parish Police Jury until 1:30 p.m., Monday, April 29, 2002, in the meeting room of the Parish Government Building, Cameron, Louisiana, for the purchase of a used fire truck, as per specifications.

All bids must be submitted on bid forms which may be obtained at the Cameron Parish Police Jury office, Cameron, Louisiana, during normal business hours.

BY: /s/ Bonnie W. Conner BONNIE W. CONNER, SECRETARY RUN: Apr. 4, 11, 25 (A-13)

PROCEEDINGS

A regular monthly meeting for Cameron Parish Waterworks District #2 was held Tuesday, March 3, 2002 at the Hackberry Waterworks office in Hackberry, Louisiana at 7:00 p.m.

Members present were: Mr. Alton Schexnider, Mr. Donald Broussard, Mr. Richard Erickson, Mr. Darrell Duhon, and Mr. Anthony Hicks. Employees present: Mr. Jackie LaBauve. Guest: None. Mr. Schexnider called the meeting to

Mr. Broussard moved, Mr. Erickson seconded, and carried to adopt the minutes from the previous meeting.

Mr. Duhon moved, Mr. Hicks seconded and carried to adopt the following holiday and weekend duty pay sched-

SCHEDULED HOLIDAY PAY: An employee scheduled for holiday duty shall be compensated for (8) hours due for the holiday at straight time and (4) hours for holiday duty.
Should an employee be required to

work in excess of (4) hours, he/she will be payed for actual hours worked in addition to the (4) hours. Should this result in an excess of (40)

hours for the week, compensation due for actual hours worked will be computed at 1 1/2 times the regular rate. An employee may elect to receive comp time instead of overtime pay.

SCHEDULED WEEKEND DUTY: When an employee is scheduled for weekend duty he is to be compensated for (4) hours Saturday and (4) hours Sunday. Should an employee be required to work in excess of (4) hours Saturday and Sunday he/she is to be compensated for actual hours worked in addition to the (4) hours.

Should this result in an excess of (40) hours for the workweek, compensation due for actual hours worked will be computed at a 1 1/2 times the regular

An employee may elect to receive comp time instead of overtime pay.

Mr. Erickson moved, Mr. Broussard seconded, and carried to put used ditchwitch up for bid.

Mr. Broussard moved, Mr. Duhon seconded, and carried to pay all bills. Mr. Hicks moved, Mr. Erickson sec-

onded, and carried to adjourn the meet-APPROVED:/s/Alton Schexnider Alton Schexnider-President

ATTEST: /s/Richard Erickson Richard Erickson-Sec/Trea RUNS: April 11 -1 A 20

38TH JUDICIAL DISTRICT COURT PARISH OF CAMERON STATE OF LOUISIANA SUCCESSION OF NO. 300-3083 MALCOLM LYLE CRAIN NOTICE OF APPLICATION FOR AUTHORITY TO LEASE IMMOVABLE PROPERTY

Notice is hereby given that HILDA MILLER CRAIN and ALBERT JOHN CRAIN, the Co-Executors of the above captioned and entitled succession have, pursuant to the provisions of Articles 3226 and 3229 of the Louisiana Code of Civil Procedure and all other laws relative thereto, petitioned the Court for authority to lease the interest of the succession not heretofore leased in the following described immovable propersituated in Cameron Parish, Louisiana, to-wit:

Commencing at the Northeast Corner of Section 4, Township 15 South, Range 8 West, Cameron Parish, Louisiana, thence North 88 degrees 36 minutes 49 seconds West a distance of 743.33 feet; thence South 1 degree 0 minutes 5 seconds West a distance of 695-80 feet to the point of beginning.

Thence North 88 degrees 9 minutes 18 seconds East a distance of 1,252.25 feet; thence South 1 degree 0 minutes 5 seconds West a distance of 727.74 feet to a point on the North right of way line of Parish Road 357; thence South 88 degrees 20 minutes 7 seconds West a distance of 417.40 feet along said right of way line; thence South 88 degrees 2 minutes 37 seconds West a distance of 101.75 feet along said right of way line; thence South 88 degrees 15 minutes 5 seconds West a distance of 156.35 feet along said right of way line; thence South 88 degrees 17 minutes 24 seconds West a distance of 137.91 feet along said right of way line; thence South 88 degrees 12 minutes 25 seconds West a distance of 134.11 feet along said right of way line; thence South 88 degrees 8 minutes 30 seconds West a distance of 132.10 feet along said right of way line thence South 87 degrees 40 minutes 17 seconds West a distance of 70.38 feet along said right of way line; thence South 87 degrees 36 minutes 43 seconds West a distance of 55.31 feet along said right or way line; thence South 87 degrees 20 minutes 31 seconds West a distance of 46.91 feet to a point on the North right of way line of Parish Road 357; thence North 1 degree 0 minutes 5 seconds East a distance of 727.73 feet to the point of beginning; said parcel contains 20.8608 acres more or less, or 908,696 square feet.

NÓW THÉREFÖRE, in accordance with the law made and provided, notice is hereby given that the Co-Executors propose to lease the interest of the succession in the above described property to Air Logistics, L.L.C., for a period in excess of two (2) years beginning effective on or about April 1, 2002, all as set forth in the Exhibits attached to the petition filed with the Court concerning the same, and that the heirs, legatees and creditors are required to make opposition, if any they have or can, with such course within seven (7) days including Sundays and Holidays from the date whereupon the publication of

this Notice appears.
Cameron, Louisiana, this 28th day

/s/Debbie Savoie DEPUTY CLERK OF COURT RUNS: April 11 - A $21\,$

PUBLIC NOTICE of a Federal Consistency Review of a Proposed Initial Exploration Plan by Coastal Management

Section/Louisiana Department of Natural Resources for the Plan's Consistency with the Louisiana Coastal Resources Program.
Applicant: LLOG Exploration
Offshore, Inc. 433 Metairie Road, Suite

600. Metairie, Louisiana 70005. Location: Leases 23277/23278, Garden Banks Blocks

204/205. Offshore, Louisiana. Description: Exploratory activities will include the drilling, completion and

potential testing of six (6) exploratory wells. Support operations will be from an onshore base located in cameron, Louisiana. No ecologically sensitive species or habitats are expected to be located near or affected by these activi-

A copy of the plan described above is available for inspection at the Coastal Management Division Office located on the 10th Floor of the State Lands and Natural Resources Building, 625 North 4th Street, Baton Rouge, Louisiana. Office hours: 8:00 AM to 5:00 PM, Monday through Friday. The public is requested to submit comments to the Management Coastal Attention: OCS Plans, Post Office Box 44487, Baton Rouge, Louisiana 70804-4487. Com-ments must be received within 15 days of the date of this notice or 15 days after the Coastal Management Division obtains a copy of the plan and it is available for public inspection. This public notice is provided to meet the requirements of the NOAA Regulations on Federal Consistency with approved Coastal Management Programs.

RUN: April 11 - A 22 MINUTES OF A REGULAR MEET-ING OF THE LOWER CAMERON HOSPITAL SERVICE DISTRICT

The Board of Directors of South Cameron Hospital met in regular session on Thursday, February 7, 2002. members present were as follows:

Greg Fawvor, Chairman; Rick Merchant, Vice Chairman; Terry Beard, Secretary; Tim Dupont; Wayne Morris, Administrator.
Absent: Bobby Montie; Stephanie

Nunez; Wendell Wilkerson. Call to order: The meeting was called to order at 5:50 p.m. by Mr. Fawvor.

Pledge of Allegiance: Tim Dupont led the Pledge of Allegiance. Approval of Minutes: It was moved by Mr. Merchant and seconded by Mr. Dupont to dispense with the reading of minutes of the previous

meeting.Motion carried. Unfinished Business: Mr. Fawvor gave an update on the bankruptcy situation. A recently edited list of creditors was given to the Board members. All creditors with claim amounts under

\$500.00 were paid. Mr. Dupont noted Cont. on Page 7.

Board members asked Mr. Fawvor about Mr. Joe Soileau's assets. Could they be collected? Can we use them to pay creditors? Mr. Fawvor indicated that these assets would probably never be collected.

ments are made.

The matter of the trailer behind the Cameron Fire Dept. was brought up by Mr. Beard. Mrs. Boudreaux will check into this matter. Mr. Fawvor will also call auditors to see if the Board can ask for bids again. Will also have District Attorney's Office send letter to have trailer moved within 15 days.

Board Committee Meetings Finance Committee: No meeting was held January 2002.

Liaison Committee: No meeting was held January 2002.

New Business: Mr. Fawvor gave the Board an update on audit in process. A motion was made by Mr. Dupont

and seconded by Mr. Merchant to make resolution accepting the Louisiana Compliance Questionnaire. Motion Mr. Fawvor gave an up to date report

on the tax revenues. A total of \$175,001.18 was collected as of January 2002. There would probably be approximately \$21,786.73 held in protest. The board can expect another \$44,000.00 to come in as the year progresses. Mr. Morris advised the Board of a

Water Filtration System for the new dialysis unit. Will take about 5 to 6 weeks to arrive. Also will be hiring a RN to head the new unit.

Mr. Dupont asked Mr. Morris about payments to Post Bankruptcy creditors. Mr. Morris said he would start looking at invoices and get the payment process going as soon as possible

The Board discussed hiring an independent bookkeeper to handle the payment, and record keeping for Board. The Board would buy a computer and pay approximately \$250.00 per month. Mr. Morris said he would provide an office at the hospital. He also had some recommendations for candidates. The Board will discuss further at March board meeting.

Mr. Fawvor presented the following bills to the Board for consideration of

A. Sullivan, Stolier & Resor -Proceedings for bankruptcy proceedings and Malpractice.

B. Steffes, Vingiello & McKenzie, L.L.C. Bankruptcy fees \$921.37

A motion was made by Mr. Dupont and seconded by Mr. Beard to pay the

In Favor - 3 (Mr. Fawvor, Mr.

Dupont, & Mr. Beard) Opposed - 1 (Mr. Merchant) Motion Carried

A list of checks that were confiscated by the FBI was given to the Board. These checks need to be sent back to the issuing companies. This should be done via certified mail and return receipt for record purposes. A motion was made by Mr. Dupont and seconded Mr. Merchant to give Mrs. Boudreaux permission to send back all of these checks as specified and resolve this situation. Motion carried.

Mr. Morris gave the Board an up date of the Hospital and Calcasieu Oaks progress. Admissions are up and things are looking good.

There being no further business, Mr. Dupont motion to adjourn, seconded by Mr. Merchant.

Meeting adjourned at 8:00 p.m Approved this 7th day of March,

> Approval: Greg Fawvor, CHAIRMAN Lower Cameron Hospital Service

Attest: Terry Beard, Secretary RUNS: April 11 - A 23

MINUTES OF A REGULAR MEET-ING OF THE LOWER CAMERON HOSPITAL SERVICE DISTRICT

The Board of Directors of South Cameron Hospital met in regular session on Thursday, March 7, 2002. Members present were as follows:

Greg Fawvor, Chairman; Terry Beard, Secretary; Tim Dupont; Bobby Montie; Wayne Morris, Administrator. Absent: Rich Merchant, Vice hairman; Stephanie Nunez, Chairman;

Treasurer; Wendell Wilkerson. Call to Order: The meeting was called to order at 5:30 p.m. by Mr.

Pledge of Allegiance: Bobby Montie led the Pledge of Allegiance. Approval of Minutes: It was moved

by Mr. Dupont and seconded by Mr. Montie to dispense with the reading of the minutes of the previous meeting. Motion carried.

Unfinished Business: Mr. Fawvor told the Board that the Trailer behind the Cameron Fire Station had been

Mr. Fawvor gave an update on the bankruptcy proceedings. Checks have been sent out to creditors. Some checks have been sent back because of wrong address, over payment and no payment due. Mr. Fawvor will contact Art Vingiello to see how to handle these problems

Mr. Fawvor gave an update on the Tax Revenues collected up until March 2002. Total collected was \$193,014.01. transfer to Camelot are \$174,818.00 for emergency room plus an additional \$5,000.00 from 2001 taxes. The Board has \$18,196.01. Remaining from 2002 and \$1,330.55 from 2001 for building maintenance.

Also Mr. Fawvor reported that a check for \$41,618.91 was received from the Tax Collectors Office. These were protest taxes from 2001. The Board was advised to purchase a Certificate of Deposit with this money until all legalities are resolved and the money is cleared. A motion was made by Mr. Dupont and seconded by Mr. Montie to purchase a Certificate of Deposit from a local bank with the best interest rate. Motion Carried.

Board Committee Meetings. Finance Committee: No meeting was

held February 2002. Liaison Committee: No meeting was held February 2002.

New Business: Mr. Fawvor informed the Board that a resolution for the Tax mileage rate for 2002 would have to be adopted. The resolution reads as fol-

BE IT RESOLVED, that the follow- RUN: April 11 - A 25 ing mileage is hereby levied on 2002 tax roll on the property subject to taxation by the LOWER CAMERON HOSPITAL SERVICE DISTRICT:

LOWER CAMERON HOSPITAL SER-VICE DISTRICT MAINTENANCE MILEAGE: 3.66

BE IT FURTHER RESOLVED that the property administrative officials of the Parish of Cameron, State of Louisiana, be and they are hereby empowered, authorized, and directed to spread said taxes, as hereinabove set forth, upon the assessment roll of said Parish for the year 2002, and to make the collection of the taxes imposed for and on behalf of the district, according to law, and that the tax herein levied shall become a permanent lien and privilege on the property subject to taxation as herein set forth, and the collection thereof shall be enforceable in the

BE IT FURTHER RESOLVED that the foregoing resolution was read in full, the roll was called on the adoption thereof, and the resolution was adopted by the following votes:

YEAS: 4 - Greg Fawvor, Terry Beard, Tim Dupont, Bobby Montie.

NAYS: 0 ABSTAINED: 0

ABSENT: 3 - Rick Merchant, Stephanie Nunez, Wendell Wilkerson. Certificate

I hereby certify that the foregoing is a true and exact copy of a resolution adopted at a regular board meeting held on March 7, 2002 at which time a quorum was present and voting. Creole, Louisiana, the 7th day of March, 2002.

A motion was made by Mr. Montie and seconded by Mr. Dupont to adopt a budget for 2002. The budget would be \$458,281.00. Motion Carried.

A motion was made by Mr. Montie and seconded by Mr. Dupont to hire Jenny Broussard as the Board's bookkeeper for the sum of \$250.00 per month and extra pay for special projects. Motion Carried.

A motion was made by Mr. Montie and seconded by Mr. Dupont to purchase a computer system for the new bookkeeper at a cost of about \$1,300.00. Motion Carried.

The following bill was presented to the Board for approval of payment: Steffes, Vingiello, & Mckenzie, L.L.C. Bankruptcy fees \$1,866.67.

Motion was made by Mr. Montie and seconded by Mr. Dupont to pay bill. Motion Carried.

Wayne Morris gave a report to the Board on the following: The dialysis unit is still in process The water filtration system should be

in by the first week of April. The dialysis machines are in and the room is almost completed. When the water filtration unit comes the hospital will contact an architect and engineer to come in and draw up plans to be submitted for certification.

Mr. Morris will meet with the new unit tech the first week of March,. Also will have a 1 week training class on units starting April 15th.

The only problem the project faces is the hiring of a unit RN. No one has answered the earlier advertisement ran in local paper. Will probably have to go to a rotating system with another unit in the area and also help train our RN's.

If an interested party is found the following package would have to be

\$27.00 to \$30.00 Per/HR Offer Sign on Bonus Relocation Fee

June 8th a Health Fair will be held

at Hospital.

Seacor Marine wants clinic to provide stress tests for their employees. John Bridges with KPLC Television has offered some free publicity for the

hospital. Mr. Morris and staff have looked at a list of businesses in the local area. They will probably make calls on the business and ask about their needs and offer services to them.

Also, Mr. Morris wants to run another advertisement in the local paper to make the public aware of services offered by the hospital and clinic.

Reported that Dr. Hollin was doing great and worked well with Ms. Linda at the clinic. Also admissions were up; no problems and that they were working on paying off the old debts.

There being no further business, Mr. Montie made a motion to adjourn, seconded by Mr. Dupont.

Meeting adjourned at 6:45 p.m. Approved this 4th day of April, 2002

Approval: Greg Fawvor, CHAIRMAN Lower Cameron Hospital Service dis-

Terry Beard, Secretary RUNS: April 11 - A 24

PUBLIC NOTICE

Public notice of a Federal Consistency Review of a Proposed Exploration Plan by the Coastal Management Division /Louisiana Department of Natural Resources for the Plan's Consistency with the

Louisiana Coastal Resources Program. Applicant: Dominion Exploration & Production, Inc. 1450 Poydras Street. New Orleans, Louisiana 70121-6000. $Location: OCS\text{-}G\text{-}22515 \ Lease. \ West$

Cameron Block 131. Offshore, Louisiana. Control #N-7419. Description: Proposed Exploration Plan for the above area provides for the exploration of oil and gas. Exploratory activities will include drilling with completion activities. personnel will be transported by helicopter and/or cargo vessel from an onshore base located in Houma, Louisiana. Supplies and equipment will be transported by boat from an onshore base in Cameron, Louisiana. No ecologically sensitive species or habitats are expected to be

located near or affected by these activi-A copy of the plan described above is available for inspection at the Coastal Management Division Office located on the 10th Floor of the State Lands and Natural Resources Building, 625 North 4th Street, Baton Rouge, Louisiana. Office hours: 8:00 AM to 5:00 PM, Monday through Friday. The public is requested to submit comments to the Coastal Management Division, Attention: OCS Plans, Post Office Box 44487, Baton Rouge, Louisiana 70804-4487. Com-ments must be received within 15 days of the date of this notice or 15 days after the Coastal Management Division obtains a copy of the plan and it is available for public

inspection. This public notice is provid-

ed to meet the requirements of the

NOAA Regulations on Federal

Consistency with approved Coastal Management Programs.

10:00 A.M. for the following:

NOTICE TO BIDDERS SP#14181

Sealed bids will be opened and publicly read by the Purchasing Section of the division of Administration, One American Place, 13th floor, 301 Main Street (corner of North & Fourth), P. O.

Box 94095. Baton Rouge, Louisiana, at

File No. I397048, Bid No. 2165158-Inboard/Outboard Engine Mercruiser, Apr. 22. Bid proposal Engine forms, information and specifications may be obtained by accessing the bid LaPac number in www.state.la.us/osp or from the purchasing section listed above. No bids will be received after the date and hour specified. The right is reserved to reject any and all bids and to waive any informalities.

- Director of State DENISE LEA Purchasing - FAX (225)342-8688. RUNS: April 11 - A 26

PROCEEDINGS CAMERON PARISH POLICE JURY MARCH 25, 2002

The Cameron Parish Police Jury met in special session on Monday, March 25, 2002, at the Police Jury Building in the Village of Cameron, Louisiana at 5:00 o'clock P.M. The following members were present: Mr. harles Precht, III, Mr. Steve Trahan, Mr. Scott Trahan, Mrs. Norma Pinch and Mr. James Doxey; absent was Mr. Dusty Sandifer.

It was moved by Mrs. Pinch, seconded by Mr. Steve Trahan and carried, that the reading of the minutes of the previous meeting be dispensed with and approved.

It was moved by Mrs. Pinch, seconded by Mr. Steve Trahan and carried, that the Cameron Parish Police Jury does hereby declare that an emergency exists with regard to repairs needed at Bridge No. 200258, located in the Klondike community. The cost to repair the bridge is estimated to be approxitwenty thousand dollars

It was moved by Mr. Steve Trahan, seconded by Mr. Scott Trahan and carried, that the Cameron Parish Police Jury does hereby lift its hiring freeze.

It was moved by Mr. Scott Trahan, econded by Mr. Doxey and carried, that the Road Superintendent is hereby authorized, empowered and directed to hire one replacement road and bridge maintenance person for each District No. Three and District No. Five. The positions became available due to one termination and one retirement. It was moved by Mr. Steve Trahan,

seconded by Mr. Scott Trahan and carried, that the Cameron Parish Police Jury does hereby reinstate its hiring

It was moved by Mr. Steve Trahan, econded by Mrs. Pinch and carried, that the Treasurer is hereby authorized, empowered and directed to advertise for renovations at the ohnson Bayou Library Branch. There being no further business

and upon motion of Mrs. Pinch, seconded by Mr. Scott Trahan and carried, the meeting was declared adjourned. APPROVED: /s/Charles Precht, III

CHARLES PRECHT, PRESIDENT CAMERON PARISH POLICE JURY ATTEST: /s/Bonnie W. Conner

BONNIE W. CONNER, SECRETARY RUN: Apr. 11 (A 27)

PROCEEDINGS CAMERON PARISH POLICE JURY MARCH 4, 2002

The Cameron Parish Police Jury met in regular session on Monday, March 4, 2002, at the Police Jury Building in the Village of Cameron, Louisiana at 5:00 o'clock P. M. The following members were present: Mr. Dusty Sandifer, Mr. Charles Precht, III, Mrs. Norma Jo Pinch, Mr. Scott Trahan, Mr. Steve Trahan and Mr. James Doxey.

It was moved by Mr. Steve Trahan, seconded by Mr. Scott Trahan and carried, that the reading of the minutes of the previous meeting be dispensed with and approved.

It was moved by Mrs. Pinch, seconded by Mr. Sandifer and carried, that the following items shall be added to the Agenda:

7. President Authority to Sign: b. Joint Service Agreement - SW LA Convention & Visitors Bureau and Creole Nature Trail National Scenic Byway Commission.

It was moved by Mr. Sandifer, seconded by Mr. Doxey and carried, that the applications for the following permits be and the same are hereby approved with the stipulations attached by the respective Gravity Drainage Districts:

a. Sam Gary Jr. & Associates, Inc. West Johnson Bayou, T13S, R143W, Sabine Lake, (proposed dredging & location for Miami Corporation Well No. 7), Cameron Parish, Louisiana.

b. Sam Gary Jr. & Associates, Inc. -West Johnson Bayou, T13S, R143W, Sabine Lake, (proposed dredging & location for Miami Corporation Well No. 8), Cameron Parish, Louisiana.

c. Sam Gary Jr. & Associates, Inc. West Johnson Bayou, T13S, R143W, Sabine Lake, (proposed dredging & location for Miami Corporation Well No. 9), Cameron Parish, Louisiana.

d. Southwestern Energy Production Company - Grand Chenier, Section 34, T13S, R5W, (proposed two-6 inch flowlines to serve the Miami Corporation Well No. 001), Cameron Parish, Louisiana. (020307) e. Propylene Pipeline Partnership West Hackberry, Section 5, T12S,

and replace with new pipe), Cameron Parish, Louisiana. (020309) f. LLOG Exploration Chenier, Sections 11 & 14, T14S, R6W, (installing & maintaining a drill site, access road. 14'x20' bridge to drill the Miami Corporation, Location No. 1),

R12W, (emergency after-the-fact permit to remove the MLV (mainline valve) 18

ameron Parish, Louisiana. (020313) It was moved by Mrs. Pinch, seconded by Mr. Scott Trahan and carried, that the applications for the following permits be and the same are hereby approved with the stipulations setforth y the respective Gravity Drainage

a. Phillip Smith - Big Lake, Ismay Harbor Subdivision, Section 31, T12S, R9W, (proposed rip-rap), Cameron Parish, Louisiana. (020301) b. Castex Laterre, Inc.

Holly Beach, various sections in T14S, R11W, (proposed grass terracing in Second Bayou Field and East Mudd Lake), Cameron Parish. Louisiana.

(020305)c. Cameron Prairie Wildlife Refuge Gibbstown, various sections in T13S, R7W and R8W. T14S. R7W. R8W and R9W, (proposed Cameron Creole Watershed Marsh Terracing Project),

Cameron Parish, Louisiana. (020306) d. Southwest La. Convention & Visitors Bureau - North Holly Beach, Irregular Section 39 and Section 10, T13S, R10W and Sections 1 & 31, T14S, R11W, (proposed Creole Nature Trail Scenic Turnouts), Cameron Parish, Louisiana. (020310)

e. Wendell Wilkerson - Cameron, Irregular Section 65, T14S, R9W and Irregular Section 34, T15S, R9W, (proposed excavation), Cameron Parish, Louisiana. (020311) f. Cameron Parish Police Jury -

Gibbstown & Creole area, Various Sections in T13S, R7W and R8W, T14S, R7W, R8W and R9W, (proposed Cameron Creole Watershed Marsh Terracing Project), Cameron Parish, Louisiana. (020312) It was moved by Mrs. Pinch, seconded by Mr. Scott Trahan and carried,

that the application for the following permit be and the same is hereby approved with a stipulation that the applicant must use two (2) 48" culverts: Charles Lynn Bertrand - Oak Grove, Section 6, T15S, R7W, (proposed culvert placement, access road and fill

area for a cow-pen), Cameron Parish,

Louisiana. (020308) It was moved by Mr. Sandifer, seconded by Mr. Steve Trahan and carried, that Dinah Landry is hereby reappointed to serve as a member of the Ambulance Service District No. Two

It was moved by Mr. Sandifer, seconded by Mr. Steve Trahan and carried, that the Cameron Parish Police Jury does hereby accept the resignation of Edmond Trahan as a member of the Ambulance Service District No. Two Board and furthermore, that the Secretary is hereby authorized, empowered and directed to write a letter to Mr. Trahan thanking him for serving on the Board.

It was moved by Mr. Doxey, seconded by Mrs. Pinch and carried, that the President is hereby authorized, empowered and directed to sign an Intergovernmental Agreement by and between the Cameron Parish Library and the Cameron Parish Water & Sewerage District No. One.

It was moved by Mr. Sandifer, seconded by Mr. Scott Trahan and carried. that the President is hereby authorized, empowered and directed to sign a Joint Service Agreement with the Creole Nature Trail National Scenic Byway Commission and the Southwest Louisiana Convention and Visitors Bureau, thereby agreeing to keep the grounds of Site 1 and Site 4 of the reole Nature Trail Highway 27 Turnouts litter free and mowed and to maintain liability insurance on the two

It was moved by Mr. Sandifer, seconded by Mrs. Pinch and carried, that the Treasurer is hereby authorized, empowered and directed to advertise for the acceptance of bids for the sale of surplus equipment on behalf of the Fire Protection District No. Ten and the Cameron Parish Library. It was moved by Mr. Scott Trahan,

seconded by Mr. Sandifer and carried, that Lonnie Harper, P.E., is hereby authorized, empowered and directed to advertise for the acceptance of bids to chip seal parish roads.

It was moved by Mr. Steve Trahan, seconded by Mrs. Pinch and carried, that Lonnie Harper, P.E., is hereby authorized, empowered and directed to advertise for the acceptance of bids to overlay parish roads. In response to an advertisement of

bids published in the Official Journal, the following bids were received for the purchase of culverts: Bidder: Coastal Culvert & Supply,

Inc. ALUMINUM PIPE:

PIPE		PRICE
DIAMETER	GAUGE	PER FOOT
12"	16	\$ 7.46
15"	16	\$ 9.36
18"	16	\$11.38
24"	14	\$18.89
30"	14	\$24.21
36"	14	\$30.11
42"	14	\$41.76
48"	14	\$47.07
54"	12	\$63.37
60"	10	\$87.50
CORRUGATE	D ALUMIN	IUM PIPE:
ARCH SIZE	<u>GAUGE</u>	PRICE
		PER FOOT
17 X 13	16	\$10.14
21 X 15	16	\$12.12
24 X 18	16	\$14.42

10	Φ14.4∠
14	\$20.04
14	\$25.36
12	\$42.09
12	\$49.78
10	\$72.91
10	\$81.13
ATED GALVA	NIZED PIPE:
E GAUGE	PRICE
	PER FOOT
16	\$6.30
16	\$7.42
16	\$8.65
14	\$11.85
14	\$14.65
14	\$17.47
14	\$27.54
12	\$48.56
ALVANIZED	PIPE:
2/3" x 1/2" CC	RRUGATION
	14 14 12 12 10 10 10 ATED GALVA E GAUGE 16 16 16 14 14 14 14 14 14 14 12 ALVANIZED

DIAMETER PRICE PER FOOT GAUGE 16 \$4.73 16 16 \$6.98 16 \$9.21 16 \$11.50 16 \$13.74

Considering the bid of Coastal Culvert & Supply, Inc. to be the only, responsible bid, it was moved by Mr. Sandifer, seconded by Mrs. Pinch and carried, that said bid be and the same is hereby accepted. In response to an advertisement of

bids published in the Official Journal, the following bids were received for Project 2001-07: Water Control Structure near Kings Bayou. BIDDER; BASE BID; ALTERNATE A; TOTAL BID

Crain Brothers, Inc.; \$204,306; \$36,000; \$240,306 F. Miller & Sons, Inc.; 128,844; 8,000;136,844 M & C Oilfield Svc.; 183,120;

20,000; 203,120 Electric; 95,700; & M 10,000;105,700 Triple A Construction; 148,048;

10,797; 158,845 Considering the bid of M & M Electric to be the lowest, responsible bid, it was moved by Mr. Sandifer, seconded by Mrs. Pinch and carried, that said base bid, plus Alternate A, be and the same is hereby accepted.

It was moved by Mr. Steve Trahan.

seconded by Mr. Doxey and carried, that the Cameron Parish Police Jury does hereby accept the 2001-2002 Christmas Tree Project as complete and

Page 7, The Cameron Parish Pilot, Cameron, La., April 11, 2002

satisfactory. It was moved by Mr. Sandifer, seconded by Mr. Steve Trahan and carried, that the Cameron Parish Police Jury does hereby approve and accept the Capital Improvements Program, as presented by the Treasurer.

The following resolution was offered by Mr. Doxey, seconded by Mr. Sandifer and declared duly adopted: RESOLUTION

A RESOLUTION RATIFYING AND APPROVING RESOLUTION OF THE BOARD OF COMMISSIONERS OF WATERWORKS DISTRICT NO ONE OF CAMERON PARISH, LOUISIANA. BE IT RESOLVED by the Police

Jury of the Parish of Cameron, State of Louisiana, as follows:

SECTION I: Authority and approval of this Police Jury is hereby given in compliance with the constitution and Laws of the State of Louisiana to the Board of Commissioners of Waterworks District No. One of Cameron Parish, Louisiana, to adopt a proposed resolution, the title of which provides as follows: RESOLUTION

Resolution ordering and calling a special election to be held in Ŵaterworks District No. One of the Parish of Cameron, Louisiana, to authorize the levying of a tax of five and twenty-eight hundredths (5.28) mills on the dollar of assessed valuation on all property subject to taxation in said District for a period of ten (10) years, commencing in the year 2002, for the purpose of operating and maintaining said District's Water Systems within and for said District; and making application to the State Bond Commission and providing for other matters in connection therewith.

The foregoing resolution was submitted to a vote and the vote thereon was as follows:

YEAS: Charles Precht, III, Scott Trahan, Steve Trahan, Norma Jo Pinch, James Doxey, Dusty Sandifer NAYS: None ABSENT OR NOT VOTING: None

ADOPTED AND APPROVED this 4th day of March, 2002. APPROVED: /s/Charles Precht, III CHARLES PRECHT, III, PRESIDENT CAMERON PARISH POLICE JURY

ATTEST: /s/Bonnie W. Conner BONNIE W. CONNER, SECRETARY The following resolution was offered by Mr. Doxey, seconded by Mrs.

RESOLUTION STATE OF LOUISIANA

PARISH OF CAMERON WHEREAS, the Cameron Parish Waterworks District No. One and the Cameron Parish Sewerage District No. One have uniform boundaries; and

Pinch and declared duly adopted:

WHEREAS, the Cameron Parish Waterworks District No. One and the Cameron Parish Sewerage District No. One are governed by the same Board of Commissioners: and WHEREAS, the Cameron Parish

Waterworks District No. One and the Cameron Parish Sewerage District No. One have no bonded indebtedness. WHEREAS, the Cameron Parish Police Jury desires to combine user fees and ad valorem tax revenue individual-

ly generated by the Cameron Parish Waterworks District No. One and the Cameron Parish Sewerage District No. One into one joint fund; NOW, THEREFORE, BE IT RESOLVED that the Cameron Parish Police Jury does hereby urge and request the Legislative Delegation to revise Act 819 of the 2002 Legislature to allow the Cameron Parish

Waterworks District No. One and the Cameron Parish Sewerage District No. One to be combined into one utilit trict, entitled Cameron Parish Water and Sewerage District No. One. ADOPTED AND APPROVED this

4th day of March, 2002. APPROVED: /s/Charles Precht, III CHARLES PRECHT, III, PRESIDENT CAMERON PARISH POLICE JURY ATTEST: /s/Bonnie W. Conner

BONNIE W. CONNER, SECRETARY The resolution attached hereto and identified as Exhibit A was offered by Mr. Sandifer, seconded by Mr. Scott Trahan and declared duly adopted. The following amendment to the Coastal Zone Management Ordinance

by Mrs. Pinch and declared duly adopt- $\begin{array}{c} \text{Chapter 5 1/2} \\ \text{COASTAL ZONE MANAGEMENT} \end{array}$ ARTICLE I. GENERAL PROVISIONS

was offered by Mr. Sandifer, seconded

Sec. 5 1/2-10. General Permits (a) The following activities will qualify for a general permit and will exempt the applicant from the public notice requirement.

(1) GP-8 - Christmas tree projects (2) GP-11 - Mitigation projects for permitted projects
(3) GP-13 - Maintenance dredging

of existing canals used for management of installation and maintenance of util-(4) GP-15 - Maintenance dredging

slips (5) GP-17 - Small dredge restoration operations (6) GP-18 - For use with private residences: driveways, storage buildings,

of existing navigation channels and

etc. dredge for boatslips, bulkheads (7) GP-23 - Maintenance of existing trenasses Reference is made to the Louisiana Coastal Resources Program Appendix CL "Rules and Procedures for Coastal Use Permits" Part V General Permits.

The following amendment to the Roads and Drainage Ordinance was offered by Mr. Steve Trahan, seconded by Mr. Doxey and declared duly adopt-Chapter 19

ROADS AND DRAINAGE ARTICLE I. IN GENERAL Sec. 19.4. Procedure for acceptance of new roads and bridges. (a) The following are the requirements for accepting new roads and

bridges into the parish road system: ADD: (7) Roads and bridges shall be in accordance with the American Association of State Highway and Transportation Officials "Guidelines for Geometric Design of Very Low-Volume Local Roads (ADT (400) 2001)

It was moved by Mr. Steve Trahan, seconded by Mr. Doxey and carried, that the Cameron Parish Police Jury does hereby accept and approve the Cameron Parish Recycling Plan, as presented by the Administrator.

It was moved by Mrs. Pinch, seconded by Mr. Doxey and carried, that the Cameron Parish Police Jury shall enter into a contract by and between the Cameron Parish Police Jury and Sammie Faulk to provide services as a Sales Representative for Cameron Parish; and furthermore, that the President is hereby authorized, empow-

ered and directed to sign said contract. It was moved by Mr. Steve Trahan, seconded by Mr. Scott Trahan and carried, that the Treasurer is hereby authorized, empowered and directed to pay the February, 2002 bills.

It was moved by Mr. Scott Trahan, seconded by Mr. Doxey and carried, that the following item shall be added to the agenda:
22. Resolution - State Bond

Commission approval to borrow funds -Fire Dist. No. 7 The following resolution was

offered by Mr. Scott Trahan, seconded by Mr. Doxey and declared duly adopt-RESOLUTION

STATE OF LOUISIANA PARISH OF CAMERON

WHEREAS, Cameron Parish Police Jury desires to purchase a fire truck on behalf of Cameron Parish Fire Protection District No. Seven;

WHEREAS, Cameron Parish Fire Protection District No. Seven collects a 4.22 mill ad valorem tax to support the District, which will bring in approximately twenty-two thousand dollars (\$22,000) per year; NOW, THEREFORE, BE IT RESOLVED, that the Cameron Parish

Police Jury in regular session convened on this 4th day of March, 2002, does hereby declare its intention to request permission of the Louisiana State Bond Commission to borrow funds in an amount not to exceed ninety thousand dollars (\$90,000). It is agreed that said funds will be secured by the Cameron Parish Fire Protection District No. Seven Maintenance Fund and are to be paid at an annual interest rate of not more than 6.50% over a period not to

exceed ten (10) years.
ADOPTED AND APPROVED this 4th day of March, 2002.

APPROVED: /s/Charles Precht, III CHARLES PRECHT, III, PRESIDENT CAMERON PARISH POLICE JURY

There being no further business, on motion of Mrs. Pinch, seconded by Mr. Sandifer and carried, the meeting was declared adjourned. APPROVED: /s/Charles Precht, III

CHARLES PRECHT, III, PRESIDENT

CAMERON PARISH POLICE JURY

BONNIE W. CONNER, SECRETARY

ATTEST:

ATTEST:

/s/Bonnie W. Conner

/s/Bonnie W. Conner BONNIE W. CONNER, SECRETARY EXHIBIT A The following resolution was offered by Dusty Sandifer, seconded by

Scott Trahan, and adopted by the following vote: Yeas: Dusty Sandifer, Scott Trahan, Steve Trahan, Norma Pinch, James Doxey, Charles Precht, III.

Nays: None. Absent: None.

RESOLUTION A resolution authorizing an indemnity and hold harmless agreement with Sabine State Bank and Trust Company, purchaser of \$295,000 of General Obligation Bonds, Series 2000 of Cameron Fire Protection District No. 7 of the Parish of Cameron, Louisiana, for the re-issuance of a money order in the amount of \$5,500, representing the good faith deposit portion of the purchase price of said Bonds.

WHEREAS, Sabine State Bank and Trust Company of Many, Louisiana ("Sabine Bank"), submitted the best bid and was awarded the sale of \$295,000 of bonds of Fire Protection District No. of the Parish of Cameron; and WHEREAS, the bonds were delivered and paid for by the Sabine Bank

by wire transfer and by a \$5,500 good

faith deposit in the form of a bank money order No. 074395 dated November 2, 2000. which money order was apparently lost; and WHEREAS, in consideration for the District agreeing to indemnify Sabine Bank against loss resulting from a double payment of the \$5,500 the Sabine Bank has agreed to issue an additional check or money order for payment to the District for the sum of

good faith check which was credited to the purchase price of the said bonds; NOW. THEREFORE. BE IT RESOLVED by the Police Jury of the Parish of Cameron, Louisiana, acting as the governing authority of Cameron Fire Protection District No. 7 of the Parish of Cameron, Louisiana (the

\$5,500, representing Sabine Bank's

"Governing Authority"); as follows: SECTION 1. The Indemnity Agreement (the "Indemnity Agreement") between Cameron Protection District No. 7 of the Parish of Cameron, Louisiana (the "Fire District") and Sabine State Bank and Trust Company ("Sabine Bank"), dated as of March 4, 2002, in the form attached hereto as Attachment B, is hereby authorized and approved.

SECTION 2. The Fire District shall have no liability under the Indemnity Agreement unless the original bank money order is fraudulently negotiated, causing Sabine Bank to have to pay the \$5,500 twice, in which event the Fire District would be subrogated to all rights of action against any party responsible for fraudulent presentment and negotiation of the original \$5,500 money order.

SECTION 3. This resolution shall take effect immediately upon its adop-

And the resolution was declared adopted on this 4th day of March, 2002. /s/Bonnie W. Conner BONNIE W. CONNER, SECRETARY /s/Charles Precht, III CHARLES PRECHT, III, PRESIDENT

RUN: Apr. 11 (A 28)

PUBLIC NOTICE LOUISIANA DEPARTMENT OF ENVIRONMENTAL QUALITY OFFICE OF ENVIRONMENTAL SER-VICES, PERMITS DIVISION REQUEST FOR PUBLIC COMMENT

ON A DRAFT WATER DISCHARGE PERMIT DOMINION NATURAL GAS STOR-AGE, INC. HACKBERRY BRINE FACILITY

HACKBERRY, CAMERON PARISH, LOUISIANA LA0114707/AI52467 The Louisiana Department of Environmental Quality-Office of Environmental Services, (LDEQ-OES),

Cont. on Page 8.

LEGAL NOTICES Cont. from Page 7.

Permits Division is providing notice that a draft permit has been prepared for Dominion Natural Gas Storage, Inc., Hackberry Brine Facility, 445 West Main Street, Clarksburg, West Virginia 26301 for the issuance for the first time of a Louisiana Pollutant Discharge elimination System (LPDES) permit (LA0114707). This facility was previously under the ownership of Olin Corporation. This draft supersedes and replaces the previous Olin-Hackberry Facility draft permit public noticed on July 19, 2001, in the Cameron Parish Pilot. The facility is located at 203 Clarapha Road, Hackberry, Cameron Parish, Louisiana.

The principal discharge from this existing source is made into Kelso Bayou, waters of the state classified for primary contact recreation, secondary contact recreation, and fish and wildlife propagation. Under the Standard Industrial Classification (SIC Code) 2819, the applicant proposes to discharge diluted brine from an existing former brine producer.

During the preparation of this permit, it has been determined that this discharge will have no adverse impact on the existing uses of the receiving waterbody. As with any discharge, however, some change in existing water quality may occur. A statement of basis is available.

The LDEQ-OES, Permits Division, has reviewed the application and made a preliminary determination of approval. The public may submit written comments relative to the issuance of this permit to Ms. Carolyn Laney, Environmental Assistance Division, Post Office Box 82135, Baton Rouge, LA 70884-2135. A public hearing will be held if the Office finds a significant degree of public interest. All comments received by 12:30 p.m., Tuesday, May 14, 2002 will be considered prior to a final permit decision. LDEQ will notify the applicant and each person who has submitted written comments or requested notice of the final permit decision. All correspondence should specify reference numbers LA0114707 and AI52467.

The application, draft permit, and statement of basis may be examined at the LDEQ Public Records Center, Room 4400, 7290 Bluebonnet, Baton Rouge, Louisiana. Viewing hours are 8:00 a.m. to 4:30 p.m., Monday through Friday, except holidays. Additional information may be obtained from Mr. Brian Delaune, LDEQ, Permits Division, Petrochemical Unit, Group 2, (225)765-

Persons wishing to be included in the mailing list for permitting action on Dominion Natural Gas Storage, Inc. should contact Ms. Carolyn Laney at the above address or (225)765-5157. RUNS: April 11 - A 30

CAMERON PARISH GRAVITY DRAINAGE DISTRICT NO. 7 205 MIDDLE RIDGE ROAD CAMERON, LOUISIANA 70631 MINUTES

February 21st, 2002 Meeting called to order by President

Magnus McGee. Present were: Magnus McGee, Ivan Barentine, Curtis Trahan, Rogerest Romero.

Absent: Carroll Trahan. Guests were: Lonnie Harper, Chris

Pease, Wm. Lloyd Badon, Rodney Guilbeaux. Motion to accept minutes of meeting

January 17th, 2002 made by: Rogerest Romero, 2nd by curtis Trahan, passed. Motion to review & pay bills by: Curtis Trahan, 2nd by Rogerest

Romero, passed. Permits approved: Motion by: Curtis Trahan, 2nd by Rogerest Romero,

Permits: Public Notice - Gravity #7 - Sec 32, T15S, R15W - #LCUP 020106,

Proposed water control structure in Johnson Bayou Area. Public Notice - Dore Energy Corp, south of Starks Canal in T14S, R13W &

T14S, R14W maintain existing trenass system of 912,055'. LCUP # 020302 - Sam Gary Jr. & Associates, Inc - Sabine Lake, T13S,

R14W - Proposed Dredging and location, Miami Corp Well #7.

LCUP # 020303 - Sam Gary Jr. & Associates, Inc - Sabine Lake, T13S, R14W - Proposed Dredging and location, Miami Corp Well #8. LCUP # 020304 - Sam Gary Jr. &

Associates, Inc - Sabine Lake, T13S, R14W - Proposed Dredging and location, Miami Corp Well #9. LCUP #020305 - Castex-Laterre, Inc.

- various sections in T14S, R11W - 2nd Bayou Field East Mud Lake - grass ter-

Letter from La. Dept. of Wildlife & Fisheries asking that GDD#7 22576 be held in abevance Until interagency

meeting/field trip can occur. Salinity readings S.W.L.R. (Chris Pease) and G.D.D. #7 (LLOYD

BADON). Update on proposed structure east of

Light House Bayou. Election of officers for year 2002 held. president - Magnus McGee, Vice

President - Carroll Trahan, Secretary-Treasurer-Ivan Barentine. 4 wheeler purchased from Honda of

Lake Charles (Honda ATV Fourtrax 4X4 Rancher). Update on Marsh Machine repairs

(almost complete).

East Sabine Lake HR Project meeting Jan. 23rd in Lafayette at 9:30 a.m. by Chris Pease. Project was divided into two separate parts (terracing and small projects-major stuff later).

No update #001207 GDD#7 for earthen plug in borrow canal. Update maintenance of ditch North side of La. Hwy 27/82 Holly Beach to

Calcasieu Channel. Update on Drainage Problem N of Hwy 82 west of churches, Lonnie

Harper displayed 5 3' X 4' maps of area, discussed problems and possible solutions. He proposed lateral maintenance in Johnson Bayou area Sec 5, T15S, R14W, permit presented, but will make an amendment to cover flaps. Update proposed earthen closures &

cleanout of 1st Bayou N of Holly Beach. Clay Midkiff of NRCS and Tim Allen of Castex-Laterre are to be invited to next meeting.

Update on sewer system (being repaired-Jimmie Billiot repaired electrical portion-waiting on new float). Jimmie Billiot will update lights in shop, going to mercury vapor.

CD 4559800 at CSB matures Feb. 26th, 2002. Motions by Curtis Trahan, 2nd by rogerest Romero, PASSED, that amount plus interest be invested with Edward Jones on Feb. 27th, 2002.

Ad Valorem received (2001 paid

under protest) & deposited in CSB Reserve Account.

Pre-Employment Physical on employee Wm. Lloyd Badon held Mon. Feb. 18th, 2002.

Smith Bayou outlet to Gulf of Mexico opened. Chris Pease reported on Region 4 (RPT) meeting Feb. 28th 1-3 p.m. at

Rockefeller refuge. LSU Ag Center meeting at Cameron Prairie Refuge Wed. Feb. 20th, 1 p.m. by Chris Pease.

CWPPRA task force meeting in Lafayette Tues. April 16th.
Motion to support the Oyster Bayou
Project for CWPPRA by curtis Trahan,

2nd by Rogerest Romero, PASSED. Next meeting to be thursday March 21st., 2002 at 6:30 p.m. at Board Office at 205 Middle Ridge Road in Johnson

Bayou. Motion to adjourn by: Rogerest Romero, 2nd by: Ivan Barentine, PASSED.

ATTEST: /s/Rod Guilbeaux /s/Magnus W. McGee MAGNUS W. MCGEE, PRESIDENT GRAVITY DRAINAGE DIST #7 RUNS: April 11 - A 32

CAMERON PARISH WATERWORKS

DISTRICT NO. 7 Cameron Parish Waterworks District No. 7 met in regular session on January 16, 2002 at 5:00 P.M. at the Waterworks District Office in the Village of Creole, Louisiana. Members present: Guy Murphy Jr., Sandra Ford and Jude OFFICE NO. 337-775-8111 Primeaux. Members absent: Wilson Conner and Daniel Dupont. Guest: Danny Harper.

The meeting was called to order, and the Pledge of Allegiance was recited. it was moved by Guy Murphy Jr., sec-

onded by Jude Primeaux and carried, that the minutes of the previous meeting be dispensed with and approved.

Jude Primeaux made a motion to accept and approve Estimate #10 from Hartec Corporation and Lonnie Harper pending U.S.D.A. approval, it was seconded by Sandra Ford, and carried.

/s/Daniel Dupont Daniel Dupont, Vice-President RUNS: April 11 - A 33

CAMERON PARISH WATERWORKS

DISTRICT NO. 7 Cameron Parish Waterworks District No. 7 met in regular session on December 5th, 2001 at 5:00 P.M. at the Waterworks District Office in the Village of Creole, Louisiana. Members present: Daniel Dupont, Guy Murphy Jr., Sandra Ford and Jude Primeaux. Members absent: Wilson Conner. Guest: Danny Harper and Sallie

Sanders. The meeting was called to order, led everyone in the Pledge of Allegiance, and called roll

It was moved by Guy Murphy Jr., seconded by Jude Primeaux and carried, that the minutes of the previous meeting be approved.

Guy Murphy, Jr. made a motion to extend the contract with Hartec Corporation, 54 days due to weather conditions, it was seconded by Sandra Ford and carried pending Ms. Sallie Sanders conversation with Gerard

Labat and Lonnie Harper. Jude Primeaux made a motion to change the December regular meeting to the 17th, because of the holidays, it was seconded by Guy Murphy, Jr. and

Sandra Ford made a motion to adjourn, it was seconded by Guy

Murphy, Jr. and carried. /s/Daniel Dupont Approved Daniel Dupont, Vice-President

RUNS: April 11 - A 34

CAMERON PARISH WATERWORKS DISTRICT NO. 7

Cameron Parish Waterworks District No. 7 met in regular session on February 5th, 2002 at 5:00 P.M. at the Waterworks District Office in the Village of Creole, Louisiana. Members present: Wilson Conner, Daniel Dupont, Guy Murphy Jr., Sandra Ford and Jude Primeaux. Guest: Scott Trahan, Sallie Sanders, John Temple

and Carolyn Harper. Wilson Conner called the meeting to order, led everyone in the Pledge, and

called roll. Sallie Sanders discussed extending the contract with Hartec, and thought that in lieu of extending the contract they would make all hook-ups at their

expense. Jude Primeaux made a motion for the Water District to pay for material and let Hartec hook-up all individual taps in lieu of the 120 day extension pending Hartec officials agreeing. It was seconded by Guy Murphy Jr. and

carried. It was moved by Daniel Dupont, seconded by Jude Primeaux and carried,

that the meeting be adjourned. /s/Daniel Dupont Approved

Daniel Dupont, Vice-President RUNS: April 11 - A 35

CAMERON PARISH WATERWORKS DISTRICT NO. 7

Cameron Parish Waterworks District No. 7 met in regular session on November 14th, 2001 at 5:00 P.M. at the Waterworks District Office in the Village of Creole, Louisiana. Members present: Wilson Conner, Daniel Dupont, Guy Murphy Jr., Sandra Ford and Jude Primeaux. Guest: Lonnie Harper, Laurie London and Scott

Wilson Conner called the meeting to order, led everyone in the Pledge, and called roll.

It was moved by Daniel Dupont, seconded by Jude Primeaux and carried, that the minutes of the previous meeting be dispensed with and approved.

Jude Primeaux made a motion to accept the financial statement, it was seconded by Guy Murphy, Jr. and car-

Jude Primeaux made a motion to accept and approve Estimate #8 from Hartec Corporation for \$21,953.04 pending USDA approval, it was seconded by Daniel Dupont and carried.

Daniel dupont made a motion to pay Lonnie Harper \$5332.46 for Estimate #8, it was seconded by Guy Murphy, Jr. and carried.

Laurie London gave the board the letter from the Fire Marshall & discussed the LCDBG Grant.

Guy Murphy, Jr. made a motion for Daniel Dupont to attend the Water Quality Technology Conference in Alexandria, since Jennings Clark was busy with the construction crews and would not be able to attend, itwas seconded by Sandra Ford and carried.

Daniel Dupont made a motion to pay the bills, it was seconded by Guy Murphy, Jr. and carried.

Sandra Ford made a motion to adjourn, it was seconded by Daniel Dupont and carried.

/s/Daniel Dupont Approved Daniel Dupont, Vice-President

ADVERTISEMENT FOR BIDS Sealed proposals for the construction of the following project will be received by the Cameron Parish Gravity Drainage District Number 9, Cameron Parish, Louisiana until 6:00 PM on 7 May 2002 at the Hackberry Recreation Center, 1250 Recreation Circle, Hackberry, LA 70645 (337-762-3346)

RUNS: April 11 - A 36

Project number: 2002-05 Drainage Improvements associated with parish Roads 661 and 662, Hackberry, LA

The rules and regulations for the State Licensing Board for contractors will apply; the contract being classified II. Highway, street and bridge con-

struction 9: Earthwork, drainage and

levees or 11: Culverts and drainage structures Proposal forms will not be issued later than 24 hours prior to the hour and date set for receiving proposals.

are available at the office of Lonnie G. Harper & Associates, Inc., Post Office Box 229, Grand Chenier, Louisiana 70644-0229 (337)538-2574. Plans and specifications may be inspected upon deposit of \$50.00 per set. Bids must be submitted on proposal forms provided by the engineer. Official action will be taken at the regularly scheduled Cameron Parish Gravity Drainage District 9 meeting. The Cameron Parish Gravity Drainage District

Every bid submitted shall be accompa-

nied by a certified check or bid bond in

the amount of 5% of the bid and shall be

made payable to the Cameron Parish

Full information and proposal forms

Gravity Drainage District Number 9.

any or all the proposals and to waive informalities. Cameron Parish Gravity Drainage district no. 9

Number 9 reserves the right to reject

/s/Blaine Johnson, Chairman RUNS: April 11, 18, 25, May 2 - A 37

NOTICE

The Johnson Bayou Recreation Center will be bidding off a computer "as is". Anyone interested needs to submit bids in a sealed envelope to the recreation center by May 9, 2002. RUNS: April 11, 18, 25, May 2 - A 40

JAMES R. SAVOIE CAMERON PARISH P.O. BOX 1250 CAMERON, LOUISIANA 70631 FAX NO. 337-775-7495

April 8, 2002 STATE OF LOUISIANA

PARISH OF CAMERON

BE IT KNOWN THAT I, JAMES R. SAVOIE, SHERIFF AND EX-OFFICIO TAX COLLECTOR FOR THE PARISH OF CAMERON, STATE OF LOUISIANA, IN ACCORDANCE WITH THE LAW, DO HEREBY CERTIFY THE FOLLOWING:

THAT THE ATTACHED LIST IS A TRUE AND COMPLETE LIST OF ALL TAX DEBTORS OWING DELINQUENT TAXES ON MOVABLE/IMMOVABLE PROPERTY FOR THE YEAR 2001.

THAT I HAVE MAILED CERTIFIED NOTICES, WITH RETURN RECEIPT REQUESTED, TO EACH DELINQUENT TAX DEBTOR AS REQUIRED BY R.S. 47:2180.

THAT THE TAXES FOR 2001 ON THE ATTACHED

THAT THE TAXES FOR 2001 ON THE ATTACHED LIST OF ASSESSMENTS ARE STILL DUE AND UNPAID.
THIS LIST IS COMPILED AND RECORDED IN THE OFFICE OF

THE CLERK OF COURT, CAMERON PARISH, LOUISIANA IN ACCORDANCE WITH LA. REVISED STATUE 47:2180 AND SHALL BE RECEIVED BY THE COURTS AS EVIDENCE.

James R. Sansie JAMES R. SÁVOIE, SHERIFF AND EX-OFFICIO TAX COLLECTOR

DATED: April 8, 2002 WITNESSES: Believa K. Dockins Carlatt. Richard

> $\underline{P} \ \underline{A} \ \underline{R} \ \underline{I} \ \underline{S} \ \underline{H} \quad \underline{T} \ \underline{A} \ \underline{X} \quad \underline{S} \ \underline{A} \ \underline{L} \ \underline{E}$ MOVABLE AND IMMOVABLE PROPERTY

PARISH OF CAMERON

VERSE DELINQUENT TAX DEBTORS OFFICE OF SHERIFF AND EX-OFFICIO TAX COLLECTOR - PARISH OF CAMERON

amount of taxes advertised does not include interest and advertising cost. Call 337-775-5826 for the total amount due.

All taxes paid after April 1, 2002 must be paid with cash, money order or cashier's check. No personal checks will be accepted after that date.

By virtue of the authority vested in me by the constitution and the laws of the State of Louisiana, I will sell at the principal front door of the courthouse in which the Civil District court of the Parish of Cameron is held, within the legal hours of judicial sale beginning at 11:00 A.M. on

WEDNESDAY, MAY 15, 2002

and continue on each succeeding day until said sale is completed, all movable and immovable property on which taxes are now due to the Parish of Cameron, as well as all other taxes in the year 2001 together with interest thereon from the first day of January 2002 at the rate of twelve percent per annum, one percent per month, or any part thereof until all

costs are paid. The names of such delinquent tax payers, the amount of taxes due by each on the assessment rolls for said year, the movable and immovable property assessed to each to be offered for sale are as follows, to-wit:

WARD 1 RESIDENT 0100001200.00

\$413.76 WITH INTEREST AND COST TO BE ADDED. IMPS-NON HZS 1950 OTHER LOTS

HOUSE FROM WINSTON BENOIT (#211200 678-673)(#230473 766-148)
COM AT A PT ON N R/W LINE OF LA HWY 82 A DIST OF 169 FT N 76 DEG OO MIN OO SECS
W FROM E LINE OF SEC 50 T15S R5W, N 76 DEG OO MIN OO SECS W 50 FT ALDNG SAID
HWY 82, N 14 DEG 17 HIN 24 SECS E 100 FT, S 76 DEG OO MIN OO SECS E 50 FT, S 14
DEG 17 MIN 24 SECS W 100 FT TO THE PT OF COM (#255669 879-27 & CORRECTED #256642

0100015300.00 % DALTON MILLER 2612 TUPELD ST LAKE CHARLES LA 70601 TAYES OHER ARE \$4.52 WITH INTEREST AND COST TO BE ADDED. BRACK MARSH 30

* TOTAL ACRES: 4.5 ACS.
AN UND 1/8 INT IN THE FOLL: E/2SW/4ME/4, E/2NW/4SE/4 SEC 19 T15S R3W. (JOHN F. MILLER TRACT). (INT SOLD UNDER #87776 & INCL IN THIS ASS'MT). (#259721 894-323 ALGA & PEARL MILLER TO NICOLE ADAMS & INCLUDED IN THIS ASS'T)

Certify No. 71024352080000345619 0100018200.00 3650 BAY STREET JACKSON MS 39213-5509 TAXES OWED ARE \$83.53 WITH INTEREST AND COST TO BE ADDED. мов ном-но н/з 1983 14 X 60 CRIMSON MOBILE HOME ON LAND OF WILFRED BROUSSARD 0101014400.00 \$50.11 WITH INTEREST AND COST TO BE ADDED. TAXES OWED ARE

SUBD LOTS 450
LOT 16 BLK A OF LAKESIDE SUB IN N/2 SEC 2 7128 R4W (#194531 591-683). (T/SALE #231032) (REDEMPTION #238628 807-305) MALLARD BAY LANDING INC 209 CHETICAMP DR Certify No. 71024352080000345831 LAFAYETTE LA 70506 0101035100.00

\$11.69 WITH INTEREST AND COST TO BE ADDED. TAXES OWED ARE CLASS IV FRESH MARSH

CLASS IV
FRESH MARSH

* TOTAL ACRES: 7.31 ACS.
COM AT AM EXISTING 1/2" PIPE MARKING THE NE COR OF SEC 10, S 0 DEG 11 MIN 38 SEC W 762.01 FT TO A SET 1 1/4" GALV PIPE, THE PT OF REG & NE COR OF HEREIN DES TRACT, S 0 DEG 11 MIN 58 SECS W 554.54 FT TO AN EXISTING 1" PIPE, SE COR HEREIN DESCRISED TRACT, N 89 DEG 50 MIN 22 SECS W 681.90 FT TO INTERSECTION OF N'LY R/W LIME OF INTRACOASTAL CAMAL & CENTERLINE OF AN EXISTING DAG SLIP, SW COR OF HERE IN DES TRACT, N 20 DEG 10 MIN 12 SECS E ALONG APPARENT CENTERLINE OF SAID BOAT SLIP 486.13 FT, NW COR OF HEREIN DES TRACT, N 92 DEG 50 MIN 53 SECS E ALONG SAID BOAT SLIP FOR A DISTANCE OF 151.08 FT, N 70 DEG 45 MIN 24 SECS E ALONG SAID BOAT SLIP FOR A DISTANCE OF 151.08 FT, N 70 DEG 45 MIN 24 SECS E ALONG SAID BOAT SLIP DES GOF HEREIN DES TRACT & CONTG 6.93 ACS M/L & LOC IN NE/4 SEC 10 T13S R3W.
COM AT AN EXISTING 1/2" PIPE MARKING THE NE COR OF SEC 10, S 89 DEG 57 MIN 40 SECS W ALONG M LINE OF SAID ME/4 528.74 FT TO AN EXISTING 1/2" PIPE, S 00 DEG 16 MIN 58 SECS W 18.42 FT TO A SET 1 1/4" CALV PIPE TO PT OF BEG & NE COR OF HEREIN DES TRACT, S 0 DEG 16 MIN 58 SECS W 662.93 FT TO A SET 1 1/4" GALV PIPE, THE SE COR OF HERE IN DES TRACT, N 89 DEG 45 MIN 24 SECS W 402.40 FT TO A SET 1 1/4" GALV PIPE, THE WE COR OF HERE IN DES TRACT, N 89 DEG 57 MIN 40 SECS W 640.40 FT TO A SET 1 1/4" GALV PIPE, THE NU COR OF HEREIN DES TRACT, N 99 DEG 57 MIN 40 SECS E 661.21 FT TO A SET 1 1/4" GALV PIPE, THE NU COR OF HEREIN DES TRACT, N 99 DEG 57 MIN 40 SECS E 661.21 FT TO A SET 1 1/4" GALV PIPE, THE NU COR OF HEREIN DES TRACT, N 99 DEG 57 MIN 40 SECS E 661.21 FT TO A SET 1 1/4" GALV PIPE, THE NU COR OF HEREIN DES TRACT, N 99 DEG 57 MIN 40 SECS E 661.21 FT TO A SET 1 1/4" GALV PIPE, THE NU COR OF HEREIN DES TRACT, N 99 DEG 57 MIN 40 SECS E 661.21 FT TO A SET 1 1/4" GALV PIPE, THE NU COR OF HEREIN DES TRACT, N 99 DEG 57 MIN 40 SECS E 661.21 FT TO A SET 1 1/4" GALV PIPE, THE NU COR OF HEREIN DES TRACT, N 99 DEG 57 MIN 40 SECS E 661.21 FT TO A SET 1 1/4" GALV PIPE, THE NU COR OF HEREIN DES TRACT,

(LESS 8.691 ACS IN SEC 10 TO TALEN LANDING II INC & ASS'D TO THEM \$251584 862-5) 0101062100.00

\$13.99 WITH INTEREST AND COST TO BE ADDED.

FRESH MARSH * TOTAL ACRES: 6 ACS. AN UND. 1/8 INT IN AN UND 2/5 INT IN AND TO THE FOLL: S/2NE/4 AND NN/4SE/4 SEC 10 T128 RAM., NN/4NN/4 SEC 15 T12S RAW *109166 217-583. (*270034 928-474 T/SALE) (*270846 931-551 REDEMPTION)

WARD 2 DOXEY JOHN P 0200022800.00 Certify No. 71024352080000346029 2510 PICKERTON DEERPARK TX 77536 TAXES OWED ARE \$135.11 WITH INTEREST AND COST TO BE ADDED. 160 154 144 120 320 CLASS III-W

TAXES OWED ARE

IMPS-NON H/S 320

** TOTAL ACRES: 44.11 ACS.
** N UND 1/5 INT IN THIS ENTIRE ASS'T:
COH AT HE COR SEC 12 1158 R6W, 8 384 FT TO NE LINE OF SEC 37, N 76 DEG W 382
FT, N 67 DEG W 782 FT TO N LINE SEC 12 T158 R6W, E ON N LINE SEC 12 1064 FT TO
NE COR SEC 12 A PT OF COM CONTG 5.04 ACS. COM AT A PT ON E LINE SEC 12 T158
R6W 384 S OF NE COR SEC 12, SD FT BEING ON N LINE SEC 37, S 1672.5 FT TO S LINE
SEC 37, N 74 DEG W 702 FT ON S LINE SEC 37, N 20 DEG E 1596 FT TO N LINE SEC 37,
SE FOLL N LINE SEC 37 TO BEG. COM AT A PT ON W LINE SEC 7 T158 R5W & E LINE
SEC 12 T158 R6W SD PT OF COM BEING 384 FT S OF NW COR SD SEC 7 T158 R5W OM N
LINE SEC 37, S 1672.5 FT TO S LINE SEC 37, S 74 DEG E 550 FT ON SAID S LINE
SEC 37, N 20 DEG E 1472 FT TO N LINE SEC 37, N 61 - 3/4 DEG W 248 FT, N 79 DEG W
726 FT, N 76 DEG W 148 FT ON H LINE SEC 37, TD PT OF COM. (LAST 2 TRACTS CONTG
44.77 ACS) LESS 1 AC SOLD TO MORMAM MCCALL FRL NW/4 SEC 7 T158 R5W LYING N
IRR SECS 37 & 40 T158 R5W & CONTG 36.73 ACS M/L DES AS FOLL: COM AT NW COR SEC
7 T158 R5W, E ON N LINE SEC 7 2681 FT, S 243 FT TO N LINE IRR SEC 40, N 62 DEG

W 323 FT, \$ 70 DEG W 330 FT, \$ 34 DEG W 594 FT, \$ 25 DEG W 396 FT TO NE COR IRR SEC 37, N 51 3/4 DEG W 849 FT, N 68 DEG W 726 FT, N 7 DEG W 145 FT TO N LINE SEC 7 T158 R5M, N TO HW COR SEC 7 T158 R5M A PT OF BEG. FR 152 SW1/4 SEC 6 T158 R5M LYING 8 OF BAYOU PORTIE, CONTG 48.90 ACS DES AS FOLL: COM AT SW COR OF SD SEC 6, T158 R5M, N 1320 FT, E 348.0 FT TO BAYOU PORTIE, SE'LY DIR ALONG REAMBERS OF SD BAYOU PORTIE TO E LINE OF 8D FRL 5/25W1/4 SEC 6, \$ 30 FT TO SE COR OF SD FRL 5/25W1/4 SEC 6, \$ 30 FT TO SE COR OF SD FRL 5/25W1/4 SEC 6, \$ 30 FT TO SE COR OF SD FRL 5/25W1/4 SEC 6, \$ 30 FT TO SE COR OF SD FRL 5/25W1/4 SEC 6, \$ 30 FT TO SE COR OF SD FRL 5/25W1/4 SEC 6, \$ 1158 R5W (411676) 245-255)

THE E/2 OF THE FOLL: COM ON S LINE OF SEC 37 T158 R5W AT A PT 6 ACS M1/2 W OF SW COR OF THE E 20 ACS OF SAID SEC 37 T158 R5W, THENCE IN A W1LY DIR ON A PARALLEL LINE WITH THE W LINE OF SD SEC 37 TO THE N LINE OF SD SECS, THENCE IN A SE'LY DIR FOLLOWING THE NIE OF SD SEC 37 TO THE N LINE OF SD SECS, THENCE IN A SW'LY DIR AND PARALLEL WITH THE W LINE OF SD SEC 37 TO PT OF BEG, LESS 3/4 AC IN SE COR THEREOF SOLD FOR A CEMETERY. E/25E/A SEC I TISS R5W, THENCE AND SIDNEY V RICHARD FROM ISAAC VAUGHAN, BD N BY MERRENTAU RIVER, W BY PROPERTY OF VAUGHAN AND FUB RD, S BY PROPERTY OF ANDREW LABBOYE. E BY PROPERTY OF FOAGACHAN TISS R6W, BEG AT ME COR OF DELMA EAST, THENCE N ON PRIL LINE WITH THE VAUGHAN RD, 1 AC TO S BANK OF RIVER, W FULL RIVER BANK 1 AC, S 1 AC, E 1/2 AC TO BEG (#181413 523-698 #182353 528-426 *208898 665-756)

0200063400.00 TAXES OWED ARE \$370.58 WITH INTEREST AND COST TO BE ADDED.

LDTS 3 & 4 MARREM HILLER SUB #2 SEC 32 T148 R7W (#150686 375-354) (#154552 392-631) (#179919 516-317) (#206582 655-344)

BROUSSARD ROBIN EDWARD ET AL
D O ROX 143 Certify No. 71024352080000346135 0201010700.00 P 0 B0X 143 CREOLE LA 70632 #9.20 WITH INTEREST AND COST TO BE ADDED. CLASS III-W BRACK MARSH

**TOTAL ACRES: 8.2074 ACS.

UND 1/2 INTEREST IN THE FOLLOWING B TRACTS:

TRACT 1: UND 1/4 INTEREST IN: W/2 OF E/3 OF THE FOLL: LOT 4 OF THE SUB OF THE SWA/SWA/8 SEC 13 BEING MORE PARTIC DES AS THE E/2E/2SWA/SWA/8 SEC 13 BEING MORE PARTIC DES AS THE E/2E/2SWA/SWA/8 SEC 13, T14S R7W CONTG 10 ACS M/L BEING 1.67 ACS M/L (.4175 ACS)

(.2088 AC INT)

TRACT 2: UND 1/4 INT IN: M/2 OF E/3 OF THE NW/4NW/4 SEC 24 T14S R7W LESS WEST 570 FT CONTG 22.73 ACS M/L BEING 3.79 ACS (.947 ACS)
(.4735 AC INT)

TRACT 3: UND 1/4 INTEREST IN: SOUTH 47 ACS OF THE NORTH 59 ACS OF LOT 8 OF THE V THER VIOLENCE OF THE NORTH 59 ACS OF LOT 8 OF THE V THER VIOLENCE OF THE NORTH 59 ACS OF THE SEA/4 SEC 23, S/2N/2 & S/2 OF SEC 24 T14S R7W & WEST B0 ACS OF THE SEA/4 SEC 23, S/2N/2 & S/2 OF SEC 24 T14S R7W & WEST B0 ACS OF THE SEA/4 ACS N/L (11.75 ACS)
(5.875 AC INT)

NE/4 & SE/4 SEC 23, S/2N/2 & S/2 OF SEC 24 T14S Ř7W & WÉST 80 ACS
OF THE S/2N/2 & S/2 OF SEC 19 T14S R6W BEING 47 ACS M/L (11.75 ACS)
(5.975 AC INT)

TRACT 4: UND 1/4 INTEREST IN THE FOLLOWING:
THE E/5 OF THE E/2 OF BEG 20 FT EAST DF THE NW COR OF THE NW/4NW/4
SEC 24, T14S R7W, EAST FOLL THE HORTH LINE OF HW/4NW/4 550 FT,
SOUTH 20 CHS, WEST FOLL THE SUPTH LINE OF THE NW/4NW/4 550 FT, MORTH
FOLLOWING THE EAST LINE OF JOHN THERIOT TRACT 20 CHS TO BEG CONTG
16.67 ACS M/L WEING 1.67 ACS M/L (4175 ACS) (.2089 AC INT)

TRACT 5: UND 1/4 INTEREST 1N THE FOLL: THE E/2 OF THE ₩-2/5 OF THE FOLL:
THE E/2 OF THE W/3 OF THE FOLL: LOT 4 OF THE SUB OF THE SW/4SW/4
SEC 13, REING MORE PART DES AS THE E/2E/SUM/4SW/4 SEC 13, T14S R7W
CONTG 10 ACS M/L BEING .33 ACS (.0825 ACS) (.0413 AC INT)

TRACT 6: UND 1/4 INTEREST IN THE FOLL: THE E/2 OF ₩-2/5 OF THE FOLL:
THE E/2 OF W/3 OF THE FOLL: THE WEST 32 ACRES OF THE NE/4MW/4 SEC
30 T14S R6W, LESS & EXCEPT THE FOLL PROP SOLD TO EUPHEMON THERIOT
TO WIT: BEG AT THE NW COR OF THE NE/2 MW/4 SEC 30 T14S R6W, THENCE
EAST 104 FT, SOUTH B34.8 FT, WEST 104 FEET & NORTH 834.8 FT TO PT

OF BEG LEAV A BAL OF 30 ACRE CONTG 1 AC (.25 ACS) (.125 AC INT)

TRACT 7: UND 1/4 INTEREST IN THE FOLL: THE E/2 OF THE W-2/5 OF THE FOLL:
THE NORTH 41 ACS OF THE N/2 OF LOT 3 OF THE VALREEN RICHARD SUB OF
800 ACS OF THE S/2RE/4 & SE/4 SEC 23, S/2N/2 & S/2 SEC 24 T14S R7W
AND OF THE WEST 80 ACRES OF THE S/2N/2 & S/2 SECTION 19 T14S R6W
BEING 8.21 ACS M/L (2.05 ACS) (1.025 AC INT)

TRACT 8: UND 1/4 INTEREST IN THE FOLL: M/2 OF THE E-2/5 OF THE FOLL: LOT 3
OF THE SUB OF THE SW/4SW/4 SEC 13 & BEING ALSO KNOWN AS THE B/2E/2 OF
SW/4SW/4 SEC 13 T14S R7W CONTG 10 ACS, M/L BEING 2.00 ACS (.50 AC)

COMMATION #256405 882-222)

OWNERSHIP: ROBIN E BROUSSARD-FULL OWNERSHIP - LOOMIS & OLLIE BROUSSARD-USUFRUCT

WARD 3 BEARB PAM M P O BOX 1396 CAMERON LA 70631 0300008300.00 Certify No. 71024352080000346425 \$148.72 WITH INTEREST AND COST TO BE ADDED. TAXES OWED ARE

MOBILE HOME ON LAND OF ERNEST DAIGLE IN SEC 6 TISS R8W (1976 ~ NUWAY ~ VIN* 77647657144) HERNAMDEZ MARIA J Certify No. 71024352080000346517 0300056760.00 P O BOX 1433 CAMERON LA 70631 TAXES OWED ARE \$201.69 WITH INTEREST AND COST TO BE ADDED. MOB HOM-NO H/S 1280

MOB HOM-NO H/S 1280

16 X 80 MOBILE HOME LOC @ 123 MCARTHER ST - CAMERON - IN COUNTRY TRAILER PARK #2 PER PERMIT #2746 PRIMEAUX MICHAEL A & BRENDA G F 0 BOX 224 Certify No. 71024352080000346630 0300099550.00 P 0 BOX 224 CREOLE LA 70632 \$170.25 WITH INTEREST AND COST TO BE ADDED. TAXES OWED ARE OTHER LOTS

IMPS-H/S * TOTAL ACRES: 1.0 ACS. N 1 AC TRACT C OF AYLMA & CLINTON NUNEZ PARTN OF LOT 25 OF NUNEZ HRS PARTN & MZ7NMZ/4 SEC 29 & SWZ4 SEC 20 T145 RZW WZ/MPS. (*181567 524-379). (*268433 922-861 SALE FROM EDDIE J CONNER)

Certify No. 71024352080000346647

RACCA ALFRED FREDDIE HEIRS % ROMALD RACCA 262 GAYLE ST CAMERON LA 70631 TAXES OWED ARE \$47.28 WITH INTEREST AND COST TO BE ADDED.
SUBD LOTS 300
LOT 5 OF BLK 4 OF HENRY HEIGHTS A SUB IN \$1/2NE1/4 SEC 31 T14S R9W.

0300101500.00

0301013600.00

TAXES OWED ARE \$519.33 WITH INTEREST AND COST TO BE ADDED. IMPS-NON H/S

INFS-NON M/S

3000

1-STORY FRAMED RESIDENCE - PREVIOUSLY THE HOME OF FRANCIS AMBROSE SAVOIE
SITUATED ON THE FOLL DES PROF:
BEG AT A PT ON THE MORTH LINE OF THE ERVIN BENOIT TRACT, WHICH IS 140 FT
SOUTH 89DEG 40MIN 13SEC E, 342.30 FT MODDEG 07MIN 18SEC E, AND 192 FT
N 85DEG 00MIN 00SEC E FRON THE SW COR OF THE E/2SE/45W/4 SEC 28 T148 R8W,
THEN N 00DEG 07MIN 18SEC E 208.7 FT, S 85DEG 00MIN 00SEC W 208.7 FT;
THEN S 00DES 07MIN 18SEC W 208.7 FT, THEN N 85DEG 00MIN 00SEC E 208.7 FT TO THE PT OF BEG (#243727 282-179)

BULLION JEAN ANN NGLAN
1941 LLAND Certify No. 71024352080000346753
PÜRT NECHES TX 77651 TAXES BWED ARE \$10.61 WITH INTEREST AND COST TO BE ADDED.

* TOTAL ACRES: 5 ACS.
S 5 ACS DF LOT 9 OF GEO NUNEZ ET AL DIV OF N/2SE/4, S/2NE/4 & THAT PART OF N/2
NE/4 WHICH LIES S OF PUB RD IN SEC 32 T14S R8W CONTG IN SD LOT 9, 14.98 ACS
(#136271 316-187) (#241890 #241891) CORMIER GWENDOLYN JOUBERT

0301020700.00 Certify No. 71024352080000346777 526 FUSLIER *C Certify No. 710243520800003 EUNICE LA 70535 \$1.79 WITH INTEREST AND COST TO BE ADDED. TAXES OWED ARE OTHER LOTS 10 * TOTAL ACRES: .416 ACS. UND 1/12 INT IN THE FOLL: LOT 4 OF MILES & MATHILDA BARTIE EST OF W/2NE/4 SEC 29 T145 R8W (*164710 439-668 *164679 439-556) (*213854 693-467)

URAFT FAY & ET AL Certify-No. 71024852080000346784 0301921300.00 222 LBUIE ST - APT 143 LAKE CHARLES LA 70601 TAXES QMED ARE \$29.96 MITH INTEREST AND COST TO BE ADDED.

SUBD LOTS 170

LOTS 20 & 21 BIK 7 CAMERON BEACH SUB OF PART OF SECS 18 & 19 T155 R9W (JUDG

LOIS 20 & 21 M K / TAMERUN BERCH BUB UF PART DE SECS 18 & 19 (135 R9W (JUDG #87314) (LESS CLAPYS KENT'S 1/2 INT SOLD #183852 537-11) (LESS LILLIAM KEHT HEGMANN 1/20 INT & ASS'D TO HER) LAURA B KENT 1/20, JUANITA I BACON 1/20, GEORGE I KENT, JR 1/20 ELMO H KENT 1/20, STANLEY C KENT 1/20, BENJAMIN F KENT 1/20, FAY K CRAFT 1/20, DALE R KENT 1/20, ROSA LEE CAMTON 1/20.

FINA DIL & CHEMICAL CD X CASTEX ENERGY INC Certify No. 71024352080000346814 ATTN: COCHEAN & CD P O 80X 681093 0301030800.00 HOUSTON TX 27268-1093 \$13.92 WITH INTEREST AND COST TO BE ADDED. CLASS TIT~W

BRACK MARSH

TOTAL ACRES: 6.46 ACS.

UND 1/12 THT IN ALL FOLL: LOT 5 BLK A 9F DEMOSTMENE & CORNELIA SAVOY HRS

FARTH SD BLK A BEING SE4 SEC 29 LESS PARTS REV SOLD & M/PRE/4 SEC 32 LESS

ACS PREV SOLD IN 1148 RBM CONTG 37.55 ACS. LOT 5 BLK B 0F DEMOSTMENE & CORNELIA SAVOY HRS PARTH & BEING SEZAMEZ/4 & E/25E/4 SEC 20 & F/2MEZ/4 SEC 29

T148 RBM CONTG 33.47 ACS. LOT 1 BLK C 0F DEMOSTMENE & CORNELIA SAVOY HRS

PARTH SD BLK C BEING SEZASW/4 SEC 29 T145 RBM CONTG 6.66 ACS (#110115 220-441)

(#184737 542-459) (#193272 5E4-488) (#123273 504-490) (#202849 637-435)

0301048100.00 LANDRY RACHAEL ALDRIDGE 165 COUNTRY BAY CT Certify No. 71024352080000346876 HOUMA LA 70360 *7.09 WITH INTEREST AND COST TO BE ADDED. TAXES OWED ARE OTHER LOTS 40

* TOTAL ACRES: .75523 ACS.
70% INTEREST IN ALL THE FOLLOWING PROPERTY PER T/SALE #270037: UND 1/9 INTEREST IN ALL THE FOLLOWING PROPERTY: UND 1/9 INTEREST IN ALL THE FOLLBWING PROPERTY:
UND 1/8 INT IN ALL THE FOLL:
UND 1/8 INT IN ALL THE FOLL:
LOT 5 BLK A OF DEMOSTHENE & CORNELIA SAVOY HRS PARTY SD BLK A BEING THE SE/4
SEC 29, LESS PARTS SOLD & M/2NE/4 SEC 32 LESS 7 ACS PREVIOUSLY SOLD T14S R8W
COHITG 37.55 ACS. LRT 5 BKK B OF DEMOSTHENE & CORNELIA SAVOY HRS PARTH SD BLK
B BEING SI/4ME/4 & E/2SE/4 SEC 20 & E/2ME/4 SEC 29 T14S R8W CONTG 33.47 ACS.
LOT 1 BLK C OF DEMOSTHENE & CORNELIA SAVOY HRS PARTH SD BLK C BEING SE/ASW/4
SEC 29 T14S R8W, CONTG 6.66 ACS (INT GF WALLACE W SAVOY 1/8 TO LIONEL THERIOT,
& 1/24 INT OF EVA HECHE 10 LIONEL THERIOT, 1/24 INT OF CYNTHIA WRIGHT TO CARL
REON #137753 321-260, ASS'D TO THEM) (INT OF SARA DRANGER 1/8 & EUGENE SAVOY
1/8 & ASS'D TO TIB-D) (INT OF CHARLES SAVOY JR 1/8, GEORGE SAVOY 1/8, CLARA J
PHILLIPS 1/8, FRANCES LAWSON 1/8 & SHARON MOUNT 1/24 AND ASS'D TO THEM)
(SUCC CHARLES F. SAVOY JR #237985 804-290 ALL TO ELSIE B SAVOY)
(#258146 889-103 JOP ELSIE BERGUX SAVOY ALL TO CHARLES FRANCIS SAVOY - 1/3;
THOMAS BUDE SAVOY - 1/3; RACHBEL ALDRIDGE LANDRY - 1/9; STEPHEN HOTARD - 1/9;
TAMMY ALDRIDGE - 1/9 & ASS'D TO EACH)
(#270037 928-480 LESS 30X T/SALE TO GEORGE R PIAS & ASS'D TO MIM)

MCCALL CAROLYN R Certify No. 71024352080000346913 4041 GRAND CHENIER: MMY GRAND CHENIER LA 70643 *41.55 WITH INTEREST AND COST TO BE ADDED. 0301054100.00 TAXES OWED ARE CLASS IV BRACK MARSH

* TOTAL ACRES: 20.32 ACS. TRACTS D (11.5881 AC) H (7.2710 AC) L (1.4634 AC) SEC 30 & 31 T145 R7W AS PER PARTN #209698 670-257 W/PLAT ATTACHED. MOUTON GERALD &

MOUTON LILLIAN 5617 ALEXANDER LN LAKE CHARLES LA 70605 TAXES OWED ARE \$34.35 WITH INTEREST AND COST TO BE ADDED. CLASS III-W BRACK MARSH

* TOTAL ACRES: 27.32 ACS.
BEG AT SE COR OF SEC 45 T14S R9W, W 183.3 FT, N 00DEG 58MIN E 1887.9 FT, TO
N LINE OF SEC 45; N 87DEG OMIN E 183.6 FT TO NE COR OF SEC 45; N 80DEG OMIN E
465.3 FT TO ME COR OF V J THERIOT PROP IN SEC 46 T14S R9W, S 0DEG 58MIN W
1979 FT TO S LINE SEC 46; W 458.3 FT TO PT OF BEG CONTG 28.32 ACS LESS 1 AC

Certify No. 71024352080000346975

Cont. on Page 9.

520 BRYAN ST SULPHUR LA 70663

SUBD LOTS

CLASS III-W

BRACK MARSH

0501001200.00

TAXES OWED ARE

TAXES OWED ARE

ALEXANDER LORRAINE ET AL.
520 BRYAN ST Certify No. 71024352080000348146

1.0

\$1.50 WITH INTEREST AND COST TO BE ADDED.

BEG ON E LINE OF IRR SEC 43 TISS RI3W AT A PT 40 FT N OF NW COR OF LOT 36 OF J B COMSTANCE SUB #2 IN S PORT OF IRR SEC 44 TISS RI3W, THEN FRON SD PT OF BEG N ON E LINE OF FR. SEC 43 TISS RI3W 50 FT, THEN N BODEG W 50 FT, S PRL TO E LINE OF IRR SEC 43 50 FT, N BODEG E 50 FT TO PT OF BEG. (LORRAINE ALEXANDER, WALTERINE NEVILS, VELMA GUIDRY, THELMA GORUM)

RURHETT ROBERT L. Certify No. 71024352080000348276 10 GERARD ST WAKEFIELD MA 01880

\$16.40 WITH INTEREST AND COST TO BE ADDED.

```
Cont. from Page 8.
      TO CHURCH LEAVING A BALANCE OF 27.32 ACS. (#215220 699-480) (#216775 704-719) (#250223 856-307 WILL OF VALIAN J THERIOT) GERALD MOUTON 1/2; LILLIAM MOUTON 1/2
                                                                    PERALES GERTRUDE S
THIS MAY 1131 Certify No. 71024352080000346982
      0301065500.00
                                                                      TAXES OWED ARE
                                                                     PART MZE #10
    * TOTAL ACRES: 1.00 ACS.
UND 1/5 INT IN BEC AT A PT 12-1/2 CHS N OF SW COR OF LOT 1 SEC 15 T145 R10W, N 2-1/2 CHS, E 20 CHS, S 2-1/2 CHS, W 20 CHS TO BEC (*181162 522-757) (*181163 522-757) (*181470 524-20) (*243734 816-80 SALE) (*243636 827-487 PARTN) (*243736 828-191 CORR)
                                                                       CHAR-NET COMPANY Certify No. 71024352080000347125
       9400015000.00
                                                                        P 0 B0X 5715
LAKE CHARLES LA 70606-5715
         TAXES OWED ARE $1,207.55 WITH INTEREST AND COST TO BE ADDED.
                                                                        CLASS III
IMPS-NON H/S
                                                                                                                                                                  8280
       * TOTAL ACRES: 2.0 ACS.
CON AT A PT IN W LINE OF SO FT PUB RD, SD FT BEING 50 FT W & 596.1 FT S OF
ME COR OF NW/4SE/4 SEC 16 T12S RBW, S ALONG W LINE OF PUB RD 377.4 FT, W
230.84 FT, N 377.4 FT, E 230.84 FT TO PT OF COM, CONTG 2 ACS M/L (*188084
558-405) (*192936 582-685). (*205033 648-14). (*209860 670-819).
                                                                       DEMARETS MATTHEW BLAKE
876 BIG PASTURE RD Certify No. 71024352080000347163
LAKE CHARLES LA 70607
       0400023500.00
       TAXES OWED ARE
                                                                       $211.66 WITH INTEREST AND COST TO BE ADDED.
CLASS III 1452

** TOTAL ACRES: 45.6775 ACS.
UND 1/2 INT IN THE FOLL DES 3 TRACTS OF LAND:

1) COM AT THE ME COR OF THE NE/4SW/4 SEC 30 T12S RSW; W ALDNG S R/W OF LA HWY 211, 506.3 FT TO THE E BDY GF THE EVA WALKER PROPERTY, S 417.4 FT, S 208.7 FT, S 374.6 FT, E 715 FT TO THE E LINE OF NE/4SW/4 SEC 30 T12S RSW, N 792 FT TO THE FT OF COM, W/IMPS E11.00 ACS - 5.50 AC INT3 (*52567, 447194, *53020)

(INT OF PHOGENE R GUILLORY TO CARL RAY DEMARETS $133135 305-25)

(INT OF DLIVIA DEMARETS TO CARL RAY DEMARETS $133135 305-25)

(INT OF DLIVIA DEMARETS TO CARL RAY DEMARETS $133135 305-25)

(INT OF DLIVIA DEMARETS TO CARL RAY DEMARETS $133135 305-25)

(INT OF DLIVIA DEMARETS TO CARL RAY DEMARETS $133135 305-25)

(INT OF DLIVIA DEMARETS TO CARL RAY DEMARETS $133135 305-25)

(INT OF DLIVIA DEMARETS TO CARL RAY DEMARETS $133135 305-25)

(INT OF DLIVIA DEMARETS TO CARL RAY DEMARETS $133135 305-25)

(INT OF DLIVIA DEMARETS TO CARL RAY DEMARETS $133135 305-25)

(INT OF DLIVIA DEMARETS DE MAY AND THE ME/4SEC/4 SEC 31, AND THE MW/ASW/A SEC 32, ALL IN T12S RSW, LYING S AND W OF THE CENTERLINE OF ST HWY 1144, CONT 68 ACS, M/L

(LAND FURCHASED FROM ALVERD DUHON)

E68.00 ACS - 34.00 AC INT1

(#136567 137-203)

3) NW/4SE/4 SEC 31 T12S RSW, W/IMPS

(FROM SUCC ACRES FAULK DUHON)

E43.09 ACS - 21.545 AC INT1

(#207158 658-542)

(JUDGMENT OF POSSESSION FOR SUCCESSION OF CARL RAY DEMARETS $258776 891-402)

UND 1/4 INT IN THE FOLL DES 2 TRACTS OF LAND:

1) N/2N/2NE/4SW/A SEC 31 T12S RSW, W/IMPS

[10.00 ACS - 2.5 AC INT]

(#217799 707-205) (#218270 708-478)

2) W 281.5 FT OF THE MW/4SE/4 SEC 30 T12S RSW, W/IMPS

[8.53 ACS - 2.1325 AC INT]

(#195511 597-31)

(JUDGMENT OF POSSESSION FOR SUCCESSION OF CARL RAY DEMARETS #258776 891-402)

0400023890.00 DEMARTS PETER AARON
                                                                        CLASS III
                                                                                                                                                                1452
                                                                        FRESH MARSH
                                                                   DEMARETS PETER AARON
876 BIG PASTURE RD Certify No. 71024352080000347170
LAKE CHARLES LA 70607
$211.66 WITH INTEREST AND COST TO BE ADDED.
   TAXES OWED ARE
                                                                  CLASS III
FRESH MARSH
FRESH MARSH /

* TOTAL ACRES: 65.6775 ACS.
UND 1/2 IMT IN THE FOLL DES 3 TRACTS OF LAND:

1) COM AT THE NE COR OF THE ME/ASW/4 SEC 30 T12S RBW; W ALONG S R/W OF LA HWY 211, 506.3 FT TO THE E BDY OF THE EVA WALKER PROPERTY, S 417.4 FT, S 208.7 FT, S 374.6 FT, E 715 FT TO THE E LINE OF NE/4SW/4 SEC 30 T12S RBW, N 792 FT TO THE PT OF COM, W/TMPS C11.00 AGS - 5.30 AC INT] ($52567, $417194, $53020)

2) ALL THAT PART OF THE SE/4ME/4 AND THE NE/4SE/4 SEC 31, AND THE NW/4SW/4 SEC 32, ALL IN T12S RBW, LYING S AND W OF THE CENTERLINE OF ST HWY 1144, CONT AR ALS. M/L
                  68 ACS, M/L
(LAND FURCHASED FROM ALVERD DUHON)
(LAND FURCHASED FROM ALVERD DUHON)

68.00 ACS - 34.00 AC INT]

(#136567 137-203)

3) MW/4SE/4 SEC 31 T125 R8W, W/IMPS

(FROM SUCC AGNES FAULK DUHON)

643.09 ACS - 21.545 AC INT]

(#207158 458-542)

(JUDGMENT OF POSSESSION FOR SUCCESSION OF CARL RAY DEMARETS #258776 891-402)

UND 1/4 INT IN THE FOLL DES 2 TRACTS OF LAND:

1) M/2N/2NE/4SW/4 SEC 31 T125 R8W, W/IMPS

(10.00 ACS - 2.5 AC INT]

(#217799 707-205) (#218270 708-478)

2) W 281.5 FT OF THE MW/4SE/4 SEC 30 T125 R8W, W/IMPS

68.53 ACS - 2.1325 AC INT]

(#195511 597-31)

(JUDGMENT OF POSSESSION FOR SUCCESSION OF CARL RAY DEMARETS #258776 891-402)
                                                                    FORRESTER MELISSA LEA C
110 MALLARD LANE
CARE CHARLES LA 70607
$362.69 WITH INTEREST AND COST TO BE ADDED.
   0400033949.00
    TAXES OWED ARE
                                                                      SUBD LOTS
  SUBD LOTS 2500

LOT 4 DF GRANGER SUB, A SUB OF A 13.07 AC TRACT OF LAND IN SW/4SE/4 SEC 1 T128

RPW (#246086 837-291)

LOT 5 DF GRANGER SUB, A SUB OF A 13.07 AC TRACT OF LAND IN SW/4SE/4 SEC 1 T128

RPW (FROM RINDELL GRANGER #251071 859-524)

(#266371 914-744: FROM CLAYTON A & SHEILA B MHIRE)
                                                                     TAXES OWED ARE $3,699.30 WITH INTEREST AND COST TO BE ADDED.
 SUED LOTS 1.3000 20000 LOT 8 20000 LOT 8 90000 LOT 8 OF ISMAY HARBOR SUE, A SUB AS PER PLAT REC UNDER FILE $242301, W/IMPS (LOC IN SEC 26 & 27 T12S R9W) (FROM ISMAY HARBOR INC #264048 907-872) (RATIFICATION FROM ARNOLD NATALI, ET AL $265721 913-207)
                                                                      GASPARD ALBERT P ET AL.
P D BOX 5674 Certify No. 71024352080000347200
LAKE CHARLES LA 70606
*4.93 WITH INTEREST AND COST TO BE ADDED.
     * TOTAL ACRES: 3-436 ACS.
UND 1/3 INT IN THE FOLL:
COM 6947 FT W & 60 FT S OF NE
  UND 1/3 INT IN THE FOIL:

COM 6947 FT W & 60 FT S OF NE COR SEC 21, T12S R9W, S 845.6 FT TO S LINE SEC 21

U 927.8 FT ALONG S LIME SEC 21, T0 SHORE OF CAL LAKE, NE ALONG SHORELIME OF LAKE
TO PT 60 FT S OF N LINE SEC 21, E 545.5 FT, PRL WITH & 60 FT S OF N LINE OF SEC
21, TO PT OF COM, CONT 16 ACS, WITH ALL RIPARIAN RIGHTS AND COM 6328.8 FT W &
60 FT S OF NE COR SEC 21 T12S R9W, S 845.6 FT TO S LINE OF SEC 21, W 618.2 FT
ALONG S LINE SEC 21, H 845.6 FT, E 618.2 FT TO FT OF COM WITH ALL RIPARIAN
RIGHTS. LESS LOTS SOLD (#193317 584-634). (LESS PARTS 1, 2, 3, 4 PELICAN
POINT SUB) 3/14 INT IN LOT 12-A, PART 1; 1/6 INT IN LOT 36-A PART 4
(LOT 1 LESS E 139.4 FT SOLD TO RICHARD E GERRAD #228634)
(E 139.4 FT LOT 1 TO RICHARD E GERRAD #228634)
(E 139.4 FT LOT 1 TO RICHARD E GERRAD #229437 668-140, #209439 669-198,
#201808 631-24). (#204128 643-409) (#209337 668-140, #209439 669-198,
#201808 631-24). (#204128 643-409) (#209337 668-140, #209439 669-198,
#203740 669-201, #209441 669-204, #209437 669-359, #209551 669-551, #209622
669-771, #209880 671-97, #209881 671-98, #210373 673-251, #210374 673-253,
#210375 673-254, #212410 688-9). (#213617 704-686, #216762 470-688) (#216763
704-689). (#219451 712-459). (#223532 733-9, #223596 733-264, #223058 734-428,
#223926 735-1, #224223 736-313). (AFFID OF CURR OF PLAT #222497 728-63).
(CORR #231567 771-461) (CORR #239888 812-487) (AFFID #239886 812-489)
(CORR #231567 771-461) (CORR #239888 812-487) (AFFID #239886 812-687)
(CORR #231567 771-461) (CORR #23988 812-487) (AFFID #23988 812-487)
(CORR #236567 POINT ACQUISITION CORP #246497 839-40; O/CLAIM FROM BENJAMIN GASPARD #246495 839-38; B/CLAIM
FROM PERRY A GASPARD #246506 839-125)
(AMENDED JUDGMENT OF SUCCESSION OF NOBIE CHEEK GASPARD #265578 912-613)
ALBERT F GASPARD. - UND 1/4 INT

0400051090.00 KENNEDY BRIAN J & TINA B
                                                                                                                 THE CEP OF THOSE DOMES ONE A BY TO BE THE CEP OF
     0400051090.00 KENMEDY BRIAN J & TIMA B
6505 NELSON ROAD
LAKE CHARLES LA 70605
                                                                      $522.25 WITH INTEREST AND COST TO BE ADDED.
                                                                        SUBD LOTS
                                                                                                                                                              3600
      LOTS 5 & 9 OF COYOTE RUN SUBDIVISION, BEING A SUB SIT IN THE NW COR OF THE SE/4 SEC 14 T125 RSW, FER PLAT #262777, CONT 4.0453 ACS (#266787 916-809: FROM ALLEN BRENT & SHIRLEY ANN NUNEZ)
                                                                      LOWE JAMES G & CHRIS D
7485 HWY 190 Certify No. 71024352080000347309
RAGLEY LA 70657
$333.67 WITH INTEREST AND COST TO BE ADDED.
                                                                            SUBD LOTS
                                                                                                                                                                  2300
           SUBD LOTS 2300

LOT 11 OF COYOTE RUN SUBDIVISION, BEING A SUB SIT IN THE NW COR OF THE SE/4

SEC 14 T12S RBW, FER FLAT #267777, CONT 1.9428 ACS

(#263554 906-747: FROM ALLEN BRENT & SHIRLEY ANN NUNEZ)

C#265258 911-551: DATION FROM FREE G & SIEPHANIE L OGEA)

(#265369 711-798: FROM ALLEN BRENT & SHIRLEY ANN NUNEZ)

C#266616 916-329: DATION FROM BRYAN A & CYNTHIA L MILLER)

(#266819 912-3124. GEOWA LIEM BRENT & SHIRLEY ANN NUNEZ)
             (#266842 917-171: FROM ALLEM BRENT & SHIRLEY ANN MUNEZ)
                                                                     NEWTON REED THOMAS Certify No. 71024352080000347378
       0400068700.00
                                                                      1120 WRIGHT ST
SWEETWATER TH 37874
                                                                     $20.32 WITH INTEREST AND COST TO BE ADDED.
OTHER LOTS 140
       TAXES OWED ARE
     * TOTAL ACRES: .154 ACS.
UND 1/4 INT IN THE FOLL DES PROP: COM 1235 FT E OF NW COR AND ON N LINE OF LOT 5 OF JOHN D HEBERT EST SUCC SUB OF THE ME/ANE/A SEC 18 T125 RBW, E ALONG N LINE OF LOT 5 J51-4 FT, M/L, TO W LINE OF PUB RD R/W, S 175.9 FT, M/L, ALONG SD PUB R/W TG SE COR OF LOT 5, W 152.5 FT, M/L TO A PT S OF THE PT OF COM, N 175.9 FT, M/L TO PT OF COM, SUB TO PUB RD R/W DFF S SIDE (#221024 720-358).
       0400083590.00
                                                                 SCHULTZ BRETT D & SUZANNE D
2921 SYCANDRE SPRINGS DR Certify No. 71024352080000347422
APT 236
                                                                      KING@00D TX 77339
        TAXES OWED ARE
                                                                     $181.34 WITH INTEREST AND COST TO BE ADDED.
                                                                      SUBD LOTS
       TRACT 6 PER PLAT IN BK 778 PAG 723, W/IMPS
ESEC 13 112S RBWJ
($263990 907-813: FROM MICHAEL J YOUNG & BRENDA YOUNG DELAFIELD)
                                                                     SHARP CAROLYN YOUNG Certify No. 71024352080000347439
                                                                      2911 HUDSON DRIVE
WESTLAKE LA 70669
```

\$104.46 WITH INTEREST AND COST TO BE ADDED. OTHER LOTS 720

OMAHA AR 72662 \$254.44 WITH INTEREST AND COST TO BE ADDED.

ORANGE TX 77630

*13.05 WITH INTEREST AND COST TO BE ADDED.

* TOTAL ACRES: 1.00 ACS. UND 1/2 INT IN THE FOLL DES PROP: LOTS 2 & 3 OF ISAAC HEBERT SUB OF S/2NE/4 &

* TOTAL ACRES: 7.3 ACS. W/2 LOT A DF VEMABLE HRS PARIN S/2NW/4 SEC 30 T12S R8W (#183916 537-368 #184452 540-643 #187742 556-326) (#196205 600-494) (#212575 686-458). (#219955 714-523). (#223422 732-437) (#225750 744-102). (FROM HUBERT BABIMEAUX SR & JACQUELINE #255448 878-162)

COULTER ALICE RICHARDSON

CLASS III IMPS-NOM H/S

SUBD LOTS

THOMAS STEPHEN D & CAMILLE Certify No. 71024352080000347477

TAXES OWED ARE

0400092400.00

TAXES DWED ARE

0401018500.00

TAXES OWED ARE

```
E 34.5 ACS OFF SE/4NW/4 SEC 30 T12S R7W (SUCC FRED RICHARDSON #232244 774-185).
                                                                                                                                                                                                                                                                                                                                              GOLDEN GULF ENERGY CORP
P 0 BOX 5715 Certify No. 71024352080000347651
                                                                                                                                                                                                                                                                                  0401030700.00
                                                                                                                                                                                                                                                                                                                                              $221.96 WITH INTEREST AND COST TO BE ADDED.
                                                                                                                                                                                                                                                                                                                                              SUBD LOTS
                                                                                                                                                                                                                                                                                                                                                                                                                              1530
                                                                                                                                                                                                                                                                                  LOT 19 OF WILLOW ACRES SUB SEC 16 & 21 T12S R8W. ($205029 648-3). ($217945 707-966).
                                                                                                                                                                                                                                                                                                                                              LOUISIANA UNNIRED Certify No. 71024352080000347743
                                                                                                                                                                                                                                                                                                                                              844 RYAN ST
LAKE CHARLES LA 70601
                                                                                                                                                                                                                                                                                                                                              $435.21 WITH INTEREST AND COST TO BE ADDED.
                                                                                                                                                                                                                                                                                  TAXES OWED ARE
                                                                                                                                                                                                                                                                                                                                              IMPS-COMM
                                                                                                                                                                                                                                                                                    COMM BUILDING FOR EQUIPMENT LOC @ 965 NWY 384 - GRAND LAKE - PER PERMIT
                                                                                                                                                                                                                                                                                  0401050400.00
                                                                                                                                                                                                                                                                                                                                              MALLET KENNETH J & KATHY M
                                                                                                                                                                                                                                                                                                                                              320 BEAUGH RD Certify No. 71024352080000347750
LAKE CHARLES LA 79607
                                                                                                                                                                                                                                                                                                                                              $738.40 WITH INTEREST AND COST TO BE ADDED.
                                                                                                                                                                                                                                                                                    TAXES OWED ARE
                                                                                                                                                                                                                                                                                                                                              OTHER 3* ACS
                                                                                                                                                                                                                                                                                                                                                                                                                               5090
                                                                                                                                                                                                                                                                                  OTHER 3+ ACS 5090

** TOTAL ACRES: 8.333 ACS.

COM AT MM COR OF SEC 6 T128 RBW, S 89 DEG 17 MIN 18 SEC E, 25.00 FT;
S 01 DEG 34 MIN 17 SEC W, 30.00 FT; S 89 DEG 17 MIN 18 SEC E, 3391.00 FT;
S 01 DEG 34 MIN 30 SEC W, 605.00 FT T0 A PT FOR THE PLACE OF BEG;
S 89 DEG 17 MIN 18 SEC E, 600.00 FT; S 01 DEG 34 MIN 30 SEC W, 605.00 FT;
H 89 DEG 17 MIN 18 SEC W, 600.00 FT; W 01 DEG 34 MIN 30 SEC W, 605.00 FT
TD THE PLACE OF BEG, W/IMPS
EALSO BEING LOTS 8, 10 & 12 BLK C BONNE TERRE SUBJ
(FROM CALCASIEU LAKE DEVELOPMENT COMPANY #259725 894-335)
                                                                                                                                                                                                                                                                                                                                        REEVES CHARLES W JR & SUZANNE
3519 HOLLY HILL RD Certify No. 71024352080000347828
LAKE CHARLES LA 70605
                                                                                                                                                                                                                                                                                  0401068000.00
                                                                                                                                                                                                                                                                                  TAXES OWED ARE $2,176.05 WITH INTEREST AND COST TO BE ADDED.
                                                                                                                                                                                                                                                                                                                                                                                                                   15000
                                                                                                                                                                                                                                                                                                                                        OTHER 3+ ACS
                                                                                                                                                                                                                                                                                  * TOTAL ACRES: 3.7378 ACS.
TRACT "G" COMT 3.7378 ACS MORE PART DES AS FOLL:
TO FIND THE PLACE OF SEG, COM AT THE NE COR OF THAT CERT "TRACT 31A" AS SURV FOR
                                                                                                                                                                                                                                                                              TRACT "6" COBT 3.7378 ACS MORE PART DES AS FOLL:

TO FIND THE PLACE OF BES, COM AT THE NE COR OF THAT CERT "TRACT 31A" AS SURV F AMOCO PRODUCTION COMPANY;

S OO DEG 58 MIN 02 SEC W, 1350.00 FT TO A PT FOR THE PLACE OF BEG;

S OO DEG 58 MIN 02 SEC W, 255.00 FT;

N 89 DEG 58 MIN 02 SEC W, 255.43 FT TO A PT ON THE E BANK OF CALCASIEU LAKE;

N 40 DEG 50 MIN 25 SEC E, 6.77 FT ALONG THE E BANK OF CALCASIEU LAKE;

N 40 DEG 50 MIN 26 SEC E, 40.96 FT ALONG THE E BANK OF CALCASIEU LAKE;

N 27 DEG 10 MIN 17 SEC E, 30.87 FT ALONG THE E BANK OF CALCASIEU LAKE;

N 28 DEG 46 MIN 56 SEC E, 30.87 FT ALONG THE E BANK OF CALCASIEU LAKE;

N 31 DEG 51 MIN 45 SEC E, 30.87 FT ALONG THE E BANK OF CALCASIEU LAKE;

N 21 DEG 57 MIN 53 SEC E, 30.47 FT ALONG THE E BANK OF CALCASIEU LAKE;

N 30 DEG 59 HIN 16 SEC E, 34.47 FT ALONG THE E BANK OF CALCASIEU LAKE;

N 90 DEG 59 HIN 16 SEC E, 34.47 FT ALONG THE E BANK OF CALCASIEU LAKE;

S 64 DEG 03 NIN 57 SEC W, 36.13 FT ALONG THE E BANK OF CALCASIEU LAKE;

S 64 DEG 03 NIN 57 SEC W, 36.13 FT ALONG THE E BANK OF CALCASIEU LAKE;

S 64 DEG 03 NIN 57 SEC W, 33.16 FT ALONG THE E BANK OF CALCASIEU LAKE;

S 64 DEG 03 NIN 57 SEC W, 33.16 FT ALONG THE E BANK OF CALCASIEU LAKE;

S 64 DEG 03 NIN 57 SEC W, 35.17 FT ALONG THE E BANK OF CALCASIEU LAKE;

S 64 DEG 03 NIN 57 SEC W, 35.17 FT ALONG THE E BANK OF CALCASIEU LAKE;

N 67 DEG 18 MIN 30 SEC W, 33.16 FT ALONG THE E BANK OF CALCASIEU LAKE;

N 67 DEG 18 MIN 10 SEC W, 37.37 FT ALONG THE E BANK OF CALCASIEU LAKE;

N 68 DEG 31 MIN 17 SEC W, 37.37 FT ALONG THE E BANK OF CALCASIEU LAKE;

N 69 DEG 36 MIN 17 SEC W, 37.37 FT ALONG THE E BANK OF CALCASIEU LAKE;

N 60 DEG 38 MIN 44 SEC E, 31.24 FT ALONG THE E BANK OF CALCASIEU LAKE;

N 60 DEG 38 MIN 44 SEC E, 0.47 FT ALONG THE E BANK OF CALCASIEU LAKE;

N 60 DEG 38 MIN 44 SEC E, 0.47 FT ALONG THE E BANK OF CALCASIEU LAKE;

N 60 DEG 38 MIN 40 SEC E, 31.24 FT ALONG THE E BANK OF CALCASIEU LAKE;

N 60 DEG 38 MIN 40 SEC E, 31.24 FT ALONG THE E BANK OF CALCASIEU LAKE;

N 60 DEG 38 MIN 40 SEC E, 31.24 FT ALONG THE E BANK O
                                                                                                                                                                                                                                                                                                                                      STEVENS LEHRUE III & LEEANNA C
1413 ALVIN ST Certify No. 71024352080000347859
LAKE CHARLES LA 70601
                                                                                                                                                                                                                                                                                    TAXES OWED ARE $1,088.04 WITH INTEREST AND COST TO BE ADDED.
                                                                                                                                                                                                                                                                                SUBD LOTS 7500

UND 1/2 INT IN THE FOLL DES TRACT OF LAND:
CON AT THE NE COR OF "TRACT 31A"; S 00 DEG 58 MIN 02 SEC W, 1125.00 FT TO A PT
FOR THE PLACE OF BEG;
S 00 DEG 58 MIN 02 SEC W, 225.00 FT; N 89 DEG 16 MIN 27 SEC W, 1054.83 FT TO
A PT ON THE E BANK OF CAL LAKE;
N 60 DEG 39 MIN 04 SEC E, 41.78 FT ALONG THE E BANK OF CAL LAKE TO A PT;
N 41 DEG 50 MIN 00 SEC E, 32.55 FT ALONG THE E BANK OF CAL LAKE TO A PT;
N 40 DEG 32 MIN 15 SEC E, 33.92 FT ALONG THE E BANK OF CAL LAKE TO A PT;
N 30 DEG 32 MIN 44 SEC E, 43.78 FT ALONG THE E BANK OF CAL LAKE TO A PT;
N 30 DEG 33 MIN 53 SEC E, 35.92 FT ALONG THE E BANK OF CAL LAKE TO A PT;
N 40 DEG 05 MIN 53 SEC E, 35.95 FT ALONG THE E BANK OF CAL LAKE TO A PT;
N 40 DEG 05 MIN 53 SEC E, 35.08 FT ALONG THE E BANK OF CAL LAKE TO A PT;
N 40 DEG 05 MIN 53 SEC E, 37.76 FT ALONG THE E BANK OF CAL LAKE TO A PT;
N 60 DEG 18 MIN 35 SEC E, 30.75 FT ALONG THE E BANK OF CAL LAKE TO A PT;
S 89 DEG 16 MIN 27 SEC E, 903.42 FT TO THE PLACE OF BEC, LESS AND EXCEPT THE
E 170 FT REPRESENTING A PROPOSED RD AND DRAIMAGE EAGHENT, 50 PARC CONT.

177264 SQ FT OR 4.0809 ACS; WHICH PROPERTY IS SONETIMES KNOWN AS "TRACT F"
OF CALCASIEU LAKE DEVELOPMENT #261819 900-3799)

9500003800.00 BILLEAUD GARLAND R Certify No 710283508000327807
                                                                                                                                                                                                                                                                                                                                          SUBD LOTS
                                                                                                                                                                                                                                                                                                                                          BILLEAUD GARLAND R Certify No. 71024352080000347897 CAMERON LA 70631
                                                                                                                                                                                                                                                                                    0500003800.00
                                                                                                                                                                                                                                                                                                                                           $59.69 WITH INTEREST AND COST TO BE ADDED.
                                                                                                                                                                                                                                                                                                                                          OTHER LOTS
                                                                                                                                                                                                                                                                                                                                                                                                                         400
                                                                                                                                                                                                                                                                                   * TOTAL ACRES: .50 ACS.
THAT CERT LOT LOC IN LOT 1 OF PARTN OF THE A J BILLEAUD EST OF W1/2 SE1/4 SW1/4 & E1/2 SW1/4 SW1/4 SEC 11, T158 R14W. STARTING AT THE NE COR OF LOT 1, S ALONG EASTERN BD OF LOT 1, 264.48 FT TO PT OF BEG, W ALONG S BD OF LAND OWNED BY JINMI LEE HARRINGTON, 150 FT, S 150 FT, E 150 FT TO EASTERN BD OF LOT 1, N 150 FT TO PT OF BEG. ($181372 523-554).
                                                                                                                                                                                                                                                                                                                                         BROUSSARD CLIFTON & UNA 221 KATHY DR Certify No. 71024352080000347903 CAMERON LA 70631 *1.50 WITH IMPEREST AND COST TO BE ADDED.
                                                                                                                                                                                                                                                                                   0500005900.00
                                                                                                                                                                                                                                                                                                                                          SUBD LOTS
                                                                                                                                                                                                                                                                                                                                                                                                                            10
                                                                                                                                                                                                                                                                                 CERT LOT DES AS THE CENTER 50 FT OF LOT 1 BLK 1 OF SURV OF BLKS 1, 2, 3 & 4 J B CONSTANCE SUB $4 LOC IN W/2 SEC 8 TISS R12W & SEC 43 & 44 TISS R13W (*150326 373-680)
                                                                                                                                                                                                                                                                                                                                           CONSTANCE ERICA L
                                                                                                                                                                                                                                                                                    0500008900.00
                                                                                                                                                                                                                                                                                                                                                                                                          Certify No. 71024352080000347927
                                                                                                                                                                                                                                                                                                                                           345 SMTIN RIDGE
CAMERON LA 70631
                                                                                                                                                                                                                                                                                    TAXES OWED ARE
                                                                                                                                                                                                                                                                                                                                                $7.47 WITH INTEREST AND COST TO BE ADDED.
                                                                                                                                                                                                                                                                                                                                            OTHER LOTS
                                                                                                                                                                                                                                                                                                                                                                                                                             900
                                                                                                                                                                                                                                                                                                                                            IMPS-H/S
                                                                                                                                                                                                                                                                                                                                                                                                                          6650
                                                                                                                                                                                                                                                                                   * TOTAL ACRES: .43 ACS.

BEG AT SE COR OF E/2ME/4 SEC 4 TISS R14W, N 645.17 FT TO PIPE ON N LINE OF PUB
RD, W ALDNG N LINE 590.25 FT TO PIPE, PIPE BEING PT OF BEG, N ALDNG W LINE
150 FT, E 125 FT, S 150 FT, W 125 FT TO PT OF BEG (*199144 619-68) (*234445
784-343) (*259922 894-689 *260621 897-20 *261449 899-555 *261669 900-90
*261670 900-92 *262315 902-213 *264667 909-677)
                                                                                                                                                                                                                                                                                                                                          CDURVELLE JEREMIAH Certify No. 71024352080000347934
                                                                                                                                                                                                                                                                                   0500009990.00
                                                                                                                                                                                                                                                                                                                                           CAMERON LA, 70631
$125.33 WITH INTEREST AND COST TO BE ADDED.
                                                                                                                                                                                                                                                                                   TAXES OWED ARE
                                                                                                                                                                                                                                                                                                                                           мов ном-но низ
                                                                                                                                                                                                                                                                                    1982 14 X 70 M/H OH LAND OF SHIRLEY RAYMOND BADON SR LOC @ 6552 GULF BCH
                                                                                                                                                                                                                                                                                    14 X 60 M/H LOC @ SHERLEY DADON M/H PARK IN SEC 11 TISS R14W PER PERMIT $2485
                                                                                                                                                                                                                                                                                                                                           DDMD JACK & FLORENCE SULLIVAN
JB RT BOX 133 Certify No. 71024352080000347941
CAMERON LA 70631
                                                                                                                                                                                                                                                                                    0500011300.00
                                                                                                                                                                                                                                                                                   SUBD LOTS 10

LOT 1 BLK C OF CHAISSON SUB $2 TH E1/2 SEC 40 1155 R13W, ALSO BEG AT THE SW COR DE LOT 1 BLK C OF WATER LINE OF THE GULF OF MEXICO, E 75 FT, N TO SE COR BE SD LOT 1, W TO PT OF BEG. (#182696 530-503). (#202486 635-667).
                                                                                                                                                                                                                                                                                                                                                   $1.50 WITH INTEREST AND COST TO BE ADDED.
                                                                                                                                                                                                                                                                                                                                     LAGNEAUX, AARON & ERIC 2339 GULF BEACH HWY Certify No. 71024352080000348009 CAMERON, LA 70631
                                                                                                                                                                                                                                                                               TAXES OWED ARE $1,313.71 WITH INTEREST AND COST TO BE ADDED.
                                                                                                                                                                                                                                                                            TAXES OMED ARE #1,313.71 WITH INTEREST AND COST TO BE ADDED.

THE FOLLOWING TRACT IS OWNED AS FOLL:

AARON PAUL LAGREAUX-1/2 INT ERIC PETER LAGNEAUX-1/2 INT

LOTS 10, 11, 12, 13, 14, 15, 16, 17, 18 45, 46, 47, 48, 49, 50, 51, 52 & 53

BLK 1 UNIT 3 HOLLY BEACH SUB OF PART OF SECS 9, 10, 11 & 12 T15S R11W

(SHLD BE SECS 10, 11 & 12) TOGETHER W/IMPS; STORE, CAFE AND BAR LOC @

2339 GULF BEACH HWY, HOLLY BEACH, LA

(**COMM BLDG: 7120 AV IMPS-H/S: 1570 AV)

(*138210 323-416 *138540 324-584 *141507 335-737 *143736 345-199

*146123 355-426 *147909 372-424 *154002 3790-585)

THE FOLLOWING 9 TRACTS ARE OWNED AS FOLLOWS:

LARRY JOSEPH LAGNEAUX-1/3 INT PAMELA LAGNEAUX BOUILLION-1/3 INT

CAREN LAGNEAUX BABIMEAUX-1/3 INT

TRACT 1:
                                                                                                                                                                                                                                                                                 TRACT 1:
LOTS 14, 15, 16, 17, 34, 35, 36 & 37 BLK 1 UNIT 4 HOLLY BEACH, A SUB OF PART
OF SECS 10, 11 & 12, TISS RIIW W/IMPS; VACANT LOTS ON HWY 82 & MALLARD ST,
HOLLY BEACH, LA (#181723 525-353)
                                                                                                                                                                                                                                                                                TRACT 2: LOTS 5, 6, 7, 8, 9, 10 & 11, 40, 41, 42, 43, 44, 45 & 46 BLK 2 UHIT 4 OF HOLLY BEACH, A SUB OF PART OF SECS 10, 11 & 12, T158 R11W, W/IMPS; RV PARK @ 2449 MALLARD ST, HOLLY BEACH, LA (#181790 525-618 #181847 525-752 #182119 527-303) TRACT 3:
                                                                                                                                                                                                                                                                                  TABLE 3: LOTS 12, 13, 38 & 39 BLK 2 UNIT 4 OF HOLLY BEACH, A SUB DF PART OF SECS 10, 11 & 12 T15S R11W, W/IHPS; POPPA'S CAMP LOC @ 2241 MALLARD/2236 HERON, HOLLY BEACH LA (#182119 527-303) (IMPS-NO M/S: 2160 AV)
                                                                                                                                                                                                                                                                                   IMBLI 41
LOTS 11, 12, 53 & 54 BLK 3 UNIT 1 HOLLY BCH, A SUB OF PART OF SECS 10, 11 &
12 (155 R114, M/IMPS; OMEGA LOTS LOC @ MALLARD & HERON ST, HOLLY BEACH, LA
(#182509 529-601)
                                                                                                                                                                                                                                                                                  THACL 5:
LOTS 18, 19 % 20 BLK 1 UNIT 2 HOLLY BEACH, A SUB OF PART OF SECS 10, 11 & 12
TISS RIIW, W/IMPS CONSISTING OF VACANT LOTS LOC ON HWY 82, HOLLY BEACH, LA
(*193362 584-794)
                                                                                                                                                                                                                                                                                  LOTS 17 & 18 BLK 2 UNXT 3 OF HOLLY BEACH, A SUB OF PART OF SECS 10, 11 & 12 TISS R11W, W/IMPS; MINE'S CAMP LOC @ 2327 MALLARD ST, HOLLY BEACH, LA (#205599 &50-289) (IMPS-HO H/S: 520 AV)
TRACT 7:
                                                                                                                                                                                                                                                                                  (#203399 630-289) CIMPS-NO H78: 22 NV)

RACT 7:
LOTS 21 & 42 BLK 1 UNIT 2 HOLLY BEACH, A SUB OF PART OF SECS 10, 11 & 12
TISS RILW; GREEN CAMP LOC @ 240S GULF BEACH HWY, HOLLY BEACH, LA

(#193362 584-794) (IMPS-NO H78: 520 AV)
                                                                                                                                                                                                                                                                                  TRACT 8:
LOTS 43, 44 & 45 BLK 1 UNIT 2 OF HOLLY BEACH, A SUB OF PART OF SECS 10, 11 & 12
TISS RIW; CLYDE'S CAMP LOC @ 2418 MALLARD ST, HOLLY BEACH, LA
(#193362 584-794) (IMPS-ND H/S: 520 AV)
                                                                                                                                                                                                                                                                                  TRACT 9:
LOTS 19 & 44 BLK 1 UNIT 3 OF HOLLY BEACH, A SUB OF PART OF SECS 10, 11 & 12
TISS RIIW (#181722 525-351)
(#228782 757-183 SUCCESSION OF ARRON LAGNEAUX)
(#264155 908-237 PARTITION OF PROPERTY BETWEEN LARRY LAGNEAUX, PAMELA BOULLION,
CAREN RABINEAUX, AARON LAGNEAUX & ERIC LAGNEAUX
THE FOLLOWING IS OWNED BY THE EVELYN LAGNEAUX STAS IT WAS LEFT OFF JOP:
***NELL DEVILLER DID HOT SIGN HER INTEREST OVER ON DEED**
LOTS 20 & 43 BLK 1 UNIT 3 HOLLY BCH SUB OF SECS 10-12 TISS RIIW, W/IMPS
LITTLE CAMP ON MALLARD ST EAST OF STORE, HOLLY BEACH, LA
(#228539 755-612) (#251447 861-500 EXCHANGE) (IMPS-NO H/S: 370 AV)
                                                                                                                                                                                                                                                                                                                                        LANCON IRENE G Certify No. 71024352080000348016
* TOTAL ACRES: 0.80 ACS.
COM AT NE COR OF THE NEZ45W/4 SEC 18 T125 R8W; W 185 FT; S 1293.5 FT M/L AND
413 FT H OF CENTER LIME OF ST HWY 384 TO PT UF BEG; W PRL TO CENTER LINE OF
HMY 384, 250 FT; N 140 FT, M/L; E 250 FT; S 140 FT, M/L, TO THE PT OF BEG;
CONT 0.80 ACS SUBJ TO PERFETUAL R/W OF 25 FT RUNNING N & S ALONG W SIDE THEREOF
CODNATION FROM EVA YOUNG & DOLDRES NUMEZ TO TRAMER YOUNG $243361 826-566
CODNATION FROM HUBERT CRAMER YOUNG $252922 867-106)
                                                                                                                                                                                                                                                                                                                                        224 ASH
SULPHUR LA 70463
                                                                                                                                                                                                                                                                                                                                              $1.50 WITH INTEREST AND COST TO BE ADDED.
                                                                                                                                                                                                                                                                                 TAXES OWED ARE
```

SUBD LOTS

MOR HOME-H/S

SUBD LOTS

IMPS-NON H/S

IMPS-NON H/S

TAXES OWED ARE

10

1120

590

\$167.11 WITH INTEREST AND COST TO BE ADDED.

\$375.98 WITH INTEREST AND COST TO BE ADDED.

```
BRACK MARSH 54

* TOTAL ACRES: 11.8404 ACS.

CLESS 1/2 OF 1% PER T/SALE $2700413

UND 3.28125% INT IN THE FOLL: UND 7/8 INT IN UND 1/4 INT IN THE N/26/2 SEC 1;

N/28E/4 SEC 2 T158 RISW & M/25W/4 SEC 6 T158 RI4W. LESS UND 4 AC INT BEING

UND 66 AC INT IN THE ABOVE: UND 82.75 AC INT OUT OF W/RH 3/4 OF LOT 8 OF PAVELL

SUB BEG AT A PT 87CHS 50LKS W OF NE COR OF NW/45E/4 SEC 32 T148 RI4W; THEN W

12CHS 50LKS TO A PT, THE NW COR OF NW/45E/4 SEC 31 T148 RI4W; THEN W 10CHS 50LKS TO A PT, THE NW COR OF NW/45E/4 SEC 31 T148 RI4W; THEN W 10CHS TO COR OF NW/45E/4 SEC 5 T15S RI4W; THEN N 100CHS TO PT 67 CHS 50LKS W 0F SE

COR OF NW/45E/4 SEC 5 T15S RI4W; THEN N 100CHS TO PT 67 CHS 50LKS W 0F SE

COR OF NW/45E/4 SEC 5 T15S RI4W; THEN N 100CHS TO PT 67 CHS 50LKS SO LESS

UND 6 AC INT OUT 0F M/7N 93.75 ACS OF LOT 8 OF PAVELL SUB OF 1000 ACS SD LOT 8

BEING SIT IN SEC 31 T148 RI4W & SEC 6 T15S RI4W, NE/4NE/4 SEC 3 & S/25E/4SW/4

& NW/45E/46W/4 SEC 15; E/2NW/45E/4 SEC 22 T15S RI5W; UND 1/4 INT IN SE/45E/4 SEC

$ & M/2NE/4 SEC 17; UND 1/2 INT IN N/25E/4 & SW/4SE/4 & S/2NE/4 SEC 7 & LESS UND

6 AC INT OUT OF W/2SW/4NE/4 SEC 7 T15S RI4W.

($270041 928-488 T/5MALE - 1/2 OF 1% TO LINDA PICKET & ASS'D TO HER)
                                                                                                                                                                                                                                                                                                                                                                                                                 CLAUSE RAYMOND & SALLY
182 MALLET RD Certify No. 71024352080000348313
ARNAUDVILLE LA 70512
                                                                                                                                                                                                                                                                                                                                                                                                                      $86.55 WITH INTEREST AND COST TO BE ADDED.
                                                                                                                                                                                                                                                                                                                                                TAXES OWED ARE
                                                                                                                                                                                                                                                                                                                                                                                                                  SUBD LOTS
IMPS-NON H/S
                                                                                                                                                                                                                                                                                                                                                                                                                                                                                                                     300
                                                                                                                                                                                                                                                                                                                                               280
LOTS 4 & 5 BLK 3 UNIT 5 HOLLY BEACH SUB OF SEC 10-12 T15S R11W
(#201200 628-199).
                                                                                                                                                                                                                                                                                                                                                                                                                  CLOLINGER DONNA ANN DUKE
14143 OLD HWY 49 Certify No. 71024352080000348337
GULFPORT MS 39503
                                                                                                                                                                                                                                                                                                                                                0501028600.00
                                                                                                                                                                                                                                                                                                                                                                                                                      $13.43 WITH INTEREST AND COST TO BE ADDED.
                                                                                                                                                                                                                                                                                                                                                TAXES OWED ARE
                                                                                                                                                                                                                                                                                                                                                                                                                  SUBD LOTS
                                                                                                                                                                                                                                                                                                                                             SURD LOTS 90

SOX INT IN ALL THE FOLL PER T/SALE #270042:
80% INT IN ALL THE FOLL PER T/SALE #264809:
80% INT IN ALL THE FOLL PER T/SALE #264809:
80% INT IN ALL THE FOLL PER T/SALE #264809:
80% INT IN ALL THE FOLL:
806 AT 80 COR 80 LOT 9 0F J B CONSTANCE SUB #4 LOC IN SEC 8 T155 R12W & SEC 44
8155 R13W, N ALONG W BDY OF LOT 9, 100 FT, E PRL WITH KATHY DR 50 FT, S ALDNG E
8DY OF LOT 9, 100 FT, W ALONG N BDY OF KATHY DR 50 FT TO BEG (#147352 361-430)
81904120 (#191899 576-754) (#194597 592-101, 194816 593-436, 194817 593-435,
8194818 593-442, 194819 593-445) (EXCH #223341 732-161).
819249166 852-620 DATION DN PATEMENT FROM ONEITA FAYE NIX)
817/5ALE #264809 909-864/99 20% TO LINDA PICKETT)
8270042 928-490 T/SALE - LESS 20% TO LINDA PICKETT & ASS*D TO HER)
                                                                                                                                                                                                                                                                                                                                                                                                                     COLEMAN DON & GLADYS
                                                                                                                                                                                                                                                                                                                                                                                                                   1975 HWY 6 Certify No. 71024352080000348344
MATCHITCHES I.A 71457
                                                                                                                                                                                                                                                                                                                                                0501029200.00
                                                                                                                                                                                                                                                                                                                                                                                                                    $152.17 WITH INTEREST AND COST TO BE ADDED.
                                                                                                                                                                                                                                                                                                                                                                                                                  SUBD LOTS
MOB HOM-NO H/S
                                                                                                                                                                                                                                                                                                                                                                                                                                                                                                                      300
                                                                                                                                                                                                                                                                                                                                                                                                                                                                                                                      720
                                                                                                                                                                                                                                                                                                                                               LOTS 17 & 46 BLK 4 UNIT 6 HOLLY BEACH, A SUB OF PART OF SECS 10-12 T159 R11W (#174566 492-37) (#218599 709-487) (ADJ #240720 ) (REDEMPT #244
                                                                                                                                                                                                                                                                                                                                                832-468)
                                                                                                                                                                                                                                                                                                                                                832-468)
(SER #SBAR8145622947% TITLE #C3328672)
(#264810 909-866 #265505 912-390)
                                                                                                                                                                                                                                                                                                                                                                                                               COULTER ALICE RICHARDSON
1311 DUPONT Certify No. 71024352080000348368
                                                                                                                                                                                                                                                                                                                                            0501033200.00
                                                                                                                                                                                                                                                                                                                                                                                                               1311 DUPONT
ORANGE TX 77630
                                                                                                                                                                                                                                                                                                                                                                                                                     $38.50 WITH ENTEREST AND COST TO BE ADDED.
                                                                                                                                                                                                                                                                                                                                                                                                                BRACK MARSH
                                                                                                                                                                                                                                                                                                                                                                                                                                                                                                                   258
                                                                                                                                                                                                                                                                                                                                        ### 258

### 10TAL ACRES: 42.645 ACS.

### 10TAL ACRES: 42.645 ACS
                                                                                                                                                                                                                                                                                                                                            185) ..
                                                                                                                                                                                                                                                                                                                                                                                                                ELLENDER LUTHER (MRS)
W MPS INHN FUSS Certify No. 71024352080000348405
                                                                                                                                                                                                                                                                                                                                            0501050500..00
                                                                                                                                                                                                                                                                                                                                                                                                                  % MRS JOHN FUSS
2202 INTERNATIONAL
ORANGE TX 77630
                                                                                                                                                                                                                                                                                                                                                                                                                      $10.44 WITH INTEREST AND COST TO BE ADDED.
                                                                                                                                                                                                                                                                                                                                                                                                                  OTHER LOTS
                                                                                                                                                                                                                                                                                                                                            ### TOTAL ACRES: .2257 ACS.
25% INTEREST IN ALL THE FOLL PER T/SALE #270044:
75% INTEREST IN ALL THE FOLL:
85% INTEREST IN ALL THE FOLL:
HID 1/3 INT IN THE FOLL: E 5 ACS OFF N 9 ACS OF N/2W/2SW/4SE/4 SEC 12 TISS R15W (LESS 1 AC).
(#2587964 894-730 LESS 15% PER T\SALE TO HOWARD ROMERO)
(#254812 909-870 25% T/SALE TO HOWARD ROMERO)
                                                                                                                                                                                                                                                                                                                                              ($264812 909-870 25% T/SALE TO HOWARD ROMERD)
($270044 928-494 T/SALE - LESS 75% TO HOWARD ROMERD & ASS'D TO HIM)
                                                                                                                                                                                                                                                                                                                                                                                                                                                                                                Certify No. 71024352080000348436
                                                                                                                                                                                                                                                                                                                                                                                                                  FISK TROUNG THI
                                                                                                                                                                                                                                                                                                                                            0501054100.00
                                                                                                                                                                                                                                                                                                                                                                                                                  10078 S WYECLIFF DR
HIGHLANDS RANCH CO 80126
                                                                                                                                                                                                                                                                                                                                                                                                                      $59.69 WITH INTEREST AND COST TO BE ADDED.
                                                                                                                                                                                                                                                                                                                                             TAXES OWED ARE
                                                                                                                                                                                                                                                                                                                                                                                                                  SUBD LOTS
                                                                                                                                                                                                                                                                                                                                                                                                                                                                                                                     400
                                                                                                                                                                                                                                                                                                                                            LOTS 1 & 2 BLK 12 OF DCEAN VIEW, OF PORT OF SEC 34 & 35 T15S R13W ($192415 580
                                                                                                                                                                                                                                                                                                                                                                                                                                                                                              Certify No. 71024352080000348450
                                                                                                                                                                                                                                                                                                                                                                                                               GARWOOD JOHN M
                                                                                                                                                                                                                                                                                                                                            0501058100.00
                                                                                                                                                                                                                                                                                                                                                                                                                  3649 CHEVY CHASE
                                                                                                                                                                                                                                                                                                                                                                                                                 HOUSTON TX 77019
                                                                                                                                                                                                                                                                                                                                                                                                                    $7.16 WITH INTEREST AND COST TO BE ADDED.
                                                                                                                                                                                                                                                                                                                                            TAXES OWED ARE
                                                                                                                                                                                                                                                                                                                                                                                                                CLASS III-W
                                                                                                                                                                                                                                                                                                                                          * TOTAL ACRES: A.3394 ACS.

** TOTAL ACRES: TOTAL ACCOUNT A
                                                                                                                                                                                                                                                                                                                                                                                                                 BRACK MARSH
                                                                                                                                                                                                                                                                                                                                                                                                             JEFFER SCOTT H Certify No. 71024352080000348788
9564 W TAMPA DRIVE
BATON ROUGE LA 70815
                                                                                                                                                                                                                                                                                                                                                                                                                     $7.47 WITH INTEREST AND COST TO BE ADDED.
                                                                                                                                                                                                                                                                                                                                          TAXES OWED ARE
                                                                                                                                                                                                                                                                                                                                                                                                           SUBD LOTS
                                                                                                                                                                                                                                                                                                                                       508 LUIS 500 LUIS 500

79% INTEREST IN THE FOLL PER T/SALE $270045:
50% INTEREST IN THE FOLL:
50% INTEREST IN THE FOLL:
50% INTEREST IN THE FOLL:
50% TS M/L & BELNG W/2N/2 LOT 7 BLK 4 PLAT OF BLKS 1, 2, 3, & 4 J B CONSTANCE
SUB #4 IN W/2 SEC 44 & 43 TISS R13W (#202041 633-574). (#209675 670-175).
(#259967 894-736 LESS 50% PER T/SALE TO RICHARD BURBANK & ASS'D TO HIM)
(#270045 928-496 T/SALE - LESS 1% TO RICHARD BURBANK & ASS'D TO HIM)
                                                                                                                                                                                                                                                                                                                                                                                                              KEOWH ALVIN V ET AL Certify No. 71024352080000348818
                                                                                                                                                                                                                                                                                                                                          0501080800.00
                                                                                                                                                                                                                                                                                                                                                                                                               P O BOX 337
IOLA TX 77861
                                                                                                                                                                                                                                                                                                                                                                                                             $71.62 WITH INTEREST AND COST TO BE ADDED.
                                                                                                                                                                                                                                                                                                                                            TAXES OWED ARE
                                                                                                                                                                                                                                                                                                                                                                                                               BRACK MARSH
                                                                                                                                                                                                                                                                                                                                          * TOTAL ACRES: 79.60 ACS.
LESS 1/2 OF 1% PER T/SALE $270046 IN THE FOLL:
UND 1/2 INT IN THE FOLL DES PROP:
LGTS 1, 2, 3, 4, 5, & 6 FRL SEC 31 T128 R14W, CONTG 160 ACS ($161230 421-131).
(#214078 694-352) ALVIN KEOWN - USUFRUCT; BRITE DIVINITY SCHOOL - FULL OWNER-SHIP. (*79/386)
                                                                                                                                                                                                                                                                                                                                             941P. (*†9386)
(*255891 980-67) (*255913 880-114 ALVIN KEOWN TO CLEBN H HOGAN JR & ELLA)
(*270046 928-498 T/SALE – 1/2 OF 1% TO LINDA PICKETT & ASS'D TO HER)
                                                                                                                                                                                                                                                                                                                                                                                                                LAGMEAUX AARON PAUL Certify No. 71024352080000348825
2339 GULF BEACH HWY
CAMERON LA 70431
#328.24 MITH INTEREST AND COST TO BE ADDED.
                                                                                                                                                                                                                                                                                                                                              TAXES OWED ARE
                                                                                                                                                                                                                                                                                                                                                                                                                  SUBD LOTS
MOB HOM-NO H/S
                                                                                                                                                                                                                                                                                                                                                                                                                                                                                                                      720
                                                                                                                                                                                                                                                                                                                                                                                                                  MOB HOM-HO H/S
                                                                                                                                                                                                                                                                                                                                            LOTS 8, 9, 54, & 55 OF BLK 1 UHIT 3 OF HOLLY BDH A SUB OF PART DF SECS 10, 11. 
& 12 T155 R110 (#146135 355-457). 
(TRL #1-1991 AMBRO 12X60 SER# 21G8797D) (TRL #2-1977 BUCCANEER 12X50 SER# 2772445986B) (#260382 896-140)
                                                                                                                                                                                                                                                                                                                                           0501089200.00
                                                                                                                                                                                                                                                                                                                                                                                                                %H GAYLE MARSHALL Certify No. 71024352080000348924
                                                                                                                                                                                                                                                                                                                                                                                                              AN GALLE MARSHALL GETS
624 ORCHARD DR
LAKE CHARLES LA 70605
                                                                                                                                                                                                                                                                                                                                                                                                               $14.92 WITH INTEREST AND COST TO BE ADDED.
                                                                                                                                                                                                                                                                                                                                            TAXES OWED ARE
                                                                                                                                                                                                                                                                                                                                                                                                           SUBD LOTS
                                                                                                                                                                                                                                                                                                                                                                                                                                                                                                             100
                                                                                                                                                                                                                                                                                                                                           BEG AT A PT ON N LIME OF CONTINUATION OF R/W BETWEEN BLK A & B OF ORAN TRAHAN SUB IN S PORTION OF SEC 9 TISS RI2W WHICH PT IS 75 FT E FROM SE COR OF LOT B OF BLK B OF SD DRAN TRAHAN SUB, FROM SD PT OF BEG RUN NE DIR ON N LINE OF CONTINUATION OF SD R/W 25 FT, N 50 FT, SW PRL W/N LINE OF SD CONTINUED R/W 25 FT, S 50 FT TO PT OF BEG, LOCATED IN E/2E/2 OF SEC 8 TISS RI2W (#126711 282-54).
                                                                                                                                                                                                                                                                                                                                                                                                               MCGILL UNIVERSITY Certify No. 71024352080000348962
688 SHERBROOKE ST WEST
SUITE 1490
MONTREAL QUEBEC
                                                                                                                                                                                                                                                                                                                                                                                                               $175.76 WITH INTEREST AND COST TO BE ADDED.
                                                                                                                                                                                                                                                                                                                                             TAXES DWED ARE
                                                                                                                                                                                                                                                                                                                                                                                                                CLASS III-W
CLASS III
CLASS IV
BRACK MARSH
                                                                                                                                                                                                                                                                                                                                        # TOTAL ACRES; 117.9 ACS.
AN UND 32-1/2% INT IN & TO THE FOLL DES PROP, TO WIT: AN UND 7/32 INT IN 320
ACS OF LAND BEING N/28/2 OF SEC 1 & N/28E/4 SEC 2 T158 R15W & N/28W/4 SEC 6
T158 R14W LESS UND 4 ACS HERETOFURE SOLD LEAVING A BALANCE OF 66 ACS. THE W
3/4 OF LOT 8 OF PAVELL SUB IN SEC 6 T158 R14W & SEC 31 T148 AT M4W SD 3/4 OF SD
LOT COMPRISING 93.75 ACS FROM WHICH 11 ACS HAVE BEEN SOLD LEAVING A NET BALANCE
OF 82.75 ACS. ALL OF NE/ANE/4 SEC 8 T158 R15W CONTG 40 ACS. THE S/2 & W/2
N/28E/45W/4 SEC 15 T158 R15W CONTG 30 ACS. E/ZNW/ASE/4 SEC 22 T158 R15W CONTG
CO ACS. AM UND 1/4 INT IN 120 ACS OF LAND BEING N/ZNE/4 OF SEC 17 & SE/4SE/4
SEC 8 T158 R14W SD INT COMPRISING 30 ACS. AM UND 1/2 INT 1200 ACS OF LAND
CONSISTING OF S/2NE/4, N/2SE/4 & SW/4SE/4 OF SEC 7 T158 R14W. LESS 6 ACS HERETO
FORE SOLD LEAVING A NET OF 94 ACS. (T/SALE #2208B22 665-583)
(#2208B0 931-558 REDEMPTION FROM LINDA FICKETT OF T/SALE #2648IS)
(#270851 931-558 REDEMPTION FROM GEORGE FIAS OF T/SALE #2648IS)
(#270851 931-558 REDEMPTION FROM GEORGE FIAS OF T/SALE #2648IS)
(#270851 931-559 REDEMPTION FROM GEORGE FIAS OF T/SALE #2648IS)
1% INTEREST IN ALL THE FOLL PER T/SALE #270039:
THE W 50 FT TO PROP DES AS BEG AT A PT ON N SIDE OF PUB R/W AT A PT WHERE W LINE
OF E/2 OF FRAC SEC 44 T15S R13W, INTERSECTS, E 150 FT, N 150 FT, N 150 FT, S 150
FT TO PT OF BEG, W/CAMP (#142531 339-792, #172158 478-570).
(*270039 928-484 TAX SALE -- LESS 99% TO RODNEY GUILBEAUX & ASS'D TO HIM)
                                                                    0501099000.00 | MILLER ROY | Certify No. 7102435208000034 | 1117 WILLOW ST | DERIDDER LA 70634 | TAXES OWED ARE | $5.97 WITH INTEREST AND COST TO BE ADDED.
                                                                                                                                                                                                                                                                                                                                                                                                                                                                                         Certify No. 71024352080000349006
                                                                     MEAUX MARIE E Certify No. 71024352080000348047
227 N HESPERIN SL - APT B
COLLINSVILLE IL 62234
                                                                                                                                                                                                                                                                                                                                           $UBB_LOTS 40

$UBB_LOTS 40

*** ADJ_LOTS AS PER LTC #29 (1989) ***
LOT 3 BLK 3 UNIT A GULF TERRACE A SUB OF PART OF SEC 9 TISS R12W (#157963 406-
                                                                                                                                                                                                                                                                                                                                            731).
                                                                                                                                                                                                                                                                                                                                                                                                                                                                                                                                                                                           Cont. on Page 10.
```

HOUSE GLENN C JR Certify No. 71024352080000349716 153 SAGE RD HOUSTON TX 77056-1417

\$5.27 WITH INTEREST AND COST TO BE ADDED.

T12S RIOW (.125 AC) (.0278 AC INT).
TRACT 2:
UND 5764 INT IN W 5 ACS OF S 10 ACS OF N 20 ACS OF LOT 9 OF E DOIRON SUB OF SECS 36-39 INCLUSIVE, T12S RIOW. (.390625 ACS) (.0868 AC INT)
(**157703 A05-424 SUCC GLENN C HOUSE)
UND 1/16 INT IN THE FOLL 2 TRACTS:
TRACT 1:
UND 1/4 INT IN 1.00 ACS IN A SQUARE IN THE SE COR OF LOT 11 (OR SE/4SE/4) SEC 21 Y12S RIOW. (.25 ACS) (.0417 ACS)
TRACT 2:
UND 5/32 INT IN W 5 ACS OF S 10 ACS OF N 20 ACS OF LOT 9 OF E DOIRON SUB OF SECS 36-39, INCLUSIVE T12S RIOW (.78125 ACS) (.1302 AC INT)
(**157725 405-592 SUCC MARY C HOUSE)

UND 1/8 INT IN 1.00 ACS AQUARE IN THE SE COR OF LOT 11 (OR SE/4SE/4) SEC 21 T125 R10W (.125 AC) (.0278 AC INT).

0601049700.00

TAXES OWED ARE

OTHER LOTS

* TOTAL ACRES: ,2865 ACS. UND 1/3 INT OF UND 2/3 INT IN THE FOLL 2 TRACTS:

```
HURD ROBERT L & LILLIAN

2500 HWY 38 Certify No. 71024352080000349723
                                                  $26.99 WITH INTEREST AND COST TO BE ADDED.
 CLASS 11T 1.54

** TOTAL ACRES: 7.2484 ACS.
BEG AT SW COR OF SEC 41 T12S R10W, THEN N 42DEG E UP W LINE SEC 41, 1171 FT,
9 6DEG 30HIN E 147 FT, N 84DEG 15MIN E 268.5 FT, N 1DEG 36MIN W 156 FT, E 279.3
FT, S 1DEC 36MIN B 907.4 FT TO S LINE SEC 41, THEN W BETWEEN SEC 41 & 42 367.6
FT TO PT OF BEG. (4241512 818-454 R HURD TO N JINKS) (#241516 918-464 R HURD TO G
PORTIE) (#2478157 818-465 BDRY AGMT) (#242626 823-852 R HURD TO L HURD)
(#24794 846-747 R HURD TO W PEARCE) (#247995 846-749 R HURD TO L PEARCE)
(#248011 846-799 R HURD TO R MADDOX) (#248142 847-798 CORR)
(#252848 865-464 R HURD TO J THIBDDEAUX) (#252742 866-556 R HURD TO C RRBUN)
(#258719 891-57 R HURD TO L WHATLEY) (#261006 898-170 R HURD TO K ANGE) (#262533 902-853 R HURD TO L PEARCE)
                                                  MELANCON KATHY Certify No. 71024352080000349839
2022 PECAN FOREST COURT
RICHMOND TX 77469
                                                    $40,86 WITH INTEREST AND COST TO BE ADDED.
 BRACK MARSH 6

** TOTAL ACRES: 11.774 ACS.
AN UND 1/3 OF 72/135 INT IN & TO THE FOLL:
AN UND 1/3 OF 72/135 INT IN & TO THE FOLL:
AN UND 10 AC INT IN W/2SE/4NE/4 SEC 33 112S RIOW. AN UND 1/2 INT IN SW/4SW/4
SEC 28; AM UND 1/2 INT IN E/2SE/4 SEC 29 LESS 1 AC ALL IN T12S RIOW. CONTG
66.2318 ACS.
(BK 4 PG 392) (*43855) (*444098) (SUCC OF ALTON DUGAS *174470 490-214)
(*181187 522-793) (LETTIE BURKHOLDER ET AL
10 JAMES ROV DUCOTE .7424 AC *221569 723-550 & ASS'D TO HIM) (SUCC BEWLAH DUGAS
488240 156-76) (*228442 755-377 SUCC BERNICE CURRIE- LEON CURRIE & USUFRUCT
LEON CURRIE II & DAVID CURRIE 1/12 INCL IN THIS ASSM'T).
(**248303 B48-578 AFFID) (*248304 848-579 SUCC ALTON DUGAS) (**248305 B48-582
AFFID) (**248305 B48-583 SUCC BERNICE DUGAS CURRIE) (**250667 857-831 J DUGAS ETAL
TO J BROWN) (**252406 865-151 J DUGAS ET AL TO C JOHNSON).
                                                 NEW THEZ
3805 BROOK SHADOWS CT Certify No. 71024352080000349877
ARLINGTON TX 76016
                                                    $15.78 WITH INTEREST AND COST TO BE ADDED.
   * TOTAL ACRES: 1.0 ACS.

# TOTAL ACRES: 1.0 ACS.
UHD 1 AC INT IN UHD 25 AC INT IN 100 AC TRACT IN SEC 43 T128 R10W (*138629 324-752) (*138624 324-750).
                                                  PEEK DOROTHY DUHOM Certify No. 71024352080000349907
                                                     $15.43 WITH INTEREST AND COST TO BE ADDED.
  TAXES OWED ARE #15.43 WITH INTEREST AND COST TO BE ADDED.
CLASS III

# TOTAL ACRES: 3.84 ACS.
1/8 INT IN & TO THE FOLL DES PROP: UND 1/7 INT IN UND 6/12 INT IN SE/4SE/4
SEC 5, E/ZNE/4 SEC 8, W/2SE/4, E/2SW/4, SE/4NW/4 SEC 13, SW/4NW/4 SEC 15 TI3S
R10W. UND 1/2 INT IN FRL SW/4NE/4 SEC 13 TI3S R10W. CONTG 30.71 ACS. (3.84
ACS) (#150785 375-747).
                                                  RUSSELL LAVERNIA Certify No. 710243520800009921
X NORWICK B HARRISON
P 0 ROX 2521
GRANTIE SHOALS TX 78454
                                                    $24.89 WITH INTEREST AND COST TO BE ADDED.
 OTHER LOTS 10

** TOTAL ACRES: 8.27 ACS.
AN UND 1/36 INT IN FOLL: BEG AT THE SE COR OF LAND OF ISAAC DOIRON BEING THE N 29.6 ACS OF LOT 3 OF DOIRON SUB OF SECS 36 TO 39 1125 R10W & IRR SECS 46-49 T125 R70W, THENCE W TO W
LINE OF SAID LOT 3 THENCE S 22 CHS 75 LKS, THENCE E TO THE E LINE OF LOT 3,
THENCE N TO PT OF BEG; 20 ACS. AN UND 1/6 INT IN LOT 1 OF DOIRON SUB OF SECS 46 TO 49 INC. LESS 5-1/2 ACS IN NE COR SOLD TO F.D. O'RRYAN LESS 1 AC SOLD TO
EVA RHODES LEAVING 66 ACS (IN 60) UND 1/36 INT IN S 21.53 ACS OF LOT 3 OF
DOIRON SUB LESS A 2 AC INT SOLD BY EMAILE DOIRON AN UND 1/6 INT IN E/2
FRL SEC 44 (80.665 AC). W/2W/2E/2 FRL SEC 44 LESS 1/4 INT OR 1.43 ACS SOLD TO
ELMO P. TINNEY T12S R9W & 10W.
                                                 WELLER GEORGE W Certify No. 71024352080000349952
                                                    $15.78 WITH INTEREST AND COST TO BE ADDED.
01HER LOTS 90

** TOTAL ACRES: 01999375 ACS
CLESS 1/32 OF 1% PER T/SALE#270058 IN THE FOLL:)
02% INTEREST IN THE FOLL: AN UND 1.50 ACS OF LAND IN AND TO SURFACE RIGHTS
07 LOT 8 OF E.DOIRON SUB OF SEC 36-39 T12S RIOW.
(**259977 894-756 LESS 4% FER T/SALE TO LUDA PICKETT)
(**264825 909-896 LESS 98% FER T/SALE TO LUDA PICKETT)
(**270058 928-522 T/SALE - 1/32 OF 1% INT TO LINDA PICKETT & ASS'D TO HER)
                                                1 PERSONAL
GRAND GOLDKING LLC Certify No. 71024352080000349983
TWO SHELL PLAZA
777 WALKER ST - STE 2450
HOUSTOM TX 77002
$55,845.30 WITH INTEREST AND COST TO BE ADDED.
     MASTERS RESOURCES LLC Certify No. 71024352080000349990
5718 WESTHEIMER - SUITE 1080
HOUSTON TX 77057
   TAXES OWED ARE $14,873.48 WITH INTEREST AND COST TO BE ADDED.
1200004500.00 JTH ROBERSONS EMERGY CORP
F 0 ROX 729 Certify No. 71024352080000350088
BENTON LA 71004
TAXES GUED ARE $12,781.18 WITH INTEREST AND COST TO BE ADDED.
                                                                         MERMENTAU MINERAL LAND CO $1 - $215824
MERMENTAU MINERAL LAND CO $2 - $197469
                                               MAXIMUM ENERGY INC Certify No. 71024352080000350095
TAXES OWED ARE $1,101.29 WITH INTEREST AND COST TO BE ADDED.
                                           STRATCO OPERATING CO INC Certify No. 71024352080000350125
AFFILIATED TAX CONSULTANTS
P O BOX 1627
HENDERSON TX 75653-1427
                                           $579.23 WITH INTEREST AND COST TO BE ADDED.
                                               TORRENCE CARLEVISION USA INC 8 LAKELAND CIRCLE Certify No. 71024352080000350132 JACKSON MS 39216 $541.62 WITH INTEREST AND COST TO BE ADDED.
                                                  V J VENDING MACHINES
4444 KIRKMAN Certify No. 71024352080000350156
LAKE CHARLES LA 70405
$291.87 WITH INTEREST AND COST TO BE ADDED.
                                           ALPINE ENERGY Certify No. 71024352080000350163
4925 GREENVILLE AVE - STE 1022
DALLAS TX 75206-4018
$4,943.75 WITH INTEREST AND COST TO BE ADDED.
                                                                                                                           60
                                                                                                                     1790
                                                                                                        Certify No. 71024352080000350170
  TAXES OWED ARE $1,545.85 WITH INTEREST AND COST TO BE ADDED.
                                                                                                                      5130
4680
GAS WELL (1) ~ SER NO: 199483 / J A DAVIS #1
SWD WELL (1) ~ SER NO: 972334 / J A DAVIS-SWD #1
LEASE: BACKRIDGE-ONSHORE SEC 23 T14S R9W
                                                 CONSULIDATED CRANES Certify No. 71024352080000350187 % TESORO MARINE SERVICES ATTN: DWIGHT SAVOIE P O BOX 476 CAMERON LA 70631
  TAXES OWED ARE $6,339.44 WITH INTEREST AND COST TO BE ADDED.
                                                     F O BOX 310 Certify No. 71024352080000350248
GALLIANO LA 70354
   TAXES OWED ARE $15,810.78 WITH INTEREST AND COST TO BE ADDED.
```

WATERCRAFT

WATERCRAFT

1300022650.00

1300031300.00

MZV SHOOTING STAR

EQUIPMENT LOC @ M-I DRILLING

PART W/F #10

M/V "OSCA DISCOVERY" - WORKING FOR AB DOCK SERVICES

FAXES OWED ARE \$12,871.13 WITH INTEREST AND COST TO BE ADDED.

EASED EQUIP 81680

STARFLEET MARINE CERTRANSPORTATION INC.
4 SEAFOOD DRIVE
MT PLEASANT SC 29464

TAXES OWED ARE \$4,160.31 WITH INTEREST AND COST TO BE ADDED.

1377750 1377750

Certify No. 71024352080000350460

HELLON US LEASING PROPERTY TAX DEPT 525 HARKET ST #3500 SAW FRANCISCS CA 94105-2743

SWAN CREW BOATS INC P 0 BOX 146 Certify No. 71024352080000350477 CHALMETTE LA 20044-0146 1300031550.00 TAXES ONED ARE \$6,452.90 WITH INTEREST AND COST TO BE ADDED. WATERCRAFT M/V MISS NATALIE V J VENDING SERVICE INC
A444 KIRKMAN ST Certify No. 71024352080000350507
LAKE CHARLES LA 70405
\$100.85 WITH INTEREST AND COST TO BE ADDED. 1300034600.00 TAXES OWED ARE # & E 640 *2000 ASSMT #: 1300023450 MACHINES LOC AT SPORTSMANS LOUNGE, CAMERON LA 4 PERSONAL GRAND GOLDKING LLC Certify No. 71024352080000350514 % GOLDKING GPERATING CO 777 WALKER ST - SUITE 2450 HOUSTON TX 77002 TAXES OWED ARE \$21,159.91 WITH INTEREST AND COST TO BE ADDED. PIPELINES 0 & G EQUIP WELLS #2000 ASSMT #: 1400001750 LACASSANE CO B #1 - #123093 LACASSANE CO B #6 - #163642 LACASSANE CO B #10 - #211109 LACASSANE CO B #4 - #130220 LACASSANE CO B #8 - #169112 LACASSANE SWD - #970841 GREAT SOUTHERN DIL & GAS CO P 0 BOX 52707 Certify No. 71024352080000350521 LAFAYETTE LA 70505 \$6,097.29 WITH INTEREST AND COST TO BE ADDED. TAXES OWED ARE PIPELINES O & G EQUIP WELLS 38530 1400001900 *2000 ASSMT #: 14000 HDLLAND #1 - #163795 HOLLAND SWD - #970728 5 PERSONAL BOGA PRODUCTION INC
7044 ROAD 134 Certify No. 71024352080000350569
BAY ST LOUIS MS 39520-9444
\$6,858.72 WITH INTEREST AND COST TO BE ADDED. 1500000900.00 PIPELINES 3370 3500 39100 O & G EQUIP WELLS 37100

1 OIL WELL 2 CAS WELLS

NOBLE CRAIN #1-#141410 (OIL), ARCO-LONE STAR -#143786 (GAS), RA CRAIN SUA; NOBLE
CRAIN-#142393 (GAS)

ALL LOC IN BLUE BUCK POINT #1688 SEC 35 T148 R16W- JOHNSON BAYOU LAGNEAUX'S DME STOP INC 2339 GULF BEACH HUY **Certify No. 71024352080000350590** CAMERON LA 70631 \$598.30 WITH INTEREST AND COST TO BE ADDED. TAXES OWED ARE INVENTORIES 1500 1800 110 600 MISC PROPERTY 1500005600 PETROLEUM CAPITAL LLC 7229 MCCALLUM RLVD Certify No. 71024352080000350613 DALLAS TX 75252 1500007950.00 \$4,462.57 WITH INTEREST AND COST TO BE ADDED. PIPELINES 4050 O & G EQUIP 20430 CAMERON PARISH SCHOOL BOARD #1 - SER #224358 6 PERSONAL OPMI OPERATING COMPANY 6575 W LOOP SOUTH Certify No. 71024352080000350668 9ULTE 493 BELLAIRE TX 77401 1600009400.00 TAXES OWED ARE \$596.19 WITH INTEREST AND COST TO BE ADDED. O & G EQUIP WELLS *2000 ASSMT #: 1600003760 4 OIL WELLS #184138, 187597, 187955, 194526 LOC IN EAST HACKBERRY T128 R10W On the date of sale, I will sell such portions of the property as each debtor will point out and in case the debtor will not point out sufficient property, I will at once and without further delay, sell the least quantity of said property of any debtor which

any bidder will buy for the amount of taxes, interest and costs due by the said debtor.

The sale will be without appraisement for cash in legal tender money of the United

States, and the immovable property sold will be redeemable at any time for the space of three years by paying the price given, including costs and five per cent penalty thereon with interest at the rate of one percent per month until paid.

James R. Savoie

JAMES R. SAVOIE, SHERIFF AND

EX-OFFICIO TAX COLLECTOR

WITNESSES: Belinda K. Dockins Carla H. Richard

NOTICE MORTGAGE CREDITORS

In conformity with Section 63 of Act of 1888, notice is hereby given to all parties holding mortgages upon real estate, located in the Parish of Cameron, State of Louisiana, on which the taxes for the year 2001 have not been paid, that I will be in the sale of the same at the courthouse door in which the Civil Court is held on, WEDNESDAY, MAY 15, 2002

and that a number of pieces of said property so delinquent are now being advertised by posting in conformity with the law preparatory to such sale. The attention of all mortgage creditors is especially called to these advertisements to tax sale and they are warned to take such steps to the sale as may be necessary to protect their interests.

JAMES R. SAVOIE, SHERIFF AND EX-OFFICIO TAX COLLECTOR CAMERON, CAMERON PARISH, LOUISIANA

In pursuance to law, I did advertise and make the following publication by advertising from the 11th day of April to the date of sale, the within notice of sale in the following as follows, to-wit: THE CAMERON PARISH PILOT, official journal of Cameron Parish, Louisiana.

James R. Laucie JAMES R. SAVOIE, SHERIFF AND EX-OFFICIO TAX COLLECTOR Cameron, Cameron Parish, Louisiana

WITNESSESS:

Belinda K. Dockin Carlatt. Richard

FILED: April 8, 2002

Carl E. Brownand

CARL E. BROUSSARD CLERK OF COURT CAMERON PARISH, LOUISIANA

CAMERON PARISH SCHOOL

NOTICE FOR BIDS The Cameron Parish School Board will receive bids until the hour of 11:00 a.m., Thursday May 2, 2002, for floor tile and mastic removal at various schools.

Specifications and bid sheets may be obtained from Ron Vining at the Cameron Parish School Board Office, 246 Dewey Street Cameron, La. 70631, Phone: 775-5934 ext. 14.

The Cameron Parish School Board reserves the right to reject any and all

By: /s/ Judith Jones RUN: March 28, Apr. 4, 11, 2002 (M-64)

RUN: Apr. 11,

May 9 (A 29)



Women's Health

Pelvic Pain?

How Do I Know If I Have **Endometriosis?**



For at least six months have you had...

- 1. Pelvic Pain? The pain may have a monthly pattern, for example, being the worst during your period and/or mid-cycle. Some have constant pain.
- 2. Fatigue, exhaustion, low energy?
- 3. Diarrhea, painful bowel movements, or other stomach upset at the time of your period?
- 4. Stomach bloating and swelling?
- 5. Heavy or irregular menstrual bleeding?

If you've answered yes to any of these questions, talk to your doctor.

Your symptoms may be a sign of a more serious problem—endometriosis. You're not alone. We've been there.

And we've been helping others

with endometriosis for 22 years. Chances are, we can help you, too. www.endometriosisassn.org

 $(800)\ 992 \text{-} 3636$