

Joseph Boudreaux

## **Boudreaux** rites held in Creole

Funeral services for Joseph Hubert "Barro" Boudreaux, 83, of Creole were held Wednesday, April 17, at Sacred Heart Catholic Church in Creole, with Monsignor Melancon officiating. Burial was in the Sacred Heart Cemetery in Creole, under the direction of Hixson Funeral

He died Monday, April 15 in a Lake Charles hospital

Mr. Boudreaux was a lifelong resident of Creole. He served in the Coast Guard in World War II, and was a member of the Cameron Coast Guard in World War II, and was a member of the Cameron Parish Coast Watchers. He was an oil field worker, after which he worked as a guide for Hawkins Hunting Club and Crain Bros. Hunting Club for 41 years.

He retired after 21 years of service with the Department of Motor Vehicles in Cameron. He was a member of the Knights of Columbus Charter 3014. He was a founding member and the accordion player of Barro and the Teardrops, a band which recorded French/Cajun music, from 1972 to 2000.

He is survived by his wife, Ida Marie (Swire) Boudreaux; four sons, Melvin Joseph Boudreaux, Buffalo, Tex., John Marshall (Butch) Boudreaux, Lake Charles, Larry Paul Boudreaux, Grand Chenier, and Neil(Tommy) Thomas Boudreaux, Creole; nine grandchildren and five great-grandchildren, one brother, John Garland Boudreaux, Creole, and one sister, Mrs. Veda Conner,

## Playoff bound!

The South Cameron Lady Tarpons, district 5-1A champions smashed Dunham 26-0 in the first round of the playoffs on Tuesday. Dunham is the third place team from district 6.

The Lady Tarpons will now travel to St. John's for the regional round. St. John's defeated Delcambre 4-3 in the bi-district round.

Grand Lake drew a bye in the first round and will host Vidrine in the regional round. Vidrine defeated Northlake 15-3 to advance to the next round.

Hackberry Mustangs lost to Acadiana Prep

Look for stats on all playoff games next week.

# School board stays with its first plan

By GENEVA GRIFFITH

A motion to rescind the reapportionment plan that it had adopted in February was voted down 4-2 by the Cameron Parish School Board at its April meeting Monday.

Clifton Morris of Johnson Bayou, who under the February plan would be in the same district along with Marvin Trahan of Cameron, made the motion to rescind the earlier action.

However, the motion failed as only Morris and new board member Dorothy Theriot voted in favor. Voting no were Pat Howerton, Glenda Abshire, Tony Johnson and Marvin Trahan.

Morris displayed a map showing the seven districts plans recently adopted by the Police Jury which left current jury districts basically as they are but added a seventh juror. He said that he believed the school plan to be illegal.

Teddy Broussard, Grand Chenier resident, also spoke against the school board plan and said he plans to file a com-plaint with the Justice Department.

Mrs. Theriot, who was recently elected to the board, received her oath of office prior to the school board meeting. She replaced Bill Morris who was recalled in a recent election.

In the regular meeting the board awarded a mineral lease on Section 16-15-15, on the west end of Johnson Bayou to Basin Properties, Inc. for \$160,000 and the low bid for a special education classroom of \$23,226 at Grand Lake High School.

Stephanie Rodrigue, Supervisor of Curriculum and Instruction, announced that 61 students from the parish had

placed in the first five positions in the District Rally at McNeese State University on March 23, 2002 with 10 first place, 14 second place, 14 third, 16 fourth place and 7 fifth place winners.

The board recognized student representatives from school clubs, organizations and fair award winners, including Eagle Scout, 4-H clubs, Student Councils, etc.

It was reported that Tracy Myers, home economics teacher at South Cameron High had purchased an electric embroidery machine with a grant she had received for her classroom and displayed a quilt made on the machine.

The board approved a revision to the Student Code of Conduct file to include cameras. The code now reads "Possession and/or use of radios, TVs, tape recorders and or electronic games, cameras, etc. (Not being used as instructional aids under the supervision ad with the knowledge of the teacher)."

The board approved the sending of letters of support to the legislative delegation and Gov. Foster for a state pay raise for teachers and support person-

The following appointments were made: Sethie Trosclair, Assistant Principal at South Cameron High School. Julie H. Computer Technician, Joyce Conner, sweeper (6 hr.) at South Cameron High school, and Charlene Morgan, Child Specific Aide at Grand Lake High School.

Sabbatical leave was granted for Stephanie Rogers, English teacher at South Cameron High School for the fall semester of 2002-2003 only.

## Reapportionment plans told for the parish Both the Cameron Parish of Dan St. to the north side of thing north of Hwy 1143 begin-

**Cameron Parish Police Jury** 

Reapportionment Plan

Dist 3

Dist. 3 \*

Dist. 4

**Cameron Parish School Board** Redistricting Plan

Police Jury and School Board recently adopted reapportion-ment plans as is required by fed-eral law following each U. S. Census every ten years. The Police Jury plan keeps the present six districts basically intact, but also adds a new district in the Big Lake area.

Dist.

Dist. 1

The school board plan keeps the present six districts, but the boundaries are changed significantly in several cases. One big change is that the present Johnson Bayou and Cameron board members will end up in the same district in the upcoming election.

The school board will have

elections this fall. The Police Jury elections are not until

The detailed descriptions of the voting districts under both the Police Jury and School Board plans are as follows: Police Jury Plan

This plan creates a sevenmember jury. All boundaries will stay the same with the following exceptions:

Cameron whole Community will be in District 6. In the past, from Dan St. west to the Ship Channel was in The seventh member district

boundary will include everything west of Hwy. 385/Gulf Highway and everything in Big Lake.

The total population in each Police Jury District is as follows: District 1 - Johnson Bayou/Holly Beach: 892

District 2 - Hackberry: 1699 District Lake/Sweet Lake: 1362

District 4 - Grand Chenier /Muria/Klondike/Lowry: 1630 District 5 - Creole: 1235

District 6 - Cameron: 1965 District 7 - Big Lake: 1345 The Police Jury has sent

their plan to the Člerk of the House, the Secretary of the Senate, the Department of Elections, the Secretary of State, the Registrar of Voters and the Clerk of Court as man-

dated by law. School Board Plan

District 1 comprises Johnson you/Holly Beach and Bayou/Holly Cameron to Broussard Beach Road with exception to the following roads and subdivisions: Alvin St., Maude St., Pierre St., Lloyd St., Phillips 66 Subdivision, Ann St., MacArthur St., C St., starting from the east side

Asa St. to the east side of School St. to the north side of Franklin St. to the north side of Recreation Center Lane and the east side of Amoco Road to East Fork Rd.

District 2 stays the same and is comprised of Hackberry.
District 3 includes all of Big

Lake, the west side of Hwy. 385 and south of the south fork of Black Bayou, everything in Grand Lake and Sweet Lake south of Hwy. 384 to the North

District 4 includes East Creole beginning with everything north of Hwy. 1143 at William Duhon Rd. and with everything south of Hwy. 1143 at F. O. Theriot Rd. heading east, including Chenier Perdue, Muria, Little Chenier, Lowry, everything north of Hwy. 384 to Hwy. 385, everything east of Hwy. 385 to the parish line and everything north of the south fork of Black Bayou to the parish line.

District 5 includes Klondike, Grand Chenier, Mermentau River Road, Oak Grove Hwy., Trosclair Road, everything south of Hwy. 1143 and west of F. O. Theriot Road and every-

## Fawvor gets national recognition

An Apache Corporation employee was presented the Corporate Leadership Award by the Minerals Management Service, a division of the U.S. Department of the Interior, during an awards ceremony in Houston on April 11.

Kim Fawvor, regulatory foreman for the company's Gulf Coast Region, was recognition by MMS Director R.M. by MMS Director "Johnnie" Burton at the annual Industry MMS Awards Program.

Based out of Apache's Lafayette, office, Fawvor was instrumental in developing and refining Apache's Safety and Environmental Management Program for its operations in the Gulf Of Mexico in order to enhance worker safety and minimize impacts to the environ-

Mr. Fawvor's hometown is Grand Chenier.

ning west of William Duhon Road, everything south of West Creole Highway to Jim Daigle's

District 6 starts west of Jim Daigle's Corner and includes the following roads and subdivisions, Teal St., E. Mallard Road, Peshoff Cemetery Rd., Earl Rd., Highland Subdivision, Garber Subdivision, Ridgecrest Subdivision, Cedar Street, VFW Rd., Susan Street, Mildred Street, Bobbies Lane, LaSalle Rd., Fulton Rd, Our Lady Rd., Vejay St., Alvin St., Maude St., Pierre St., Lloyd St., Phillips 66 Subdivision, Ann St., MacArthur St., C St., starting from the east side of Dan St. to the north side of Asa St. to the east side of School St. to the north side of Franklin St. to the north side of Recreation Center Lane and the east side of Amoco Road to East Fork Rd.

The total population in each School Board District is as fol-

District 1 - Johnson Bayou/Holly Beach and a portion of Cameron: 1700 District 2 - Hackberry: 1699

District 3 - Big Lake, Portions of Grand Lake and District 4 - Portions of Grand

Lake and Sweet Lake, Lowry, Little Chenier, Muria, Chenier Perdue, E. Creole: 1630 District 5 - Klondike, Grand

Chenier, Mermentau River Rd., Oak Grove Hwy., portions of Cameron and W. Creole Hwy:

District 6 - A portion of Cameron: 1635
The School Board has sent

their plan to the U. S. Department of Justice as mandated by law and is awaiting pre-clearance.

## Barbecue to be held 28th

The South Cameron Elementary 4th, 5th, and 6th grade students and parents will sponsor a fund raiser consisting of barbecue chicken dinners for \$5, Sunday, Apr. 28 at the K.C. Hall in Creole. Desserts will also be sold. Serving will be at 9 a.m.

The first battle of the American Revolutionary War took place on April 19, 1775



By GENEVA GRIFFITH

The Cameron Parish Library held its annual Open House Monday afternoon with Jerry Wise, co-publisher of the Cameron Pilot who spoke on the history of the newspaper.

Charlotte Trosclair, librarian introduced Mr. Wise, and listed the many events that are taking place at the library.

Jerry Wise and his wife Joy started the Cameron Pilot when they found that there was no paper in Cameron Parish, and put out their first issue on Friday, October 4, 1956.

Wise said the Pilot probably was the third newspaper in the parish. The first was also called the Cameron Pilot (unknown to the Wises when they started their paper), an old copy of the first paper was given to Wise by the Late Tom Steed. This paper was given to him by Will Frazee, a utility company executive from Indiana who said he was retracing the route of a hunting trip he had made to Cameron Parish in 1896. He had helped J. C. Stockton to set up a printing press here and print the first issue of the Cameron Pilot in

Carl Broussard, the present Cameron Clerk of Court, found in 1900, in an old file in his office. It is framed and can be seen in the foyer of his office. Members of the Cameron

Home Demonstration clubs furnished the refreshments served during the afternoon Open

## Food to be distributed

The Cameron Community Actio Agency will distribute commodities for the surrounding communities.

Cameron, Creole, and Grand Chenier areas, April 26, 8 - 12 noon and 1 - 4 p.m., Cameron Council of Aging Office. Grand Lake and Sweetlake

areas, April 25, 10 - 11 a.m., Grand Lake Fireman's Center. Hackberry area, April 25, 10 noon, Hackberry

Community Center. Johnson Bayou and Holly Beach areas, April 25, 10 - 11:30 a.m., Johnson Bayou Recreation

If you have any questions or want to apply for commodities, contact Darla at 775-5668 or Gail at 598-5158 to make an appointment.

## Cam. Elem. Pre-K testing is set for May

Cameron Elementary School testing for the 2002-2003 prekindergarten class will be May

Testing will be held at the school in the Pre-K classroom behind the auditorium. Children must be 4 years old by Sept. 30,

Parents should bring the child's birth certificate, social security card and health record

on the day of testing.

To schedule a testing date and time, please call Lane Thomas at 775-7697.



PICTURED AT the Cameron Parish Library's open house Monday were Jerry Wise, co-publisher of the Cameron Parish Pilot, who spoke on the history of the newspaper; and Geneva Griffith, left, and Wanita Harrison, center, long-time writers for the newspaper.



AWARDS PRESENTED at the St. Mary of the Lake Knights of Columbus Council's banquet on March 27 were to C. S. and Laudrey Darbonne, left, Family of the Year; Father John Poerio, right, Knight of the Year. Grand Knight Oland Saltzman made the presentations.



MICHAEL BOUDREAUX of South Cameron High School won Grand Champion A. O. B. Bull and Grand Champion La. Bred A. O. B. Bull with his animal at the 2002 La. State Livestock Show. Pictured above are Michael, Danny Boudreaux, and Katelyn, Kathryn, and Kristopher Reina.

## Cameron Outdoors

By LOSTON MCEVERS

The CAMERON PARISH PILOT

USPS 086980

Telephones: 786-8131 or 786-8004

Jerry and Joy Wise, Editors & Publishers; Jeffra Wise DeViney, Advertising Manager; Shirley Johnson

roduction Manager; Wendi Burnett, News and Classifieds; Bunnie Peloquin, Annette Brown, and Julie

The Cameron Parish Pilot, P.O. Drawer 1486, Cameron, La. 70631-8998. Published

POSTMASTER; Send address changes to: The Cameron Parish Pilot, P.O. Box 995

Subscription Rates: \$16.30 a year (tax included) in Cameron & Calcasieu Parishes

TERMITE SWARMING SEASON IS HERE!

We Will Gladly Inspect Your Home or Business

Give Us A Call

478-7826

"Stan — Your Bug Man"

Celebrating 50 Years of Service

Cameron

Sentricon\*

Customer Services

Complete the appropriate section(s) below and mail entire coupon to:

CAMERON PILOT, P.O. Box 995, DeQuincy, La. 70633-0995

Allow Two Weeks For Processing.

**Change of Address?** 

If You're Planning A Move, Please Attach Your Newspaper

Label Here, Then Print Your Name and Address In The Box

Easy Renewal

To Renew Your Current Subscription, Please Check The Appropriate

Box Below, Then Print Your Name and Address In The Box Below.

Cameron & Calcasieu Parish .....\$16.30

Elsewhere In Louisiana & Texas ......\$16.64

Want Advertising Info?

Yes. Please Send Me Advertising Rate Information.

Name and Address

Be Sure To Complete This Section In Addition To Any of The Sections

State

The Cameron Pilot Makes a Welcome Gift. And It's

So Easy To Give. Simply Fill Out The Recipient's

Name and Address Below, Then Print Your Name

☐ Cameron & Calcasieu Parish ..........\$16.30

☐ Elsewhere In Louisiana & Texas . . . . . . . \$16.64

☐ Elsewhere In The United States ......\$26.00

(For More Than One Gift, Please Attach A Separate Sheet.)

Don't Forget To Include Your Payment For Your Subscription.

and Address In The Box Above.

**Subscription Rates:** 

Start My Own Subscription.

Please Check The Box Below and Print Your Name and Address In

The Section Below.

You've Filled In Above

Name

Below. Send Early To Ensure Continuous Service.

ZIE PEST CONTROL, Inc.

Neekly. Entered as periodical mail at Cameron, Louisiana and Lake Charles, Louisian

Well, it seems spring has finally arrived, and anglers are taking to the waters for their favorite sports fish, either freshwater or saltwater. There are also lots of crabbers out, and crabs seem to be plentiful, especially on Rockefellow Refuge. Remember there's a limit.

We're also seeing many crawfish baits, as crawfish are also plentiful this year and the price

Turtles are out, laying eggs. I found my first turtle this past week and looking for number 2.

Japanese scientists analyzed the stomach and gut contents of 36 green sea turtles and found 25 had eaten garbage, most of it

Post Office, Periodical Postage paid.

316.64 elsewhere in La., \$26.00 elsewhere in USÁ.

DeQuincy, La. 70633

Keith Dubrock

President-Owner

plastics like polyethylene bags, styrofoam and rubber bands.

#### MERCURY IN MARINE FISH

Results were released in July of 2001, that found high Mercury levels in Cobia (Lyne), redfish and amberjack. hair samples taken from 18 people who eat lots of fish, eight had high levels of mercury. The Gulf Coast States including Louisiana are warned about mercury levels in fish and the safety of eating fish.

Levels of 0.984 ppm were found in King Mackeral, however 4.04 ppm were found in Louisiana largemouth bass. Japan has 10 times higher levels in their fish than here in

Senior

**Discount** 

Citizen

Stan McKenzie

**Entomologist** 

#### FISHING REPORT

of pounds per week.

fish with mercury. Species mak-

ing up about 80 percent of the

seafood market are not on the

consumption list, because these

species all contain less than 0.2

ppm of mercury, and few people

eat more than the suggested

weekly limit of 2.2 pounds. They

are canned tuna, shrimp, pol-

lack, salmon, cod, catfish, clams,

species of fish we fish and eat

here in Louisiana, including

shellfish like blue crabs, have

levels of mercury in them also in

oysters. We just need to limit our

intake on the seafood to a couple

Really all our most popular

flathead, crabs and scallops.

Louisiana.

Most fishing reports I've gotten this past week were good, however on the freshwater catches, bass was slow, while perch and bream were good as well as catfish. Crabbing has been real good, and saltwater fishing is great, sparing the winds.

Big Lake is producing large trout as reports of 9 and over 10 pounders caught. Commission Point toward the southern part of the lake has been good for speckle trout.

Both the Cameron and Grand Chenier Jetties are producing large bull red and big black drums.

Travis Broussard and myself made a couple of trips last week at the Grand Chenier jetties. One afternoon we caught one redfish weighing 18.6 pounds, but it got rough so we returned the next morning early to hit the outgoing tide and caught 7 bull reds measuring 28 to 38 inches long. We released 5 of these fish, but really enjoyed the fight. Travis also caught a black drum going about 30 pounds, which we released. Although we didn't catch any small red, we were happy with the two we kept. We caught those on a chartreuse mud minnow on a 1/2 ounce lead

Offshore anglers are ready for this coming weekend, red snapper season which opens at 12:01 a.m April 21 through October 31. Limits of 4 red snappers with a minimum length of

#### DAYTIME FEEDING

Fri., Apr. 19 - best, 5:15 a.m. & 5:45 p.m.; good, 11:30 a.m. Sat., Apr. 20 - best, 6:15 a.m.

6:45 p.m.. Good - 12:30 p.m. Sun., Apr. 21 - best, 7:15 a.m. & 7:45 p.m. Good - 1:15 p.m. Mon., Apr. 22 - best, 8 a.m. &

:30 p.m. Good - 2:15 p.m. Tues., Apr. 23 - best, 9 a.m. & 9:15 p.m. Good - 3 p.m. Wed., Apr. 24 - best, 9:45 a.m. Good

3:45 p.m. Thurs., Apr. 25 - 10:30 a.m. Good 4:45 p.m.



THE GAS MAINS COOKING \* WATER HEATING

REFRIGERATION FAST - CLEAN - ECONOMICAL FREEZERS AND AIR CONDITIONERS **BUTANE GAS RANGES** WATER HEATERS

GAS

1227 RYAN St. - LAKE CHARLES



JULIE TRAHAN, senior livestock member; Kimily Bourriage, elementary livestock member; and Shylyn Nunez, junior livestock member, were presented the Channing Conner Memorial Large Animal Livestock Awards at the 2002 Cameron Parish Livestock Show. The three students were presented with trophies in memory of Channing by his sister, Santana, far left.

Hackberry Sr. 4-H club Advisories by the FDA & La. Dept. of Health & Hospitals were issued for consumption levels of

> On March 22, 2002, the Hackberry Sr. 4-H club viewed a demonstration "Making an Ice Chest Boom Box," delivered by Micah Silver, as part of his electronic project.

Micah Silver reported that the had participated in the district 4-H Food Cookery Contest on March 20 in Lafayette and placed first with his low calorie beef dish.

Micah reported on the Cameron Parish Junior Leaders Club activities which were going to Abraham's Tent and doing kitchen duties and serving meals to the needy on April 2. In May the members plan to clean up the 4-H office yard and have their annual end of the year social afterwards.

Heather Vincent and Paige Sanders reported on the upcoming Cameron Parish 4-H Achievement Day activities which will be held on April 13 at Grand Lake High School. Heather Vincent wrote a club cheer for competition that day.

Marcus Bufford presented a project talk on computers.

Mr. Mike LaVergne, Cameron Parish 4-H agent, presented a flag etiquette demonstration to





🅶 PER SQUARE MANUFACTURED TO

ROLL UP & SLIDING DOOR SYSTEMS CUSTOM DESIGNED TRIM - ACCESSORIES STEEL PURLING - INSULATION

Goldin of Louisiana 1-800-777-6216



## South Cameron Elementary 4-H News

South Cameron Elementary 4-H meeting was held April 12.

Chenier.

Barrett Hebert, announced the coming activities including cleaning up the school yard and rose garden. Barrett Hebert and Garrett

Richard presented a demonstration on "How To Clean A Saddle." Mr. Reyes and Mr. Kershaw

from the South Cameron Ambulance service presented a special program.

New business announced

First Annual 4-H Awards Night at Cameron Elementary Gym, April 19; Cal-Cam Shooting sports Activity, Apr. 20, at 9 a.m. at the Lake Charles gun Club; State Cookery Contest, on Apr. 24; State Shooting Sports, Camp Grant Walker, Apr. 26-27; Junior Winners Trip in June. Anyone

placing first in Parish Contest will be eligible to go on the trip; Summer Horse Exhibitors need to turn in form attached to cover to the 4-H office by May 1; Anyone planning to show at the State Fair in Shreveport, applications are due to 4-H office by May 31.

Mr. Mike presented the president with the club of the month

The next meeting will be held on May 10.

Katelyn Reina Reporter

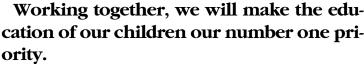
## Meeting set

The Cameron Parish Head Start Policy Council meeting will be held Friday, Apr. 25, at 9 a.m. at the Cameron Head Start Center. The meeting is open to the public.

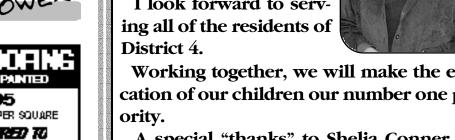
## Thank You,

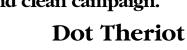
Thank you voters of District 4 for the confidence and trust you have placed in me.

I look forward to serv-District 4.



A special "thanks" to Shelia Conner for conducting a good and clean campaign.







# 2002 SIERRA QUAD CAB



Smart Buy, one final payment \$13,501.08

2002 YUKON

One final payment \$19,169.92, \$1000 down & TT&L

CREDIT PROBLEMS! Need a New Car or Truck?

<u>SEVERAL USED TO CHOOSE</u>

2002 Pontiac Grand Prix 19,000 miles, A/C, AM/FM CD, red fire in color, fully loaded .......... \$16,997

2002 Chevrolet Malibu \$ 14.997

2001 Pontiac Grand Am SE \$ 12,997

2002 Pontiac Grand Am SE

T-14102



One final payment \$7,451.85. \$500 down & TT&L



Call BobbieJo at Allstar Pontiac. Submit your credit application regardless of credit www.regardlessofcredit.com or call 527-6391

1997 GMC 3/4 Reg. Cab MORE USED TO CHOOSE

<del>§9.9</del>97

1997 GMC Ext. Cab 1998 GMC SLE Ext. Cab 2000 Chevrolet Tracker 1999 GMC Ext. Cab Auto, A/C, AM/FM cass., tilt, c windows, locks, loaded . . . . 2000 GMC Ext. Cab

2000 Dodge Quad Dually Diesel

\$5,997 199 GMC 3/4 Ext. Cab Excellent shape, fully loaded, must

ALL PRICES ARE PLUS TT&L

1994 Chevrolet 3/4 Ext. Cab

1992 Mazda B2600 Ext. Cab 4x4

1998 Pontiac Bonneville

1996 Mazda Protege

1999 Pontiac Grand Am

1997 Chevrolet Tahoe

1995 Nissan Pickup

**Butane Gas** 

FOR HOMES BEYOND

**APPLIANCE C**OMPANY

PHONE: 439-4051

## Baseball Roundup

Hackberry 20; Singer 2 -The Mustangs needed only  $4 \prod$  innings to dispense of the Hornets. Curtis Welch and Jeff Moore were on the mound for Hackberry. Top hitters were Welch, 1-3 with a homerun and 3 RBIs; Blake Murphy, 3-4 with a double and 3 RBIs; Jake Buford, 2-3 with a homerun and 3 RBIs; Brett Stansel, 1-3; Brian Brown, 2-4 with a solo homerun; Jody Savoie, 3-4 and 2 RBIs; Brennan Duhon, 2-2 and 2 RBIs; and Aaron Granger, 1-3. Hackberry improves to 9-2 overall and 3-0 in district.

Hackberry 19; Reeves 1 -Hackberry's Jake Buford went 4-4 with 7 RBIs to lead the Mustangs on offense and improve to 10-2 overall and 4-0 in district.

Curtis Welch had a pair of hits and 2 RBIs and Brett had the tying run thrown out at Stansel picked up a base hit and home to end the game. Ryan 3 RBIs. Lain Buford and Jake Poole and TC Tradewell shared Center had a base hit each and

Aaron Granger went 2 for 3. Brian Brown was 2-3 with a and Steven LaBove had a base homerun and 2 RBIs and Jeff hit. Grand Lake falls to 9-10 on Moore went 1-2 with a RBI. the year and 6-2 in district.

Brown and Moore shared the

mound for Hackberry.

Hackberry 16; Starks 3 The Hackberry Mustangs scored 12 runs in the first inning to cruise past the Panthers and claim  $_{
m the}$ District

Championship.
Brennan Duhon, Jody Savoie, and Jay Sanner pitched for the Mustangs. Blake Murphy went 3-3 with a homerun and 4 RBIs to lead Hackberry on offense. Jake Buford was 2-3 with a homer, double, and 3 RBIs.

Brett Stansel was 2-2 with a homerun and 4 RBIs and Wade LaBove had a double and 2 RBIs. Hackberry improves to 11-2 on the year and 5-1 in district.

Čenterville 7; Grand Lake **6** - The Hornets scored 5 runs in the bottom of the 7th inning and the mound for Grand Lake. Jay Bergeron had a pair of base hits

Garven was 2-4 with a run and

Lauren Courville also had a pair

of hits. Grand Lake will have a

bye in the first round of the play-

offs while Hamilton will play

## F. Bureau sets meeting

Dupre, and McKayla Fountain.

The Cameron Parish Farm Bureau will hold it's annual meeting on Sunday, May 5, at 4 p.m. at the Creole Knights of Columbus Hall. A meal will be served with a charge of \$3 for member and one guest. Deadline for registration is April 19.

The farm bureau queens contest will be held during the annual meeting. Any girl between the ages of 16 and 19, and whose parents are farm bureau members may enter.

Act of kindness told

Dear Editor: Small, untold kindnesses often go unrecognized; those lit-

tle gestures that make the world a better place. It's always so uplifting to witness such deeds. In the hustle and bustle of the

PICTURED ABOVE are the 2002-2003 South Cameron Elementary Jet Cheerleaders: (front row,

from left) Kathryn Reina, Laikin Canik, Haley McCall, Captain Kaley Boudoin, Melanie Hardy; (back row) Mascot Myli Hay, Bailey Richard, Devon Richard, Kassie Benton, Ali Conner, Sarah

The 2001 queen will receive a 500 college scholarship and trip to New Orleans June 27-30 to compete for the state title.

For more information contact the farm bureau office at 542-4807. Deadline for entries are

oil industry along the jetty road, a bird nests her eggs. A watchful eye sees that the nestlings have little chance of surviving in the bird's choice of residence, so the gentleman secures the nest. As this was right beside our office, he asks that I keep an eye on the situation and moves on.

to some folks, but it touched my heart. Thank you, Edward, for burger bun, catsup. your kindness to even our smallest of creatures.

Cameron, LA sliced bread.

## New novels at Cameron Library

New novels at the Cameron Parish Library are:

Unknown Destination, Maya Rasker; Three Weeks In Paris, Barbara Taylor Bradford; So Wild A Heart, Candace Camp; Cordina's Crown Jewel, Nora Roberts; Kate Caterina, William Riviere;

Miracle At St. Anna, James McBride; Claire Marvel, John Burnham Schwartz; Ordinary Life, Elizabeth Berg; Hell To Pay, George P. Pelecanos; Hunting Season, Nevada Barr.

#### School lunch menus told

Lunch menus for the week of April 19 through April 25 for all Cameron Parish School are as

Fri., Apr. 19 - Sloppy Joe, corn on cob, oven fries, oatmeal cookies, catsup, hamburger bun.

Mon., Apr. 22 - Chili Frito pie, fresh vegetable cup, hash brown patty, peach cobbler, cheese toast, catsup.

Tues., Apr. 23 - Chicken nuggets, baked potato, tossed salad, gingerbread, sliced bread.

Wed., Apr. 24 - Smoked This may not seem like much brisket sand., oven fries, corn on cob, strawberry Jello cake, ham-

> Thurs., Apr. 25 - Baked ham, lettuce cup, cheese potato casse-Pauline Willis role, yellow cake, cherry topping,

## Softball Roundup

Holden.

Hackberry 11; Singer 7 -LeeAnn Johnson struck out 9 batters as the Lady Mustangs clinched second place in district with the win over the Lady Hornets.

Top hitters were Brittney Landry, 3-4 with a double, triple, and 3 RBIs; and Tobie Devall, 1-3 with a double and 2 RBIs. Hackberry improves to 4-3 overall and 2-2 in district.

Grand Lake 2; Hamilton Christian 0 - It took Grand Lake 9 innings to win this first place tiebreaker played at Sulphur and claim the District 8B championship. Cheri Sammis pitched for the Lady Hornets.

Katy LaVergne hit a 2 run homer in the bottom of the ninth inning to end the game. Maggie

## South Cameron High News

The District Track Meet will be held in Basile on Friday, April

The Prom is Saturday, April 20th from 8:00-12:00. Pictures will be taken from 4:00-6:00.

Regional Tournament is Monday, April 22nd and Tuesday, April 23rd in

The Regional Track Meet will be held in New Iberia on Tuesday, April 23rd.

## Tarpons in Newell Relays

The South Cameron Tarpon track teams participated in the Ralph Newell Relays held in

DeQuincy last Friday.
Finishing in the top three in their events were: Oliver Primeaux, 2nd discus; Robbie Montie, 2nd javelin; Beau Duhon, 3rd javelin;

Jonathan Rutherford, 2nd high jump; Chase Horn, 2nd pole vault; Joe Treme, 3rd pole vault; Keisha January, 1st shot put; Dawn Menard, 2nd discus; Nicole

Higgins, 3rd javelin; Christine McCall, 2nd long jump; Kayla Rutherford, 1st high jump; Sabrina Conner, 2nd high

jump and 1st in 800; Rica Canik, 1st pole vault; Erin Dinger, 1st 400; Tara LeBlanc, 2nd 400; Chelsi Styron, 3rd in 800, 2nd in 1600, and 1st in 3200;

Kelli Styron, 3rd in 3200; Courtney Conner, 1st in 100 low hurdles and Mika Benoit, 3rd in 100 low hurdles.


The Lady Tarpons 400m relay team finished 3rd, while the 800m relay team was in second and the 1600 relay team finished in first place.

## Free eye screening

The Cameron Lions Club will host a sight screening program for children ages 0-3 years old free of charge at the Cameron Council on Aging Senior Center, 723 Marshall street in Cameron on April 22. The event will be

held at 9:30 a.m. to 12 noon.
Please call the COA at 775-5668 to add your child's name to the list. This screening allows doctors the opportunity to detect eye problems early in a child's life. The screening only takes a few minutes. It is a simple photograph that is taken and submitted to an optometrist.

For more information call Dinah Landry at 775-5655 or Tina Wolfe at 775-5145.



Voted Best Bank in SWLA by readers of The Times 1998,1999, 2000, 2001

*EAGLE AWARD* an award given by the Police

Jury to businesses that excel in their field and demonstrate a commitment to the

community.

Branches



5-Stars from Bauer Financial Reports



**VERIBANC Rating Service** 

Strength & Community Service

**for Personal** 

The math is easy...

ATM's

Cameron State Bank.

When you add it all up, the simple

solution to all your banking needs is

If you are unhappy with your current bank, we invite you to give us a try Why not bank with the best, CSB, personal banking at its best

CAMERON STATE BANK


\*No fine print, no gimmicks or come-on's and no unfounded assumptions!

Remember its your money... and accurate, convenient, personal service is priceless.

22 locations and over 50 ATM's to serve you throughout SWLA.



PICTURED AT the Cameron Parish Library's open house Monday were the library staff, from left: JoDee Roberts, Gloria Kelley, DeDe Nunez, Rose Marie Racca, Tina Boudreaux, Rhonda Duhon, Becky Primeaux, Emma January, and Charlotte Trosclair, library director.



PICTURED ABOVE are the South Cameron High School FBLA club officers, from left: Brandi Doucet, reporter; Amanda Boudoin, secretary; Erica Baccigalopi, parliamentarian; Lynn Nguyen, president; Scott Myers, vice president; Gregoire Theriot, historian; and Parry D. LaLande, treasurer. On Friday the club members furnished the faculty with refreshments. On Advisor's Day the officers presented the advisors, Mrs. Hession and Mrs. Janna Kay, with gifts.

## HACKBERRY NEWS

By GRACE WELCH

#### **CHURCH NEWS**

First Communion will be Saturday, Apr. 20 at 4 p.m. mass at St. Peter's Catholic Church. Have candidates at Rectory by 3:30 p.m. A reception will follow at Hackberry Community

#### Center. STATE TOURNAMENT

The Lil Dribblers State Tournament was held at Lacassine. Hackberry teams won as follows:

Girls State Runner-up, 11-12 yr. old majors were Lauren Broussard; Natasha Ducote; Kelsey Helmer; Kaithyn Hicks; Kylie Lenards; Desira LaBove; Lauren Johnson; Allyson Sanner; Kayla Sanner; Lori Beth Shove; Natalie Spicer; Megan Swire; Chandele Toups.

Girls State Runner-up 13-14 yr. old seniors:

## Geneva Griffith honored as "Home Town Patriot"

Geneva Griffith, long time Cameron Parish newswoman, was recently featured by John Bridges on his KPLC television show: "Home Town Patriots."

Bridges told about her nearly 45 years of news reporting for the Cameron Parish Pilot and American Press and for her various civic contributions over the years.

She was recognized for her 5part series on Hurricane Audrey in the American Press and winning a national Press Women's award that year.

Mrs. Griffith also displayed her duck decoy collection for the

Kayla Backlund; Samantha Backlund; Alana Ducote; Darra East; Carly Fountain; Kristin Gallegos; Morgan Hicks; Amber Kelly; Leah LaFleur; Monica Landry; Mandy Michalko; Amanda Miller; Jena Sanner; Sara White; Brooke Wing.

#### STATE TOURNAMENT

Hackberry Lil Dribblers State Tournament at Midland. Boys State Champions 11-13 yr. old majors:

Judd Addison; Drew East; Justin East; Mason Hicks; Aaron LaBove; Ian Blue; Steven Miller; Jacob LeJune; Keithen Nunez; Whitney Reed; Hunter Stansel; Dillion Thibodeaux.

Boys runner-up 13-14 yr. old seniors:

Billedeaux; Dillon Clay Benoit; Jarin Brown; Kip Buford; Chip Burrow; Justin Haynes; Ry McChesney; Nick Moore; Kelvin Orgeron; Dustin Strauss; Jay Sanner; Travis Spicer; J. D. Spevey; Steven

Boys third place 9-10 yr. old juniors:

Joseph Abshire; Jayde Berwick; Trace Buford; Zachary Esthay; Garrett Guidry; Logan LaBauve; Devin Labove; Blaise Lenards; Derech Pearson; Colin Reed; John Eric White.

Нарру 3rd **Birthday NIKLAS** 

Love,



THE FOURTH REUNION of the descendants of Pierre Lozin Boudoin, Irma Primeaux, and Cleonise Conner will be held Sunday, April 28, at the Creole Fire Station from 10:30 a.m. until 4 p.m. Bring a covered dish, drinks, lawn chairs, and old pictures. Live music, games and door prizes will begin at 1 p.m. For more information call 542-4197.

## **CAMERON** LIBRARY **NEWS**

**ELECTRICAL CLASS IN** CAMERON

Sowela Technical School of Lake Charles is offering an Electrician's Course at the Cameron Parish Library. This is an eight-week course on Tuesday nights starting May 14th that will cost \$100.00. The course will be taught at the library where you can also register for the class. To register for the course call the library at

COMPUTER CLASSES

 $\begin{array}{c} \textbf{Excel I computer classes will} \\ \textbf{be offered at the library May 7th} \end{array}$ and 9th at the Cameron Parish Library. The class will be offered by Sowela Technical School at the library and will cost \$35. The class is limited to ten participants so call the library today to register at 775-


#### PRIMETIME IS BACK

Who could say no to a relaxing evening with your children as they are being read to, along with some interesting discussion and a free meal to top it all

Tuesday nights are busy at the Cameron Parish Library. The Louisiana Arts and Humanities program 'PRIME-TIME II' is taking place at the library at five o'clock until May 7th. PrimeTime II features the moral issues of today's times in the form of children's stories read to families by a storyteller with humanities issues discussed by a scholar.

The program was a great success when it was offered last year. Many of the participants are returning from last years program. PrimeTime is a free program for children and their parents that offer free transportation along with a free light meal. The hour and a half long program has proven to be a benefit to both the children and the

parents. So call the Cameron Parish Library and register today before you miss out on the animal adventures of PRIMETIME II. So sit back and relax with the participants at the library and see what your child has to say about humanities issues that you thought your child knew nothing about.



PRESENTED WITH the Catholic Youth Leadership Awards at the recent Pavell K. C. Council annual banquet were Misty Badon, daughter of Raymond and Sheryl Badon, and Jeremy Trahan, son of Anne Trahan and the late Donnell Trahan. They are pictured above with the Rev. Roland Vaughn.

## Boudoin Knights present their annual awards

The J. P. Boudoin Sr. Knights of Columbus Council 3014 of Creole held their 43rd Annual Knights of the Year Awards Banquet last Saturday at the Creole K of C Hall.

Invocation was given by Loston McEvers and the pledge to the flag was led by Catholic Youths, Gregorie Theriot and Erica Baccigalopi. Grand Knight Charles Theriot presented each youth with a plaque and a \$100

Special guests were Erica Baccigalopi's parents Nick and Carol Baccigalopi, sister Theresa and brother Tony, also Gregorie Theriot's parents Roger and Karen Theriot, sister

## Bird Day Celebration set

The International Migratory Bird Day Celebration sponsored by the Sabine National Wildlife Refuge will be held Sun., Apr. 21 from 8:30 am to 2:30 pm at the Wetland Walkway.

Kaitlin and brother Tyler. both attend South Cameron High school and are members of Sacred Heart Catholic Church in Creole. Curtis Richard, brother Knight from the Grand Chenier K of C Council also attended.

Grand Knight Theriot and F. S. Kenneth Montie presented special awards, and also thanked Mayola Wicke for the many years of taking pictures and donating them to the Council.

The Family of the Year Award was presented by Burl and Donna LaBove to the Jerome and Myra Rutherford Family.

The Knight of the Year Award was presented by Loston McEvers to Clifford Conner.

Cliff a member since 1955 has been Grand Knight of the Council, served as District Deputy and is also a Fourth Degree member. Cliff has been a carpenter in the area for many years, served in the U.S. Army and is owner of Savoie Lumber Co. of Creole.

3201 HWY.

Sales & Service - New & Used

W e Service All Makes & Models

In Lake Charles

Shetler Lincoln - Mercury

478-1720 Or 1-800-460-5461

## THANK YOU...

This is a thank you to all my loyal friends and customers. I would like to state that I am **NOT RETIRING.** 

I will be continuing sales and service to meet the air conditioning needs of Cameron Parish for many years to come.

Duhon Regrigeration Paul Duhon, Sole Owner

337-775-5385

**District Attorney** 

# **CAMERON RIDERS CLUB...**

...Would like to thank all who purchased Plate Lunches, Auction Items and Raffle Tickets for the April 14 Fundraiser. Without your generosity and support, our great success would not have been possible.

Special thanks go out to: The Creole KC's for the use of the hall, Mr. Barry Richard, The Bar-B-Que Crew, Parents, **Grandparents and Friends who donat**ed auction items, served and prepared food, and helped to make this event

THANK YOU!! **CAMERON RIDERS CLUB** 





LongAgribusiness

**Creating New Solutions** 

## LongTrac 2360

**35 PTO** Horsepower · 3 Cylinder

Diesel **Power Steering** 

**Growing Together --**Celebrating 34 Years!!!

We're geared up for spring with a huge inventory of

- **Tractors, Implements & Hay Equipment** · We work on all makes of tractors
- In -house Financing and Special Delivery on Tractors &
- Trade-ins Welcome!!!

# **Foster Tractor Sales**

1024 S. Grand Ave., Hwy 27 South, DeQuincy, LA

(337) 786-2446



Mom & Dad

from and for Cameron Parish

## CLASSIFIEDS

CLASSIFIEDS WORK! Join the hundreds of advertisers who sell unneeded merchandise through the classifieds. only \$4 for 25 words or less, each additional word 10 cents. Pre-paid please! Check or money order. Deadline each Wednesday, 10 a.m. You can count on classifieds! Cameron Parish Pilot, P. O. Box 995, DeQuincy, LA 70633. You may also try the convenience of paying for your ad at Clipper Office Supply located at 128 School Street in Cameron.

#### REAL ESTATE

HOUSE FOR Sale or Rent: 3 Bedroom, 2 bath on piers at 114 Mudd Rd. For details call Russell Corley at 214-354-0786 or 337-775-5260. 4/11-5/2p.

HOUSE FOR Sale: 3 Bedroom, 1 bath, utility with washer/dryer, central air/heat. Appraised at \$65,000. Will sell in low \$50's. Better price if moved. Home located at 195 Boudreaux Lane in East Creole. Call Kim Bourriaque at 542-4264 after 5 p.m. 3/28-4/18p.

#### REAL ESTATE

HOUSE FOR Sale: 129 Bonsall St. 2508 sq. ft. of living, 3 bedroom, 3 bath, 2 kitchens, 2 living rooms. 775-5971. 4/11-5/2p.

TWO ADJOINING 2.75 acre tracts off Cameron Parish line. Dirt work and culvert complete. \$47,000.

PERFECT STARTER Home in Creole. Two bedroom, one bath. \$43,000. Call for details.

Call ERA Moffett Realty, Inc. 436-6639 ext. 261 and ask for Grace - 598-2573 home or 490-5140 pager. 2/14tfc

#### FOR SALE

FOR SALE: 1983 12 X 60 Magnolia Mobile Home. Good condition. New vinyl siding and new metal roof. 337-775-5001 or 337-775-5729. 4/11tfc.

FOR SALE: Hospital Bed, Electric, adjustable, \$900. Call Kim Bourriaque at 542-4264 after 5 p.m. 3/28-4/18p.

#### NOTICE

The Cameron Parish Waterworks District #11 are at this time taking applications for the following position: Maintenance Person & Relief Secretary with computer knowledge.

Applications can be obtained from the Waterworks Office at 111 Dennis Lane. All applications will have to be turned in by 5 p.m. on April 30, 2002

RUN: Apr. 4, 11, 18, 25 (A-19)

Harold Savoie, Chairman

#### ABSENTEE VOTING

Absentee voting for the May 4, 2002 election in Cameron Parish will be April 22-27 from 8:30 to 4:30 p.m. Monday thru Friday and on Saturday from 8 a.m. to 12 p.m. Voting will be done in the Cameron Registrar of Voters Office in the basement of the Cameron courthouse.

RUN: April 11 & 18 (A-31)

#### JOB APPLICATION •

The Grand Chenier Recreation District No. 9 is accepting job applications for lifeguards for this summer. If you are interested, please contact Darrell Williams at 775-5718 (Ext. 106) or Phyllis Swire at 538-2595 for more information. The Grand Chenier Recreation District is an equal opportunity employer.

RUN: Apr. 4, 11, 18, 25 (A-16)

### — NOTICE —

#### **ATTN: CREOLE WATER SYSTEM CUSTOMERS**

After construction is completed and weather permitting, the construction company doing the Creole Water System Project will be returning everyone's property to its original condition.

RUN: April 18 & 25 (A-54)

## — JOB AD —

The Cameron Parish School Board is accepting applications for a food service technician (6 hrs. per day) for Johnson Bayou High School. High school diploma or GED preferred.

Contact Doug Welch, Principal, Johnson Bayou High School. Phone: 337-569-2138.

The deadline for submitting applications is Wednesday,

May 9, 2002 at 2:00 p.m.

RUN: Apr. 18, 25 & May 2 (A-53)

# CAMERON PARISH WATER AND SEWER DISTRICT NO. 1

Applications are being taken for summer employment:

#### QUALIFICATIONS:

- 1. Must be 18 Years old.
- 2. Have Own Transportation.
- 3. Must live in Water and Sewer District.
- 4. Must have a Valid Drivers License.

#### JOB SPECIFICS:

- 1. Job begins June 1st and ends August 16th.
- 2. Seasonal Employment.
- 3. Rate of Pay \$6.00 Per Hour.
- 4. No Comp-time or Over Time.
- 5. Trial Basis for 2 Weeks.
- 6. 40 Hour Work Week.
- 7. Job lasts approximately 12 Weeks.

APPLICATION DUE PRIOR TO 4:00 P.M. ON APRIL 25, 2002

RUN: April 4, 11 & 18 A-15)

#### FOR SALE

METAL OUTLET Metal Roofing ~ Carports ~ Metal Buildings ~ Patio Cover Kits ~ C's & Z's ~ Custom Trim ~ RV & Equipment Covers ~ Metal Doors ~ Windows. 337-625-2778. 2241 E. Napoleon, Sulphur. Open Mon.-Fri. 7 am-5 pm, Sat. 7 am-12 noon. tfc.

#### HELP WANTED

HELP WANTED: CDL driver needed, must have clean driving record, apply in person at Coastal Steel Service, 1545 Marshall Street, Cameron, La. 4/11-18p.

HELP WANTED: I am looking for someone to do ironing. If interested call 775-5493 or 542-4132. 4/11-18p.

#### GARAGE SALES

T-GAIL'S Thrift Shop bag sale from April 15 - April 27. 30% Entire stock, \$5 bag sale. 542-4824. 4/11-18p.

HAVE OLD or unusual items that are still in good condition and you would hate to throw them away. Have a Garage Sale! Put a classified ad in our paper to announce your Garage Sale! Cost: \$4 for 25 words or less and just 10¢ a word after that. Prepaid please! Remember to put the location, date, times, address, and any unique item in your ad. Due by 10 a.m. Tuesday. Mail to: Ad and payment to P. O. Box 995, DeQuincy, La 70633 or stop by Clipper Office Supply, 128 School St. in Cameron. (337)786-8004.

#### **RV SALES**

RV BLOWOUT Sale Celebrating 40 years. Monaco Motor Homes have arrived. Kite Bros RV Hwy 171 N DeRidder. Mon-Sat 8-5, 1-800-456-2724. www.kitebros.com 4/4tfc.

#### NOTICES

ISAIAH 41 Vs. 10: Fear not; for I am with thee: for I am thy God: I will strengthen thee; yea, I will help thee; yea, I will uphold thee with the right hand of my righteousness. Read II Thessalonians Ch. 1. 4/18p.

I WILL not be responsible for any debts other than my own. /s/ Carl E. Trahan 134 Uria Lane Cameron, LA 70631

RUN: Mar. 28 - Apr. 18

HAPPY ADS are here again!!! Place a happy ad for as little as \$20.50. Price includes photo and art work. Bring your request along with photo and payment to Clipper Office Supply by 4 p.m. Monday or mail to P. O. Box 995, DeQuincy, LA 70633. Ads must be signed.

#### DIRT & GRAVEL

DIXIE DIRT and Sand serving Cameron Parish with top soil, sand, clay, building house pads, driveways clearing land, delivery of limestone, road base, bottom ash rock. Local owners are Butch and Jackie Bertrand, 24 hour answering service 598-2485, Office 542-4693. 2/21-5/9p.

#### WORK WANTED

ROOFING, VINYL Siding and carpentry. Call 542-4021. 3/28-4/25p.

#### PUBLIC NOTICE

NOTICE IS GIVEN pursuant to Section 21(D) of Article IV of the Louisiana Constitution for 1974 that BellSouth Telecommunications, Inc. has filed tariffs with the Louisiana Public Service Commission on April 1, 2002. This filing increases the month-to-month rates for certain rate elements associated with ESSX® service, Digital ESSX® service and ESSX® ISDN service. If you wish additional information regarding this tariff filing, you may contact your BellSouth Representative.

**BELLSOUTH**°

THE LIL CHENIER Playboyz will play at a benefit for the Children's Miracle Network at the WalMart Super Center on Hwy. 14 in Lake Charles from 11 a.m. to 2 p.m., Saturday, April 20. Members of the band are Wes Haynie, Jason Trahan, Kaleb Trahan, Brett Baccigalopi, and Travis Furs.

# Parish settled 150 years ago

By BERNICE STEWART

(Cameron Pilot, April 17, 1969) PARISH SETTLED NEARLY 150 YEARS AGO By BERNICE STEWART

The potpourri of facts about Cameron Parish that follow are intended to remind as well as to inform, for many of you have heard about or actually lived through some of the events that are stated below.

The first permanent settlers in what is now Cameron Parish are believed to have been a family named Phillips, who built a home at the western end of Grand Chenier near the place where a ferry was later put into operation. It appears that the family was drowned in a hurricane that blew in about 1824. An Indian who lived with them saved himself by taking refuge in a large live oak. The story goes that the Phillips family sought to escape in their small

Lower Cameron was settled before the northern section because of the great groves of trees on the cheniers and because wood was the principal fuel used in those days.

However, oak trees are not adaptable to building cabins by hand because the wood is too hard. Early homes were built of poles plastered with a mixture pf mud and Spanish moss, and roofed with a thatch of palmettos

Later houses were constructed of lumber sawed and prepared inland and then carried on rafts or schooners down the Calcasieu and Mermentau Rivers to the coast.

It has been substantiated that schools were in existence by 1838. One of the most competent and scholarly of early teachers was "Grandpa" Wetherill, a Philadelphian who had migrated to Indiana and later to the Chenier. Prominent families in the present Calcasieu and Andrus Cove areas boarded their children in Chenier homes so that they might be taught by the brilliant man.

PARISH HISTORY

It is interesting to note that the present Cameron Parish has been a part of many other parishes down through the years.

Let us consider the area that lies between the Sabine and the Mermentau Rivers. It was first a part of the Opelousas District, which later became St. Landry.

On March 24, 1840, the southwestern section of St.

## • NOTICE •

The Johnson Bayou Recreation Center will be hiring lifeguards. Anyone interested needs to contact the recreation center at 569-2288. Deadline is April 30, 2002.

RUN: Apr. 11, 18, 25 (A-39)

## — PUBLIC NOTICE —

The Cameron Parish Special Education Office will conduct one public hearing for the purpose of review of the proposed content of the Cameron Parish IDEA FY2003 Application. The purpose of this hearing is to take oral and written comments from parents of students with disabilities or other exceptional students, individuals with disabilities, representatives of education and human service agencies, parental organizations and all others interested in the education of exceptional children. The hearing will be conducted at the Cameron Parish School Board, 246 Dewey Street, Cameron, LA on April 24, 2002, at 9:00 a.m.

Landry was organized as Imperial Calcasieu Parish, with Governor A. B. Roman signing the legislative act. At the time, New Orleans was the state capital.

The district seat of the Mermentau was at first known as the parish of Attakapas. Soon it became St. Martin Parish. In 1828 the southern portion of St. Martin became Lafayette Parish. In 1844, during the governorship of Alexander Mouton, Vermilion Parish was created from the southern part of Lafayette Parish.

On March 16, 1870, the

#### Miller Livestock Markets Inc. DeQuincy, LA Sat. April 13, 2002

Livestock receipts cattle 923, horses 3, hogs 17, sheep 46, and goats 50. BABY CALVES: Dairy 30° 60° per HD, beef 95° 150° per HD, Roping Calves 1.50-2.00 per lb. STEER 8 HEIFER CALVES: 200-300 lb. Steers 1.10-1.90 per lbs, Heifers 1.00-1.85 per lb, 300-400 lbs. Steers 1.05-1.25 per lb, Heifers 95-1.15 per lb, 400-500 lbs. Steers: 95-1.15 per lb, Heifers 85-1.10 per lb, 500-600 lbs steers: 75-85, Heifers: 72-84 per lb, 600-700 lbs steers: 72-76 per lb, Heifers: 65-75 per lb. COWS: Cutter 8 Utility: 42-46 per lb. Canners: 37-42 per lb. Fat Cows: 38-41 per lb. Thin Cows: 29-35 per lb. Slaughter Bulls: 54-60 per lb. Feeder Bulls: 60-68 per lb. COW/CALF PAIRS: 750° 1150° per pair. PREGNANCY TEST-ED COWS: 500° 825° per head. HOGS: Choice barrow and gilts 45-50, medium b

MILLER LIVESTOCK MARKETS, INC.
SAT SALE: DEQUINCY
HOGS, SHEEP, & GOATS - 10:00

HORSES & CATTLE - 12:00
HORSE SALES: 1ST MONDAY &
SRD MONDAY DEQUINCY
TACK: 6:00 PM HORSES: 7:30 PM
WE WELCOME YOU TO COME SEE
OUR UNIQUE FACILITY
"WE CARE FOR YOUR LIVESTOCK"
THE ONLY MARKETS IN LOUISIANA THAT ALL
CAPTLE ARE SED ONAL TRY HAY & WATTER

CATTLE ARE FED QUALITY HAY & WATER
UNTIL THEY ARE SOLD.
TO HELP PEN, WORK, & HAUL YOUR CATTLE CALL:
JIM MILLER: (337) 786-2995
NEXT HORSE SALE: MONDAY, MAY 6TH IN DEQUINCY
SEE YA'LL THERE!!!

Legislative Act 102 created the new parish of Cameron. It was carved from the extreme southern part of Calcasieu and the southwestern corner Vermilion. Henry Warmoth, carpet-bag governor of the state, created Cameron Parish as a favor to a political friend, Colonel Carter. The aim of the latter was to get elected to the House of Representatives. He succeeded, although he never actually spent more than sixty days in Cameron Parish. His election was due to the fact that Governor Warmoth had given him carte blanche to appoint the parish officers: sheriff, police jurors, constables, justices of the peace, and registrars

In 1865, the capital was again located in New Orleans, having shifted to Baton Rouge in 1850, Opelousas in 1852, and Shreveport in 1863.

Cameron Parish, especially the southern part, has changed in the past quarter of a century from predominately agricultural pursuits to those of industry and cattle-raising. The northern part has intensified its rice production. Gone are the days of the syrup mills, the orange groves, the cotton fields. Gone, also, is the era of isolation.

The energetic, capable Cameron Parish citizenry of today has every right to expect and to demand, if necessary, equal opportunities and an equal share in state benefits. They will get them, too, for the necessities and disciplines of their lives have become their own inner imperatives.

## GOD BLESS THE U.S. A.

#### 

Sparkle Paper Towels....

Ice Cream..

Bordens 1/2 Gallon Round

Reg. Lean Ground Meat ..

..Lg. Roll 89¢

.Lb. \$1.29

Boston Butt Pork Roast........b.
Small Bone Spare Ribs......b. \$1
Boneless Stew Meat.....b. \$2
HEADQUARTERS FOR ALL YOUR
SALTWATER FISHING SUPPLIES
HUNTING AND FISHING
LICENSES NOW AVAILABLE HERE!

SHAKES, PO-BOYS, HOT DOGS, ETC.

Specials Good Apr. 18 - Apr. 24, 2002

Open: Mon. - Sat. -- 7 a.m. - 7 p.m.

We Accept Food Stamps & WIC

476 Marshall St., Cameron

NOW ACCEPTING MAJOR CREDIT CARDS

775-5217

VISIT OUR DELI FOR



Congratulations! You've found a terrific way to send your best wishes to someone special for any occasion

## **The Cameron Pilot**

Call or come by now and make someone's day! 786-8004 or Toll Free: 1-800-256-7323

## **LEGAL NOTICES**

LEGAL NOTICE This is to advise that the Cameron Parish Water and Sewer District No. 1 meeting in regular session convened on the  $27^{\text{th}}$  day of February 2002 accepted as compete and satisfactory the work performed under Project Number 2001-15: Sewer Line Replacement Adjacent to Parish Road 3107 pursuant to the certain contract between KCS Construction, Inc. and said Cameron Parish Water and Sewer District No. 1 under File No. 273637, in the Book of Mortgages, Cameron

NOTICE IS HEREBY GIVEN that any person or persons having claims arising out of the furnishing of labor, supplies, material, etc., in the construction of the said work should file said claim with the Clerk of Court of Cameron Parish, Louisiana on or before forty-five (45) days after the first publication hereof, all in the manner and form as prescribed by law. After the elapse of said time, the Cameron Parish Water and Sewer District No. 1 will pay all sums due in the absence of any such claims or liens. /s/By: J. C. Murphy, President

RUN: Mar. 7 thru Apr. 18 (M-9) "EXHIBIT A" NOTICE OF SPECIAL ELECTION

Pursuant to the provisions of a resolution adopted by the Cameron Parish NOTICE OF PUBLICATION

Fire Protection District No. Nine, Cameron Parish, Louisiana, on February 4, 2002. NOTICE IS HERE-BY GIVEN that a special election will be held in Fire Protection District No. Nine, Cameron Parish, Louisiana, on Saturday, May 4, 2002, and that at said election there will be submitted to all registered voters of said Parish qualified and entitled to vote at the said election under the Constitution and laws of the State of Louisiana and the Constitution and laws of the United States, the following Proposition, to-PROPOSITION

Police Jury, the governing authority of

SUMMARY: AUTHORITY FOR FIRE PROTECTION DISTRICT NO. NINE TO COLLECT, FOR 10 YEARS. A TAX OF TWO AND FIFTY-FOUR HUNDREDTHS MILLS PER ANNUM FOR THE PURPOSE OF OPERATING AND MAINTAINING THE DIS-TRICT'S FIRE PROTECTION FACILI-TIES AND PAYING THE COST OF OBTAINING WATER FOR FIRE PRO-TECTION PURPOSES, INCLUDING CHARGES FOR FIRE HYDRANT RENTALS AND SERVICE IN SAID

Shall Fire Protection District No. Nine of the Parish of Cameron, be authorized to levy a tax of two and fifty-four hundredths (2.54) mills on the dollar of assessed valuation on all

property subject to taxation in said District, for a period of ten (10) years, commencing with the year 2003, for the purpose of operating and maintaining the District's fire protection facilities and paying the cost of obtaining water for fire protection purposes, including charges for fire hydrant rentals and service in said District?

NOTICE IS HEREBY FURTHER GIVEN that said special election will be held at the polling places set forth below, all situated within Fire Protection District No. Nine, Cameron Parish, Louisiana, which polls will open at six o'clock (6:00) a.m. and close at eight o'clock (8:00) p.m., in compliance with the provisions of Section 541 of Title 18 of the Louisiana Revised Statutes of 1950, as

amended (R.S. 18:541): ELECTION DISTRICT PRECINCT 1, GRAND CHENIER FIRE STATION, ALL, GRAND CHE-NIER, LOUISIANA DISTRICT

ELECTION PRECINCT 2, AMERICAN LEGION HALL, ALL, GRAND CHENIER,

ELECTION DISTRICT PRECINCT 3, MURIA FIRE STATION PORTION. EAST CREOLE, LOUISIANA ELECTION DISTRICT

PRECINCT 1, CREOLE MULTIPUR-POSE BLDG., PORTION, CREOLE, LOUISIANA NOTICE IS HEREBY FURTHER

GIVEN that the said special election will be held in accordance with the provisions of the Louisiana Election Code (Title 18 of the Louisiana Revised Statutes), including Chapter 6-A thereof, and other constitutional and statutory authority supplemental thereto. Such officers appointed to hold the said election, and such substitutes therefor as are selected and designated in compliance with law, will make due returns thereof to the Clerk of Court of Cameron Parish and to the Cameron Parish Police Jury, the governing authority of said District.

NOTICE IS HEREBY FURTHER GIVEN that the commissioners-incharge duly certified by the Clerk of Court of Cameron Parish and selected by the Parish Board of Election Supervisors as provided for in R.S. 18:433, as amended, are hereby designated as the commissioners-in-charge to serve at the polling places designated in the election herein called. The commissioners of election and alternate commissioners of election shall be appointed by the Cameron Parish Clerk of Court, in accordance with R.S. 18:1286, as amended. In the event the election herein called held at the same time as the election of public officials the commissioners and alternate commissioners shall be those commissioners and alternate commissioners selected for the election of public officials, in accordance with R.S.18:1286, as

NOTICE IS HEREBY FURTHER GIVEN that the Police Jury, the governing authority of Fire Protection District No. Nine, will meet at its regular meeting place, the Cameron Parish Police Jury Annex Building, Cameron, Louisiana, on Monday, the 3rd day of June, 2002, at 5:00 PM, and will then and there, in open and public session, proceed to examine and canvass the returns as certified by the Clerk of Court of Cameron Parish, Louisiana, and declare the result of the said special election.

All registered voters of Fire Protection District No. Nine, Cameron Parish, Louisiana are entitled to vote at said special election and voting machines will be used in the conduct of the election.

THUS DONE AND SIGNED on this, the 4th day of February, 2002. APPROVED:

CHARLES PRECHT, III, PRESIDENT CAMERON PARISH POLICE JURY

BONNIE W. CONNER, SECRETARY RUN: Mar. 14, 21, 28, Apr. 4, 11, 18, 25, May 2 (M-19)

"EXHIBIT A"

NOTICE OF SPECIAL ELECTION Pursuant to the provisions of a resolution adopted by the Cameron Parish Police Jury, the governing authority of Fire Protection District No. Fifteen, Parish, Louisiana, on Cameron February 4, 2002. NOTICE IS HERE-BY GIVEN that a special election will be held in Fire Protection District No. Fifteen, Cameron Parish, Louisiana, on Saturday, May 4, 2002, and that at said election there will be submitted to all registered voters of said Parish qualified and entitled to vote at the said election under the Constitution and laws of the State of Louisiana and the Constitution and laws of the United States, the following Proposition, to-

PROPOSITION SUMMARY: AUTHORITY FOR FIRE PROTECTION DISTRICT NO. FIFTEEN TO COLLECT, FOR 10 YEARS, A TAX OF EIGHT MILLS PER ANNUM FOR OPERATING AND MAINTAINING SAID DISTRICT'S FIRE PROTECTION FACILITIES AND ACQUIRING FIRE PROTEC-TION EQUIPMENT WITHIN SAID DISTRICŤ.

Shall Fire Protection District No. Fifteen of the Parish of Cameron, be authorized to levy a tax of eight (8.00) mills on the dollar of assessed valuation on all property subject to taxation in said District, for a period of ten (10) years, commencing with the year 2002, for the purpose of operating and maintaining said District's fire protection facilities and acquiring fire protection equipment within and for said District?

NOTICE IS HEREBY FURTHER GIVEN that said special election will be held at the polling places set forth below, all situated within Fire Protection District No. Fifteen, Cameron Parish, Louisiana, which polls will open at six o'clock (6:00) a.m. and close at eight o'clock (8:00) p.m., in compliance with the provisions of Section 541 of Title 18 of the Louisiana

cont. on pg. 7

OFFICE OF MINERAL RESOURCES ON BEHALF OF THE STATE MINERAL BOARD FOR THE STATE OF LOUISIANA **BATON ROUGE, LOUISIANA** 70821

By virtue of and in conformity with the provisions of Sub-part A of Chapter 2, Title 30 of the Louisiana Revised Statutes of 1950, as amended, and other applicable laws, sealed bids will be received in the Office of Mineral Resources, LaSalle Office Building, Baton Rouge, Louisiana (P. O. Box 2827, Baton Rouge, LA 70821) **on or** before 12:00 noon on Tuesday, June 11, 2002 for a lease to explore, drill for and produce oil, gas and any other liquid or gaseous minerals in solution and produced with oil or gas on the following described tracts (Tract Nos. 34453 through 34534 inclusive) to be opened publicly Wednesday, June 12, 2002 in the LaSalle Office Building, 617 N. 3rd Street, Capitol Complex, Baton

Rouge, Louisiana.
All bids shall offer a **"Cash Payment"** bonus, as set forth on the authorized bid form, for a lease having a primary term in conformity with whether said lease is an inland or offshore lease and the said bonus shall maintain the lease in full force and effect for the first year. If the bid offers an ANNUAL DELAY RENTAL, which is manda-tory for leases with terms of more than one (1) year, it shall not be for less than one-half (1/2) of the Cash Payment bonus bid and any bids containing an annual delay rental of less than one-half (1/2) of the Cash Payment bonus will be increased to the one-half (1/2) amount. Any lease granted shall be without warranty or any recourse whatsoever, either express or implied, against Lessor with regard to questions of title, not even for the return by Lessor of any payments received under the lease or being otherwise responsible therefore to Lessee. Under LSA- R. S. 30:127, the Minimum Royalty bid cannot be less than one-eighth (1/8) of all oil, gas or other liquid or gaseous minerals in solution and produced with oil or gas and saved or utilized. Rights to geothermal resources, free sulphur, potash, lignite, salt and other solid minerals are to be excluded from any oil or gas mineral lease and any bid purto questions of title, not even for the be excluded from any oil or gas mineral lease and any bid pur-porting to include those rights will be disregarded as to the extent of those rights only. All bidders are notified that the Mineral Board does not obligate itself to accept any bid, and that acceptance is at the sole discretion of the Mineral Board which reserves the right to reject any and all bids or to grant a lease on any portion of the tract advertised and to withdraw the remainder of the tract

Act 8 of the 2000 Second Extraordinary Legislative Session established two additional fees to be collected from mineral lessees on all mineral leases awarded on state owned lands and waterbot-toms. An additional fee of \$10 per acre will be collected and deposited into the Louisiana Wildlife and Fisheries Wildlife and Fisheries Conservation Fund. An addi tional fee of \$5 per acre will be collected and deposited into the Oil and Gas Regulatory Fund. A separate check in the amount of \$15 per acre made payable to the Office of Mineral Pageures chall be submitted Resources shall be submitted either accompanying the original bid (inside the sealed bid envelope) or mailed to the Office of Mineral Resources for receipt within ten (10) days after the bid is accepted and the lease is awarded. Bidders may use a regular check for pay-ment of the fees. The successful bidder will not receive the lease executed by the State Mineral Board until the fees are received. All leases awarded shall be executed upon terms and conditions provided in the current State lease form with all applicable riders appended thereto a copy of which is available for review in the Office of Mineral Resources, Petroleum ands Division, Leasing Section.

Certified check, cashier's

check or bank money order payable to the OFFICE OF MIN-ERAL RESOURCES for the full amount of the aforesaid Cash Payment bonus shall be submitted with and accompany each bid, and no bid, once submitted, may be thereafter withdrawn or canceled Once the bid is opened and accept-ed by the Mineral Board, the accompanying checks or money order shall be negotiated by the Office of Mineral Resources and the proceeds disbursed in the manner required by law. SPECIAL NOTE:

Under rules promulgated by the Department of Natural Resources in accordance with authority granted by Act 13 of the Extraordinary Session of Louisiana Legislature of 1988, a fee equal to ten percent (10%) of the Cash Payment bonus bid is required to be submitted by separate check, either accom panying the original bid (inside the sealed bid envelope) or mailed to the Office of Mineral Resources for receipt within ten (10) days after the bid is accepted and the lease is awarded. Bidders may use a regular check for the 10% fee. The successful bidder will not receive the lease executed by the State Mineral Board until the fee is received. If the fee check accompanies the bid in the sealed envelope and the bidder is unsuccessful, both the fee check and the Cash Payment bonus check will be returned to the unsuc-

creek will be returned to the unsuc-cessful bidder. The successful bidder to whom the lease is awarded who receives the written lease executed by the State Mineral Board shall return the written lease, duly executed by Lessee (all of named Lessees on the lease instrument), within TWENTY (20) DAYS of receipt of same under penalty for failure to do so of forfeiture of the lease, includso of torfetture of the lease, includ-ing the Cash Payment bonus and fee tendered and negotiated. Bids may be for the whole or any particularly described portion of the land advertised, but consistent with

are hereby notified that bids on por tions of tracts shall be described by metes and bounds and be accom ing thereon the portion bid upon.
The scale of the transparent plat ing thereon the portion bid upon. The scale of the transparent plat shall be the same as the scale of the OFFICIAL PLAT (NOT THE F & A PLAT) CONTAINED HEREIN and should identify the Point of Beginning with X and Y coordinates (if applicable), the Section, Township and Range, the Block No. (if offshore), the Parish, any adjacent existing State Mineral Leases, and, further, should clearly show the entire tract boundaries in relationship to the portion bid upon. show the entire tract boundaries in relationship to the portion bid upon. It shall also show the Topographic features (Land and Water) of the area in detail similar to the Official Plat contained herein. Failure to follow these guidelines in submitting a portion bid may result in outright rejection of the portion bid by the State Mineral Board at its sole discretion.

Notice is given that the State Mineral Board will include provisions in the lease to insure applicable payments attribut-able to the lease property without regard to adverse title claims, disputes, litigation or title failure and the language of those provisions is available to any interested party at the Prospective bidders should carefully examine the same prior to submitting any bid.

Some tracts available for leasing may be situated in the Louisiana Coastal Zone as defined in Act 361 of the Regular Session of the Louisiana Legislature of 1978 (promulgated as LSA-R. S. 49:213) and may be subject to the guide-lines and regulations promulgated by the Coastal Management Section of the Department of Natural Resources for operations in the Coastal Zone. The descriptions of Tract Nos

34453 though 34534 inclusive will be published in Baton Rouge on **April 17, 2002** in "The Advocate", which is the Official Journal of the State of Louisiana and also in the Official Journal of the Parishes in which the property is located. NOTE: All bids shall specify

the Cash Payment bonus for leases as a price per acre amount and an aggregate total amount. For purposes of rental and deferred development payments, the price per acre amount set forth in the bid, when multiplied by the appropriate acreage, shall deter-mine the full value of rental or deferred development payments to be made. If there are v discrepancies between the total State acreage specified in a lease and the actual State acreage within the geographical boundary of the lease tract, nevertheless, the price per acre specified in the bid for a appropriate State acreage within the geographical bound-ary of the lease tract to compute rental or deferred devel-

**OFFSHORE TRACT (Tract No.** 34453 herein) is the tract which lie seaward of the Louisiana shoreline, as hereinafter defined, but landward of the survey line lying three nautical miles from the Louisiana shoreline, all as deter-mined by the Report of the Special Master in the litigation in the Supreme Court of the United States styled United States v. State of Louisiana, et al, No. 9 Original and set out in the June 1975, Decree of the said Supreme Court. All bids on offshore tracts cannot specify a lease primary term exceeding **five (5) years.** Bids that specify a primary term exceeding five (5) years for an offshore tract may be rejected outright or the pri-mary term changed to five (5) years at the sole discretion of the State Mineral Board.

TRACT 34453 - PORTION OF BLOCK 4, EAST CAMERON AREA, REVISED, Cameron Parish, Louisiana - That portion of Block 4, East Cameron Area, Revised, Cameron Parish, Louisiana belonging to the State of Louisiana, belonging to the State of Louisiana and not under mineral lease on June 12, 2002, described lease on June 12, 2002, described as follows: Beginning at a point on the South line of Block 4, East Cameron Area, Revised, and the Southeast comer of State Lease No. 17327 having Coordinates of X = 1,502,112.00 and Y = 360,000.00; thence 7404.10 feet East along the South line of said East along the South line of said Block 4 to its Southeast corner hav-Block 4 to its Southeast corner having Coordinates of X = 1,509,516.10 and Y = 360,000.00; thence 6,000.00 feet North along the East line of said Block 4 to a point having Coordinates of X = 1,509,516.00 and Y = 366,000.00; thence 3,258.00 feet West to a point having Coordinates of X = 1,506,258.00 and Y = 366,000.00; thence 2,000.00 feet North to a point having Coordinates of X = 1,506,258.00 and Y = 368,000.00; thence 7,258.00 feet West to a point having Coordinates of X = 1,499,000.00 and Y = 368,000.00; thence 2,000.00 feet South to a point having Coordinates of X = 1,499,000.00 and Y = 368,000.00; thence 2,000.00 feet South to a point having Coordinates of X = 1,499,000.00 and Y = 368,000.00; thence 2,000.00 feet South to a point having Coordinates of X = 1,499,000.00 and Y = 368,000.00; thence 2,000.00 feet South to a point having Coordinates of X = 1,500,000.00 and Y = 368,000.00; thence 2,000.00 feet South to a point having Coordinates of X = 1,500,000.00 and Y = 368,000.00; thence 2,000.00 feet South to a point having Coordinates of X = 1,500,000.00 and Y = 368,000.00; thence 2,000.00 feet South to a point having Coordinates of X = 1,500,000.00 and Y = 360,000.00; thence 2,000.00 feet South to a point having Coordinates of X = 1,500,000.00 and Y = 360,000.00; thence 2,000.00 feet South to a point having Coordinates of X = 1,500,000.00 and Y = 3,500,000.00 and Y = 3,500.00 and Y = 3,500 thence 2,000.00 feet South to a point having Coordinates of X=1,499,000.00 and Y=366,000.00; thence 2,000.00 feet West to a point having Coordinates of X=1,497,000.00 and Y=366,000.00; thence 2,800.00 feet South to a point having Coordinates of X = 1,497,000.00 and Y = 363,200.00; thence 2,000.00 feet East along the North line of State Lease No. 16980 to a point having Coordinates of X = 1,499,000.00 and Y = 363,200.00 and being the Northeast corner of State Lease No. 16980; thence 3,112.00 feet No. 16980; thence 3,112.00 feet East along the North line of State Lease No. 17327 to a point having Coordinates of X = 1,502,112.00 and Y = 363,200.00 and being the Northeast corner of State Lease No. 17327; thence continue 3,200.00 feet South along the East line of said State Lease 17327 to the point of beginning containing the point of beginning, containing approximately 1,681.68 acres, as shown outlined on a plat on file in the Office of Mineral Resources,

as provided by the applicant. All bearings, distances and coordi-

nates are based on Louisiana Coordinate System of 1927 (South

Zone). NOTE: The above description of

the tract nominated for lease has been provided exclusively by the party nominating the tract for lease. Maps depicting the nominated tract, containing the bearings, distances and coordinates of the nominat-ed tract based on the Louisiana Coordinate ed tract based on the Louisiana Coordinate System of 1927, North or South Zone, as applicable, are available for public inspection and review at the offices of the Louisiana State Mineral Board from 10:00 a.m. to 3:00 p.m. Monday - Friday. Any mineral lease selected from the nominated tract and awardnominated tract and award ed by the Louisiana State Mineral Board shall be with-out warranty of any kind, either express, implied, or either expréss, implied, or statutory, including, but no limited to, the implied warranties or merchantability and fitness for a particular purpose. Should the mineral lease awarded by the Louisiana State Mineral Board be subsequently modified, cancelled or abrotated the total contracts. modified, cancelled or abro-gated due to the existence of conflicting leases, operat-ing agreements, private claims or other existing of future obligations or condi-tions which may affect all or any portion of the leased tract, it shall not relieve the Lessee of the obligation to pay any bonus due thereon to the Louisiana State to the Louisiana State Mineral Board, nor shall the Louisiana State Mineral Board be obligated to refund any consideration paid by the Lessee prior to such modification, cancellation, or abrogation, includ-ing, but not limited to bonuses, rents and royal-

NOTE: The State of Louisiana does hereby reserve, and this lease shall be subject to, the imprescriptible right of surface use in the nature of a servitude in favor of the of a servitude in favor of the Department of Natural Resources, including its Offices and Commissions, for the sole purpose of implementing, constructing, servicing and maintaining approved coastal zone management and/or restoration projects. restoration projects.
Utilization of any and all rights derived under this lease by the mineral lessee, its agents, successors or assigns, shall not interfere with nor hinder the reasonable surface use by the Department of Natural

> above reserved. INLAND TRACTS (Tract Nos. 34454 through 34507 inclusive herein) are those tracts which lie landward of the Louisiana shoreline as defined by the report of the Special Master in the litigation in the Supreme Court of the United States styled United States v. State States styled United States v. State of Louisiana, et al, No. 9 Original and set out in the June 1975, Decree of the said Supreme Court. All bids on inland tracts cannot specify a lease primary term exceeding three (3) years. Bids that specify a primary term exceeding three (3) years for an inland tract may be rejected outright or the primary term changed to three (3) years at the sole discretion of the State Mineral Board.

Resources, its Offices or

TRACT 34457 - Cameron Parish, Louisiana - All of the lands now or formerly constituting the beds and bottoms of all water bodies of every nature and descrip-tion and all islands and other lands formed by accretion or reliction, except tax lands, owned by and not under mineral lease from the State of Louisiana on June 12, 2002, situated in Cameron Parish Louisiana, within the following described boundaries: Beginning at a point having Coordinates of X = 1,185,000.00 and Y = 430,000.00; thence South 15,000.00 feet to a thence South 15,000.00 feet to a point having Coordinates of X = 1,185,000.00 and Y = 415,000.00; thence West 4,384.35 feet to a point on the Texas — Louisiana Boundary having Coordinates of X = 1,180,615.65 and Y = 415,000.00; thence along said Texas — Louisiana Boundary the following courses: North 49 degrees 40 minutes 55 seconds West 282.83 feet to a point having Coordinates of X = 1,180,400.00 and Y = 415,183.00; North 64 degrees 26 minutes 49 seconds West 1,646.00 feet to a point having Coordinates of X = 1,000 poi ing Coordinates of X = 1,178,915.00 and Y = 415,893.00; North 42 degrees 28 minutes 26 seconds West 1,443.90 feet to a point having Coordinates of X = 1,177,940.00 and Y = 416,958.00; North 19 degrees 16 minutes 02 seconds West 2,242.61 feet to a point having Coordinates of X = 1,177,200.00 and Y = 419,075.00; North 00 degrees 34 minutes 06 seconds West 4,235.21 feet to a point having Coordinates of X = 1,177,158.00 and Y = 423,310.00; North 11 degrees 17 minutes 15 seconds East 2,513.62 feet to a point having Coordinates of X = 1,177,650.00 and Y = 425,775.00; North 21 degrees 23 minutes 27 seconds East 4,016.69 feet to a point having Coordinates of X = 1,179,115.00 and Y = 429,515.00 and North 37 degrees 11 minutes 18 seconds East 608.80 feet to a 18 seconds East 608.80 reef to a point having Coordinates of X = 1,179,482.98 and Y = 430,000.00; thence East 5,517.02 feet to the point of beginning, containing approximately 2,444 acres, as shown outlined on a plat on file in the Office of Mineral Resources, beneatment of Natural Basources. the Office of Milneral Resources, as provided by the applicant, LESS AND EXCEPT that portion thereof, if any, located West of the boundary line between the States of Texas and Louislana as determined by the report of the Special Master in litigation in the Supreme Court of the United States styled Texas v. Louisiana et al No. 36 Original, or as otherwise approved Original, or as otherwise approved by said court. All bearings, dis-tances and coordinates are based on Louisiana Coordinate System of 1927 (South Zone). NOTE: The above description of

the tract nominated for lease has been provided exclusively by the p nominating the tract lease. Maps depicting the nominated tract, containing the bearings, distances and coordinates of the nominated tract based on the Louisiana Coordinate System of 1927, North or South Zone, as applicable,

are available for public inspection and review at the offices of the Louisiana State Mineral Board from 10:00 a.m. to 3:00 p.m. Monday - Friday. Any mineral lease selected from the nominated tract and award ed by the Louisiana State ed by the Louisiana State Mineral Board shall be without warranty of any kind, either express, implied, or out Warrany or any kinu, either express, implied, or statutory, including, but not limited to, the implied warranties or merchantability and fitness for a particular purpose. Should the mineral lease awarded by the Louisiana State Mineral Board be subsequently modified, cancelled or abrogated due to the existence of conflicting leases, operating agreements, private claims or other existing of future obligations or conditions which may affect all or any portion of the leased tract, it shall not relieve the Lessee of the obligation to Lessee of the obligation to pay any bonus due thereon to the Louisiana State Mineral Board, nor shall the Louisiana State Mineral Board be obligated to refund any consideration paid by the Lessee prior to

such modification, cancella

tion, or abrogation, includ-ing, but not limited to bonuses, rents and royal-

ties. NOTE: The State of Louisiana does hereby reserve, and this lease shall be subject to, the imprescriptible right of surface use in the nature of a servitude in favor of the Department of Natural Resources, including its Offices and Commissions, Offices and Commissions, for the sole purpose of implementing, constructing, servicing and maintaining approved coastal zone management and/or restoration projects. Utilization of any and all rights derived under this lease by the mineral lessee, its agents, successors or assigns, shall not interfere with nor hinder the reasonable surface use by the Department of Natural Resources, its Offices or above reserved.

TRACT 34458 - Cameron Parish, Louisiana - All of the lands now or formerly constituting the beds and bottoms of all water bodies of every nature and descrip-tion and all islands and other lands formed by accretion or reliction, except tax lands, owned by and not under mineral lease from the State of Louisiana on June 12, 2002, situated in Cameron Parish Louisiana, within the following described boundaries: Beginning at a point having Coordinates of X = 1,185,000.00 and Y = 430,000.00; thence East 11.000.00 feet to point having Coordinates of X = 1,196,000.00 and Y = 430,000.00 thence South 15,000.00 feet to a point having Coordinates of X = 1.196.000.00 and Y = 415.000.00 1,196,000.00 and Y = 415,000.00; thence West 11,000.00 feet to a point having Coordinates of X = 1,185,000.00 and Y = 415,000.00; thence North 15,000.00 feet to the point of beginning, containing approximately 2,024 acres, as shown outlined on a plat on file in the Office of Mineral Resources, the Office of Milneral Resources, as provided by the applicant. All bearings, distances and coordi-nates are based on Louisiana Coordinate System of 1927 (South

Zone). NOTE: The above description of É: The above description of the tract nominated for lease has been provided exclusively by the party nominating the tract for lease. Maps depicting the nominated tract, containing the bearings, distances and coordinates of the nominated tract based on the Louisiana Coordinate System of 1927, North or South Zone, as applicable, are available for public inspection and review at the offices of the Louisiana offices of the Louisiana State Mineral Board from 10:00 a.m. to 3:00 p.m. Monday - Friday. Any mineral lease selected from the nominated tract and award ed by the Louisiana State Mineral Board shall be withwineral board shall be with-out warranty of any kind, either express, implied, or statutory, including, but not limited to, the implied war-ranties or merchantability and fitness for a particular purpose. Should the mineral lease awarded by the Louisiana State Mineral Board be subsequently gated due to the existence of conflicting leases, operating agreements, private claims or other existing of future obligations or condi-tions which may affect all or any portion of the leased tract, it shall not relieve the Lessee of the obligation to pay any bonus due thereon to the Louisiana State Mineral Board, nor shall the Louisiana State Mineral Louisiana State Mineral Board be obligated to refund any consideration paid by the Lessee prior to such modification, cancella-tion, or abrogation, includ-ing, but not limited to, bonuses, rents and royal-

ties. NOTE: The State of Louisiana does hereby reserve, and this lease shall be subject to, the imprescriptible right of surface use in the nature of a servitude in favor of the Department of Natural Resources, including its Offices and Commissions, Offices and Commissions, for the sole purpose of implementing, constructing, servicing and maintaining approved coastal zone management and/or restoration projects. Utilization of any and all rights derived under this lease by the mineral lessee, its angels successor or its agents, successors or assigns, shall not interfere with nor hinder the reasonable surface use by the Department of Natural Resources, its Offices or

TRACT 34459 - Cameron Parish, Louisiana - All of the right, title and interest of the State of Louisiana in the mineral rights in and to the following described property, which is not under mine

above reserved.

al lease from the State of Louisiana on June 12, 2002, situated in Cameron Parish, Louisiana, and cameron Parish, Louisiana, and being more fully described as fol-lows: Parcel 1: Township 14 South, Range 15 West Section 30: Lot 7 (30.61 acres) and Lot 8 (32.65 acres) The above described parcel is estimated to contain approxiis estimated to contain approxi-mately 63.26 gross acres and 10.54 net acres, as shown out-lined on a plat on file in the Office of Mineral Resources, Department of Natural Resources. All bearings, Natural Hesources. All bearings, distances and coordinates are based on Louisiana Coordinate System of 1927 (South Zone).

NOTE: The above description of the tract nominated for lease has been provided.

exclusively by the party nominating the tract for lease. Maps depicting the nominated tract, containing the bearings, distances and coordinates of the nominatcoordinates of the nominated tract based on the Louisiana Coordinate System of 1927, North or South Zone, as applicable, are available for public inspection and review at the offices of the Louisiana State Mineral Board from 10:00 a.m. to 3:00 p.m. Monday - Friday. Any mineral lease selected from the nominated tract and awardnominated tract and award ed by the Louisiana State Mineral Board shall be with-Mineral Board shall be without warranty of any kind,
either express, implied, or
statutory, including, but not
limited to, the implied warranties or merchantability
and fitness for a particular
purpose. Should the mineral
lease awarded by the
Louisiana State Mineral
Louisiana be subsequently Board be subsequently modified, cancelled or abrogated due to the existence of conflicting leases, operat-ing agreements, private claims or other existing of future obligations or condi-tions which may affect all or any portion of the leased tract, it shall not relieve the Lessee of the obligation to pay any bonus due thereon to the Louisiana State Mineral Board, nor shall the Louisiana State Mineral Board be obligated to refund any consideration paid by the Lessee prior to such modification, cancella tion, or abrogation, includ-ing, but not limited to, bonuses, rents and royal-

ties. NOTE: The State of Louisiana does hereby reserve, and this lease shall be subject to, the imprescriptible right of surface use in the nature of a servitude in favor of the Department of Natural Resources, including its Offices and Commissions, servicing and maintaining approved coastal zone management restoration Utilization of any and all rights derived under this lease by the mineral lessee, its agents, successors or assigns, shall not interfere with nor hinder the reasonable surface use by the Department of Natural Resources, its Offices or above reserved.

TRACT 34460 - Cameron Parish, Louisiana - All of the right, title and interest of the State of Louisiana in the mineral rights in of Louisiana in the mineral rights in and to the following described property, which is not under miner-al lease from the State of Louisiana on June 12, 2002, situated in Cameron Parish, Louisiana, and being more fully described as fol-lows: Parcel 1: Township 14 South, Range 15 West Section 32: East Half of the Northwest Quarter (80.0 acres) and the Northwest Quarter of the Northwest Quarter (40.0 acres) The above described parcel is estimated to contain approxi-mately 120 gross acres and 20 net acres, as shown outlined on a plat on file in the Office of Mineral Resources, Department of Natural Resources, as provided by the applicant. All bearings, distances and coordinates are based on Louisiana Coordinate System of 1927 (South Zone). NOTE: The above description of

the tract nominated for lease has been provided exclusively by the party nominating the tract for lease. Maps depicting the nominated tract, contăining the bearings, distances and coordinates of the nominated tract based on the Louisiana Coordinate System of 1927, North or South Zone, as applicable, are available for public inspection and review at the offices of the Louisiana State Mineral Board from 10:00 a.m. to 3:00 p.m. Monday - Friday. Any mineral lease selected from the nominated tract and awardnominated tract, contain nominated tract and award ed by the Louisiana State Mineral Board shall be with out warranty of any kind, either express, implied, or either express, implied, or statutory, including, but not limited to, the implied war-ranties or merchantability and fitness for a particular purpose. Should the mineral lease awarded by the Louisiana State Mineral Poard he subsequently Board be subsequently modified, cancelled or abro modified, cancelled or abro-gated due to the existence of conflicting leases, operat-ing agreements, private claims or other existing of future obligations or condi-tions which may affect all or any portion of the leased tract, it shall not relieve the lesses of the obligation to Lessee of the obligation to pay any bonus due thereon to the Louisiana State to the Louisiana State Mineral Board, nor shall the Louisiana State Mineral Board be obligated to refund any consideration paid by the Lessee prior to such modification, cancella tion, or abrogation, includ-ing, but not limited to, bonuses, rents and royal-

ties. NOTE: The State of Louisiana does hereby reserve, and this lease shall be subject to, the imprescriptible right of surface use in the nature of a servitude in favor of the Department of Natura Resources, including its Offices and Commissions, for the sole purpose of implementing, constructing, servicing and maintaining

approved coastal zone management and/or restoration projects. Utilization of any and all rights derived under this lease by the mineral lessee, its agents, successors or assigns, shall not interfere with nor hinder the reasonable surface use by the Department of Natural Resources, its Offices or above reserved.

TRACT 34461 - Cameron Parish, Louisiana - All of the lands now or formerly constituting the beds and bottoms of all water bodies of every nature and description and all islands and other lands formed by accretion or reliction, except tax lands, owned by and not under mineral lease from the State of Louisiana on June 12, 2002, sit-uated in Cameron Parish, Louisiana, within the following cousiana, within the following described boundaries: Beginning at a point having Coordinates of X = 1,196,000.00 and Y = 415,000.00; thence North 15,000.00 feet to a point having Coordinates of X = 1,196,000.00 and Y = 430,000.00; thence East 14,000.00 feet to a point having Coordinates of X = 1,210,000.00 and Y = 430,000.00; thence South 15,000.00 feet to a point having Coordinates of X = 1,210,000.00 and Y = 415,000.00; thence West 14,000.00 feet to the point of beginning, containing point of beginning, containing approximately **864 acres**, as shown outlined on a plat on file in the Office of Mineral Resources, Department of Natural Resources as provided by the applicant. All bearings, distances and coordi-nates are based on Louisiana Coordinate System of 1927 (South Zone).
NOTE: The above description of

:: The above description of the tract nominated for lease has been provided exclusively by the party nominating the tract for lease. Maps depicting the nominated tract, containing the bearings, distances and coordinates of the nominated tract based on the coordinates of the nomination defined tract based on the Louisiana Coordinate System of 1927, North or South Zone, as applicable, are available for public inspection and review at the offices of the Louisiana State Mineral Board from 10,000 am to 3,000 nm. 10:00 a.m. to 3:00 p.m. Monday - Friday. Any mineral lease selected from the nominated tract and award ed by the Louisiana State Mineral Board shall be without warranty of any kind, either express, implied, or either express, implied, or statutory, including, but not limited to, the implied warranties or merchantability and fitness for a particular purpose. Should the mineral lease awarded by the Louisiana State Mineral Roard he subsequently. Board be subsequently modified cancelled or abrogated due to the existence of conflicting leases, operat-ing agreements, private claims or other existing of future obligations or condi-tions which may affect all or any portion of the leased tract, it shall not relieve the Lessee of the obligation to pay any bonus due thereon to the Louisiana State Mineral Board, nor shall the Louisiana State Mineral Board be obligated to refund any consideration paid by the Lessee prior to such modification, cancellation, or abrogation, includ-ing, but not limited to, bonuses, rents and royal-

ties. NOTE: The State of Louisiana does hereby reserve, and this lease shall be subject to, the imprescriptible right of surface use in the nature of a servitude in favor of the Department of Natura Resources, including its Offices and Commissions, Offices and Commissions, for the sole purpose of implementing, constructing, servicing and maintaining approved coastal zone management and/or restoration projects. restoration projects.
Utilization of any and all rights derived under this lease by the mineral lessee, its agents, successors or assigns, shall not interfere with nor hinder the reasonable surface use by the Department of Natural Resources, its Offices or Commissions, as herein

TRACT 34462 - Cameron Parish, Louisiana - All of the right, title and interest of the State of Louisiana in the mineral rights in and to the following described property, which is not under miner-al lease from the State of Louisiana al lease from the State of Louislana on June 12, 2002, situated in Cameron Parish, Louislana, and being more fully described as follows: Parcel 1: Township 14 South, Range 15 West Section 32: Northeast Quarter (160.0 acres) and North Half of the Southeast Quarter (80.0 acres). Section 33: Quarter (80.0 acres) Section 33: South Half of the Northwest Quarter (80.0 acres) and South Quarter (80.0 acres) and South Half (320.0 acres) Section 34: Southwest Quarter (160.0 acres) and Lot 8 (37.38 acres) Parcel 2: Township 15 South, Range 15 West Section 3: Lot 4 (12.01 acres), Lot 5 (26.65 acres), Lot 6 (38.65 acres), North-West Quarter of the Southeast Quarter (40.0 acres), West Half of the Northeast Quarter (80.0 acres), North Half of the Northwest Quarter (80.0 acres) and Southeast Quarter (40.0 acres) and Southeast Quarter (40.0 acres) Northwest Quarter (40.0 acres) Section 4: North Half of the Northeast Quarter (80.0 acres) The Northeast Quarter (80.0 acres) The above described two parcels are estimated to contain approximately 1,234.39 gross acres and 154.30 net acres, as shown outlined on a plat on file in the Office of Mineral Resources, Department of Natural Resources, all bearings, distances and coordinates are based on and coordinates are based on Louisiana Coordinate System of 1927 (South Zone). NOTE: The above description of the tract nominated for lease has been provided

exclusively by the party nominating the tract for lease. Maps depicting the nominated tract, containing lease. Maps depicting the nominated tract, containing the bearings, distances and coordinates of the nominated tract based on the Louisiana Coordinate System of 1927, North or South Zone, as applicable, are available for public inspection and review at the offices of the Louisiana State Mineral Board from 10:00 a.m. to 3:00 p.m.

Monday - Friday. Any min-eral lease selected from the nominated tract and awarded by the Louisiana State Mineral Board shall be with-Mineral Board shall be with-out warranty of any kind, either express, implied, or statutory, including, but not limited to, the implied war-ranties or merchantability and fitness for a particular purpose. Should the mineral lease awarded by the Louisiana State Mineral Board be subsequently modified, cancelled or abro-oated due to the existence modified, cancelled or abro-gated due to the existence of conflicting leases, operat-ing agreements, private claims or other existing of future obligations or condi-tions which may affect all or any portion of the leased tract, it shall not relieve the Lessee of the obligation to pay any bonus due thereor to the Louisiana State to the Louisiana State Mineral Board, nor shall the Louisiana State Mineral Board be obligated to refund any consideration paid by the Lessee prior to such modification, cancella tion, or abrogation, includ-ing, but not limited to, bonuses, rents and royal-

ties. NOTE: The State of Louisiana does hereby reserve, and this lease shall be subject to, the imprescriptible right of surface use in the nature of a servitude in favor of the Department of Natural Resources, including its Offices and Commissions, Offices and Commissions, for the sole purpose of implementing, constructing, servicing and maintaining approved coastal zone management and/or restoration projects. Utilization of any and all rights derived under this lease by the mineral lessee, its anents successors or its agents, successors or assigns, shall not interfere with nor hinder the reasonwith nor finder the reason-able surface use by the Department of Natural Resources, its Offices or Commissions, as herein-above reserved.

TRACT 34463 - Cameron Parish, Louisiana - All of the right, title and interest of the State of Louisiana in the mineral rights in of Louisiana in the mineral rights in and to the following described property, which is not under miner-al lease from the State of Louisiana on June 12, 2002, situated in Cameron Parish, Louisiana, and on June 12, 2002, Situated in Cameron Parish, Louisiana, and being more fully described as fol-lows: Parcel 1: Township 14 South, Range 15 West Section 34: All that part of the South Half of the Southeast Quarter lying East of Fort Sabine Military Reservation line (42.62 acres) Section 35: South Half of the South Half (160.0 acres) Section 36: South Half of the South Half (160.0 acres) Parcel 2: Township 15 South, Range 15 West Section 1: North Half (320.0 acres) Section 2: North Half (320.0 acres); all that part of North Half of the Southwest Quarter lying East of Fort Sabine Military Reservation line (77.50 acres); and all that part of Lot 3 of the North Half of the of Lot 3 of the North Half of the Southwest Quarter (2.50 acres) Section 3: All that part of the East Half of the East Half lying East of Fort Sabine Military Reservation line (42.29 acres) Parcel 3: Township 14 South, Range 14 West Section 31: Southwest Quarter (160.0 acres) Parcel 4: Township 15 South, Range 14 West Section 6: Northwest Quarter (160.0 acres) The four above 160.00 acres 150.00 acres 150.0 (160.0 acres) The four above described parcels are estimated to contain approximately 1,445.11 gross acres and 90.32 net acres, as shown outlined on a plat on file in the Office of Mineral Resources, Department of Natural Resources, as provided by the applicant. All bearings, distances and coordi-nates are based on Louisiana Coordinate System of 1927 (South

Zone). NOTE: The above description of the tract nominated for lease has been provided exclusively by the party nominating the tract for lease Mans depicting the nominated tract, containing the bearings, distances and coordinates of the nominated tract based on the Louisiana Coordinate System of 1927, North or South Zone, as applicable, are available for public inspection and review at the offices of the Louisiana State Mineral Board from 10:00 a.m. to 3:00 p.m. Monday - Friday. Any min-eral lease selected from the nominated tract and award ed by the Louisiana State Mineral Board shall be without warranty of any kind, either express, implied, or statutory, including, but not limited to, the implied warilmited to, the implied war-ranties or merchantability and fitness for a particular purpose. Should the mineral lease awarded by the Louisiana State Mineral Board be subsequently modified, cancelled or abro gated due to the existence of conflicting leases, operat-ing agreements, private claims or other existing of ing agreements, private claims or other existing of future obligations or conditions which may affect all or any portion of the leased tract, it shall not relieve the Lessee of the obligation to pay any bonus due thereor to the Louisiana State to the Louisiana State Mineral Board, nor shall the Louisiana State Mineral Board be obligated to refund any consideration paid by the Lessee prior to such modification, cancella tion, or abrogation, includ-ing, but not limited to, bonuses, rents and royalties. NOTE: The State of Louisiana does hereby reserve, and this lease shall be subject

to, the imprescriptible right of surface use in the nature of a servitude in favor of the Department of Natura Resources, including its Offices and Commissions, Offices and Commissions, for the sole purpose of implementing, constructing, servicing and maintaining approved coastal zone management and/or restoration projects. Utilization of any and al rights derived under this lease by the mineral lessee, its agents, successors or assigns, shall not interfere with nor hinder the reasonable surface use by the Department of Natural Department Resources, its Offices of

Commissions, as hereinabove reserved

TRACT 34464 - Cameron Parish, Louisiana - All of the lands now or formerly constituting the beds and bottoms of all water bodies of every nature and descrip-tion and all islands and other lands bodies of every nature and description and all islands and other lands formed by accretion or reliction, except tax lands, owned by and not under mineral lease from the State of Louisiana on June 12, 2002, situated in Cameron Parish, Louisiana, within the following described boundaries: Beginning at a point having Coordinates of X = 1,196,000.00 and Y = 415,000.00; thence South 17,343.12 feet to a point on the Texas — Louisiana Boundary having Coordinates of X = 1,196,000.00 and Y = 397,656.88; thence along said Texas — Louisiana Boundary the following courses: North 50 degrees 24 minutes 57 seconds West 373.69 feet to a point having Coordinates of X = 1,195,712.00 and Y = 397,895.00; North 69 degrees 02 minutes 23 seconds West 3,466.38 feet to a point having Coordinates of X = 1,195,715.00 and Y = 399,135.00; North 72 degrees 32 minutes 23 seconds North 72 degrees 32 minutes 27 seconds West 1,949.83 feet to a point having Coordinates of X = seconds West 1,949.83 feet to a point having Coordinates of X = 1,190,615.00 and Y = 399,720.00; North 65 degrees 00 minutes 08 seconds West 899,24 feet to a point having Coordinates of X = 1,189,800.00 and Y = 400,100.00; North 59 degrees 33 minutes 13 seconds West 759.77 feet to a point having Coordinates of X = 1,189,145.00 and Y = 400,485.00; North 42 degrees 37 minutes 22 seconds West 1,159.24 feet to a point having Coordinates of X = 1,188,360.00 and Y = 401,338.00;

point having Coordinates of X = 1,188,360.00 and Y = 401,338.00; North 12 degrees 45 minutes 31 seconds West 1,109.39 feet to a solid having Coordinates of X = 1,188,000.00 feet to a solid having Coordinates of X = 1,109.39 feet to a solid having Coordinates (20,000). point having Coordinates of X = 1,188,115.00 and Y = 402,420.00; North 03 degrees 26 minutes 19 seconds West 1,167.10 feet to a point having Coordinates of X = point having Coordinates of X = 1,188,045.00 and Y = 403,585.00; North 04 degrees 59 minutes 53 seconds West 1,320.02 feet to a saint having Coordinates of X = 1,320.00 feet to a saint having Coordinates of X = 1,320.00 point having Coordinates of X = 1,187,930.00 and Y = 404,900.00; North 18 degrees 08 minutes 01 seconds East 2,104.52 feet to a saint having Coordinates of X = 1,187,930.00 and Y = 404,900.00; point having Coordinates of X = 1,188,585.00 and Y = 406,900.00; North 06 degrees 54 minutes 40 seconds West 1,163.45 feet to a solid having Coordinates of X = 1,188,585.00 point having Coordinates of X = 1,188,445.00 and Y = 408,055.00; North 20 degrees 54 minutes 29 seconds West 476.37 feet to a solid having Coordinates of X = point having Coordinates of X = 1,188,275.00 and Y = 408,500.00; North 43 degrees 10 minutes 54 seconds West 1,782.81 feet to a solid having Coordinates of X = 200,000.00 point having Coordinates of X = 1,187,055.00 and Y = 409,800.00; North 41 degrees 19 minutes 15 seconds West 1,597.82 feet to a point having Coordinates of X = 1,186,000.00 and Y = 411,000.00; North 54 degrees 44 minutes 03 seconds West 1,714.67 feet to a point having Coordinates of X = 1,184,600.00 and Y = 411,990.00; North 52 degrees 19 minutes 43 seconds West 1,358.13 feet to a point having Coordinates of X = point having Coordinates of X = 1,183,525.00 and Y = 412,820.00; North 55 degrees 20 minutes 32 seconds West 2,233.26 feet to a point having Coordinates of X = point having Coordinates of X = 1.181.688.00 and Y = 414.090.00 and North 49 degrees 40 minutes 55 seconds West 1.406.43 feet to a point having Coordinates of X = 1,180,615.65 and Y = 415,000.00; 1,180,615.65 and Y = 415,000.00; thence East 15,384.35 feet to the point of beginning, containing approximately **1,166 acres**, as shown outlined on a plat on file in the Office of Mineral Resources, Department of Natural Resou Department of Natural Hesources, as provided by the applicant, LESS AND EXCEPT that portion thereof, if any, located West of the boundary line between the States of Texas and Louisiana as determined to the state of the state o mined by the report of the Special Master in litigation in the Supreme Court of the United States styled

lexas v. Louisiana et al No. 36 Original, or as otherwise approved by said court. All bearings, discances and coordinates are based on Louisiana Coordinate System of 1927 (South Zone).

NOTE: The above description of the tract nominated for lease has been provided exclusively by the party nominating the tract for lease. Maps depicting the nominated tract, conta the bearings, distances and coordinates of the nominatcoordinates of the nominated tract based on the Louisiana Coordinate System of 1927, North or South Zone, as applicable, are available for public inspection and review at the offices of the Louisiana State Mineral Board from 10:00 a.m. to 3:00 p.m. Monday - Friday. Any min-eral lease selected from the nominated tract and awarded by the Louisiana State Mineral Board shall be without warranty of any kind, either express, implied, or statutory, including, but not limited to, the implied warranties or merchantability and fitness for a particular purpose. Should the mineral lease awarded by the Louisiana State Mineral Board be subsequently gated due to the existence of conflicting leases, operat ing agreements, private claims or other existing of Lessee of the obligation to pay any bonus due thereor to the Louisiana State Mineral Board, nor shall the Louisiana State Mineral Board be obligated to such modification, cancella tion, or abrogation, includ-ing, but not limited to, bonuses, rents and royal-

Texas v Louisiana et al No. 36

ties. NOTE: The State of Louisiana does hereby reserve, and this lease shall be subject to, the imprescriptible righ of a servitude in favor of the Department of Resources, including its Offices and Commissions, for the sole purpose of implementing, constructing, servicing and maintaining approved coastal zone management and/o restoration projects Utilization of any and all rights derived under this lease by the mineral lessee, with nor hinder the reasonable surface use by the Department of Natural Resources, its Offices or above reserved.

TRACT 34465 - Cameron Parish, Louisiana -\_All of the lands now or formerly constituting the beds and bottoms of all water the beds and bottoms of all water bodies of every nature and description and all islands and other lands formed by accretion or reliction, except tax lands, owned by and not under mineral lease from the State of Louisiana on June 12, 2002, situated in Cameron Parish, Louisiana, within the following described by underies: Benipping at uated in Cameron Parish, Louisiana, within the following described boundaries: Beginning at a point having Coordinates of X = 1,209,000.00 and Y = 400,000.00; thence South 15,000.00 feet to a point having Coordinates of X = 1,209,000.00 and Y = 385,000.00; thence West 7,108.78 feet to a point having Coordinates of X = 1,201,891.22 and Y = 385,000.00; thence along said Texas – Louisiana Boundary having Coordinates of X = 1,201,891.22 and Y = 385,000.00; thence along said Texas – Louisiana Boundary the following courses: North 16 degrees 22 minutes 12 seconds West 696.22 feet to a point having Coordinates of X = 1,201,695.00 and Y = 385,668.00; North 23 degrees 23 minutes 27 seconds West 743.07 feet to a point having Coordinates of X = 1,201,400.00 and Y = 386,350.00; North 34 degrees 12 minutes 57 seconds West 906.97 feet to a point having Coordinates of X = 1,200,890.00 and Y = 387,100.00; North 22 degrees 49 minutes 23 seconds West 1,301.93 feet to a point having Coordinates of X = 1,200,890.00 and Y = 388,300.00; North 36 degrees 57 minutes 22 seconds West 1,304.00 feet to a point having Coordinates of X = 1,200,890.00 and Y = 388,300.00; North 36 degrees 57 minutes 22 seconds West 1,304.00 feet to a point having Coordinates of X = 1,200,890.00 and Y = 388,800.00; North 36 degrees 57 minutes 22 seconds West 1,304.00 feet to a point having Coordinates of X = 1,200,800.00 and Y = 388,800.00; North 36 degrees 57 minutes 22 seconds West 1,304.00 feet to a point having Coordinates of X = 1,200,800.00 and Y = 380,800.00; North 36 degrees 57 minutes 22 seconds West 1,304.00 feet to a point having Coordinates of X = 1,200,800.00 and Y = 380,800.00; North 36 degrees 57 minutes 22 seconds West 1,304.00 feet to a point having Coordinates of X = 1,200,800.00 and Y = 380,800.00; North 36 degrees 50 minutes 20 seconds West 1,304.00 feet to a point having Coordinates of X = 1,200,800.00 and Y = 380,800.00; North 36 degrees 50 minutes 20 seconds West 1,304.00 feet to a point having Coordinates of X = 1,200,800.00 and Y = 380 1,200,385.00 and Y = 388,300.00; North 36 degrees 57 minutes 22 seconds West 1,996.00 feet to a point having Coordinates of X = 1,199,185.00 and Y = 389,895.00; North 20 degrees 24 minutes 01 seconds West 645.48 feet to a point having Coordinates of X = 1,198,960.00 and Y = 390,500.00; North 02 degrees 32 minutes 41 seconds East 900.89 feet to a point having Coordinates of X = 6000 feet of the coordinates of X = 1,000 feet of the coordinates of X = 1, having Coordinates of X = 1,199,000.00 and Y = 391,400.00; North 10 degrees 56 minutes 02 seconds East 896.27 feet to a point seconds East 896.27 feet to a point having Coordinates of X=1,199,170.00 and Y=392,280.00; North 33 degrees 19 minutes 16 seconds West 1,938.72 feet to a point having Coordinates of X=1,198,105.00 and Y=393,900.00; North 36 degrees 50 minutes 12 seconds West 687.20 feet to a point having Coordinates of X=1,197,693.00 and Y=394,450.00; North 20 degrees 10 minutes 29 seconds West 1,864.39 feet to a point having Coordinates of X=1,197,693.00 and Y=394,450.00; North 20 degrees 10 minutes 29 seconds West 1,864.39 feet to a point having Coordinates of X=1,197,193.00seconds West 1,864.39 feet to a point having Coordinates of X = 1,197,050.00 and Y = 396,200.00; North 26 degrees 22 minutes 52 seconds West 1,114.01 feet to a point having Coordinates of X = 1,196,555.00 and Y = 397,198.00 and North 50 degrees 24 minutes 57 seconds West 720.14 feet to a point having Coordinates of Y point having Coordinates of X = 1,196,000.00 and Y = 397,656.88; thence North 2 343 13 feet to point having Coordinates of X = 1,196,000.00 and Y = 400,000.00 thence East 13,000.00 feet to the point of beginning, containing approximately **702** acres, as shown outlined on a plat on file in the Office of Mineral Resources the Office of Mineral Hesources, Department of Natural Resources, as provided by the applicant, LESS AND EXCEPT that portion thereof, if any, located West of the bound-ary line between the States of Texas and Louisiana as determined by the report of the Specia Master in litigation in the Supreme Court of the United States styled Court of the United States styled Texas v. Louisiana et al No. 36 Original, or as otherwise approved by said court. All bearings, dis-tances and coordinates are based on Louisiana Coordinate System of 1927 (South Zone). NOTE: The above description of

the tract nominated for lease has been provided exclusively by the party nominating the tract for lease. Maps depicting the nominated tract, containing the bearings, distances and coordinates of the nominated tract based on the Louisiana Coordinate Editact based on the Louisiana Coordinate System of 1927, North or South Zone, as applicable, are available for public inspection and review at the offices of the Louisiana State Mineral Board from 10:00 a.m. to 3:00 p.m. 10:00 a.m. to 3:00 p.m. Monday - Friday. Any mineral lease selected from the nominated tract and award Mineral Board shall be with out warranty of any kind either express, implied, or eitmer express, implied, or statutory, including, but not limited to, the implied war-ranties or merchantability and fitness for a particular purpose. Should the mineral lease awarded by the Louisiana State Mineral Roard he subsequently Board be subsequently gated due to the existence of conflicting leases, operat-ing agreements, private claims or other existing of future obligations or condi tions which may affect all or any portion of the leased tract, it shall not relieve the Lessee of the obligation to Louisiana State Louisiana State Minera Board be obligated to refund any consideration paid by the Lessee prior to tion, or abrogation, includ-ing, but not limited to bonuses, rents and royalties. NOTE: The State of Louisiana

does hereby reserve, and this lease shall be subject of surface use in the nature of a servitude in favor of the Department of Natura Resources, including its Offices and Commissions, for the sole purpose of implementing, constructing, servicing and maintaining approved coastal zone Utilization of any and all rights derived under this lease by the mineral lessee, its agents, successors or assigns, shall not interfere with nor hinder the reasonable surface use by the Department of Natural Resources, its Offices o

RUN: Apr. 18 (A-49)

#### **LEGAL NOTICES** Cont. from Page 6.

Revised Statutes of 1950, as amended

DISTRICT PRECINCT 4, KLONDIKE COMMUNITY CENTED ATT ELECTION NITY CENTÉR, ALL, KLONDIKE,

LOUISIANA NOTICE IS HEREBY FURTHER GIVEN that the said special election will be held in accordance with the provisions of the Louisiana Election Code (Title 18 of the Louisiana Revised Statutes), including Chapter 6-A thereof, and other constitutional and statutory authority supplemental thereto. Such officers appointed to hold the said election, and such substitutes therefor as are selected and designated in compliance with law, will make due returns thereof to the Clerk of Court of Cameron Parish and to the Cameron Parish Police Jury, the governing authority of said District.

NOTICE IS HEREBY FURTHER GIVEN that the commissioners-incharge duly certified by the Clerk of Court of Cameron Parish and selected by the Parish Board of Election Supervisors as provided for in R.S. 18:433, as amended, are hereby designated as the commissioners-in-charge to serve at the polling places designated in the election herein called. The commissioners of election and alternate commissioners of election shall be appointed by the Cameron Parish Clerk of Court, in accordance with R.S. 18:1286, as amended. In the event the election herein called held at the same time as the election of public officials the commissioners and alternate commissioners shall be those commissioners and alternate commissioners selected for the election of public officials, in accordance with R.S.18:1286, as amended.

NOTICE IS HEREBY FURTHER GIVEN that the Police Jury, the governing authority of Fire Protection District No. Fifteen, will meet at its regular meeting place, the Cameron Parish Police Jury Annex Building, Cameron, Louisiana, on Monday, the 3rd day of June, 2002, at 5:00 PM, and will then and there, in open and public session, proceed to examine and canvass the returns as certified by the Clerk of Court of Cameron Parish, Louisiana, and declare the result of the said special election.

All registered voters of Fire Protection District No. Fifteen, Cameron Parish, Louisiana are entitled to vote at said special election and voting machines will be conduct of the election.

THUS DONE AND SIGNED on this, the 4th day of February, 2002.

APPROVED:

CHARLES PRECHT, III, PRESIDENT CAMERON PARISH POLICE JURY BONNIE W. CONNER, SECRETARY RUN: Mar. 14, 21, 28, Apr. 4, 11, 18, 25, May 2 (M-20)

#### EXHIBIT A" NOTICE OF SPECIAL ELECTION

Pursuant to the provisions of a resolution adopted by the Board of Commissioners of Recreation District No. Six, Cameron Parish, Louisiana, the governing authority of the District, on January 16, 2002, NOTICE IS HEREBY GIVEN that a special election will be held in Recreation District No. Six Cameron Parish, Louisiana, on Saturday, May 4, 2002, and that at said election there will be submitted to all registered voters of said Parish qualified and entitled to vote at the said election under the Constitution and laws of the State of Louisiana and the Constitution and laws of the United States, the following Proposition, to-

#### PROPOSITION

SUMMARY: AUTHORITY FOR CREATION DISTRICT NO. SIX TO COLLECT, FOR 10 YEARS, A TAX OF SIX AND NINETY-THRÉE HUN-DREDTHS MILLS PER ANNUM FOR OPERATING AND MAINTAINING SAID DISTRICT'S RECREATION FACILITIES WITHIN AND FOR SAID DISTRICT.

Shall Recreation District No. Six of the Parish of Cameron, be authorized to levy a tax of six and ninety-three hundredths (6.93) mills on the dollar of assessed valuation on all property subject to taxation in said District, for a period of ten (10) years, commencing with the year 2003, for the purpose of operating and maintaining said District's Recreation facilities within and for said District?

NOTICE IS HEREBY FURTHER GIVEN that said special election will be held at the polling places set forth below, all situated within Recreation District No. Six, Cameron Parish, Louisiana, which polls will open at six o'clock (6:00) a.m. and close at eight o'clock (8:00) p.m., in compliance with the provisions of Section 541 of Title 18 of the Louisiana Revised Statutes of

1950, as amended (R.S. 18:541): ELECTION DISTRICT 1; PRECINCT 1, JOHNSON BAYOU COMMUNITY CENTER, PORTION, JOHNSON BAYOU, LOUÍSIANA

ELECTION DISTRICT 1; PRECINCT 2, CAMERON PARISH POLICE JURY ANNEX, ALL; CAMERON, LOUISIANA

ELECTION DISTRICT 5; PRECINCT 1, CREOLE MULTIPUR-POSE BLDG., PORTION, CREOLE, LOUISIANA

ELECTION DISTRICT PRECINCT 1, OUR LADY OF THE SEA CATHOLIC CENTER, ALL,

CAMERON, LOUISIANA

NOTICE IS HEREBY FURTHER GIVEN that the said special election will be held in accordance with the provisions of the Louisiana Election Code (Title 18 of the Louisiana Revised Statutes), including Chapter 6-A thereof, and other constitutional and statutory authority supplemental thereto. Such officers appointed to hold the said election, and such substitutes therefor as are selected and designated in compliance with law, will make due returns thereof to the Clerk of Court of Cameron Parish and to the Board of Commissioners of Recreation District No. Six, Cameron Parish, Louisiana, the governing authority of said

NOTICE IS HEREBY FURTHER GIVEN that the commissioners-incharge duly certified by the Clerk of Court of Cameron Parish and selected by the Parish Board of Election Supervisors as provided for in R.S. 18:433, as amended, are hereby designated as the commissioners-in-charge to serve at the polling places designated in the election herein called. The commissioners of election and alternate commissioners of election shall be appointed by the Cameron Parish Clerk of Court, in accordance with R.S. 18:1286, as amended. In the event the election herein called is held at the same time as the election of public officials the commissioners and alternate commissioners shall be those commissioners and alternate commissioners selected for the election of public officials, in accordance with R.S. 18:1286,

NOTICE IS HEREBY FURTHER GIVEN that the Board of Commissioners of Recreation District GIVEN No. Six, Cameron Parish, Louisiana, the governing authority of said District, will meet at its regular meeting place, the Recreation District No. Six Recreation Center Cameron. Louisiana, on Wednesday the 15th day of May, 2002, at 6:30 PM, and will then and there, in open and public session, proceed to examine and canvass the returns as certified by the Clerk of Court of Cameron Parish, Louisiana, and declare the result of the said special election.

All registered voters of Recreation District No. Six, Cameron Parish, Louisiana are entitled to vote at said special election and voting machines will be used in the conduct of the elec-

THUS DONE AND SIGNED on

this, the 16th day of January, 2002. APPROVED: MARY RICHARD, PRESIDENT RECREATION DISTRICT NO. SIX

BELINDA DOCKINS, SECRETARY RUN: Mar. 14, 21, 28, Apr. 4, 11, 18, 25, May 2 (M-21)

#### "EXHIBIT A"

NOTICE OF SPECIAL ELECTION Pursuant to the provisions of a resolution adopted by the Board of Commissioners of Waterworks District No. One. Cameron Parish, Louisiana, the governing authority of the District. on February 27, 2002, NOTICE IS HEREBY GIVEN that a special election will be held in Waterworks District No. One, Cameron Parish, Louisiana, on Saturday, May 4, 2002, and that at said election there will be submitted to all registered voters of said Parish qualified and entitled to vote at the said election under the Constitution and laws of the State of Louisiana and the Constitution and laws of the the following United States, Proposition, to-wit: PROPOSITION

SUMMARY: AUTHORITY FOR WATERWORKS DISTRICT NO. ONE TO COLLECT, FOR 10 YEARS, A TAX OF FIVE AND TWENTY-EIGHT HUNDREDTHS MILLS PER ANNUM FOR OPERATING AND MAINTAIN-ING SAID DISTRICT'S WATER SYS-TEMS WITHIN AND FOR SAID DIS-TRICT.

Shall Waterworks District No. One of the Parish of Cameron, be authorized to levy a tax of five and twentyeight hundredths (5.28) mills on the dollar of assessed valuation on all property subject to taxation in said District. for a period of ten (10) years, commencing with the year 2002, for the purpose operating and maintaining said District's Water systems within and for said District?

NOTICE IS HEREBY FURTHER GIVEN that said special election will be held at the polling places set forth below, all situated within Waterworks District No. One, Cameron Parish, Louisiana, which polls will open at six o'clock (6:00) a.m. and close at eight o'clock (8:00) p.m., in compliance with the provisions of Section 541 of Title 18 of the Louisiana Revised Statutes of 1950, as amended (R.S. 18:541):

ELECTION DISTRICT PRECINCT 2, CAMERON PARISH POLICE JURY ANNEX, ALL, CAMERON, LOUISIANA

ELECTION DISTRICT 6; PRECINCT 1, OUR LADY OF THE SEA CATHOLIC CENTER, POR-TION, CAMERON. LOUISIANA

NOTICE IS HEREBY FURTHER GIVEN that the said special election will be held in accordance with the provisions of the Louisiana Election Code (Title 18 of the Louisiana Revised Statutes), including Chapter 6-A thereof, and other constitutional and statutory authority supplemental thereto. Such officers appointed to hold the said election, and such substitutes therefor as are selected and designated in compliance with law, will make due returns thereof to the Clerk of Court of Cameron Parish and to the Board of Commissioners of Waterworks District No. One, Cameron Parish, Louisiana, the governing authority of said

NOTICE IS HEREBY FURTHER GIVEN that the commissioners-incharge duly certified by the Clerk of Court of Cameron Parish and selected by the Parish Board of Election Supervisors as provided for in R.S. 18:433, as amended, are hereby designated as the commissioners-in-charge to serve at the polling places designated in the election herein called. The commissioners of election and alternate commissioners of election shall be appointed by the Cameron Parish Clerk of Court, in accordance with R.S. 18:1286, as amended. In the event the election herein called is held at the same time as the election of public officials the commissioners and alternate commissioners shall be those commissioners and alternate commissioners selected for the election of public officials, in accordance with R.S. 18:1286, as amended.

NOTICE IS HEREBY FURTHER GIVEN that the Board of Commissioners of Waterworks District No. One, Cameron Parish, Louisiana, the governing authority of said District, will meet at its regular meeting place, the Cameron Waterboard office Cameron, Louisiana, on Thursday the 23rd day of May, 2002, at 6:00 PM, and will then and there, in open and public session, proceed to examine and canvass the returns as certified by the Clerk of Court of Cameron Parish, Louisiana, and declare the result of the said special

All registered voters of Waterworks District No. One, Cameron Parish, Louisiana are entitled to vote at said special election and voting machines will be used in the conduct of the elec-

tion.
THUS DONE AND SIGNED on this, the 27th day of February, 2002. APPROVED: J. C. MURPHY, PRESIDENT

WATERWORKS DISTRICT NO. ONE ATTEST: LORI LEBLANC, SECRETARY RUN: Mar. 14, 21, 28, Apr. 4, 11, 18, 25, May 2 (M-22)

SUCCESSION OF NO. 300-2766 MAX KAPLAN

#### 38TH JUDICIAL DISTRICT COURT PARISH OF CAMERON STATE OF LOUISIANA NOTICE OF FILING OF PETITION FOR PRIVATE SALE

Notice is hereby given that Pierre V. Miller of this succession has petitioned this Court for authority to sell its undivided interests in immovable property belonging to this succession a private sale in accordance with the provisions of Art. 3281 of the Code of Civil Procedure for \$278.50 cash, without warranty and with reservation of minerals with all costs of closing to be at the expense of buyer according to the terms and conditions found in the petition filed herein. The immovable property to be sold at private sale is

described as follows:
ANY AND ALL PROPERTY
OWNED BY THE SUCCESSION LOCATED IN:

5: VERMILLION TRACT PARISH, TOWNSHIP 15 SOUTH, RANGE 1 EAST: 2. TRACT 6: VERMILION PARISH,

TOWNSHIP 15 SOUTH, RANGE 1 3. TRACT 7: VERMILION PARISH, TOWNSHIP 15 SOUTH, RANGE 1

4. TRACT 8: VERMILION PARISH, TOWNSHIP 15 SOUTH, RANGE 1 EAST.

TRACT 84: VERMILION PARISH, TOWNSHIP 15 SOUTH, RANGE 1 EAST.

85: VERMILION TRACT PARISH, TOWNSHIP 16 SOUTH, RANGE 1 EAST. TRACT 86: VERMILION

PARISH, TOWNSHIP 16 SOUTH, RANGE 1 EAST. 8. TRACT 87: VERMILION PARISH, TOWNSHIP 16 SOUTH,

RANGE 1 EAST. TRACT 88-a: VERMILION PARISH, TOWNSHIP 16 SOUTH, RANGE 1 EAST. TRACT 88-b: VER-

MILION PARISH, TOWNSHIP 16 SOUTH, RANGE 1 EAST. 10. TRACT 89: VERMILION PARISH, TOWNSHIP 16 SOUTH, RANGE 1 EAST.

ALL AS IS MORE FULLY SHOWN ON THE PETITION FOR PRIVATE SALE CONTAINED IN THE COURT PROCEEDINGS OF THIS SUCCES-

Any heir, legatee or creditor who opposes this proposed sale must file an opposition within seven (7) days from the day on which the last publication appears.

/s/ Debbie Savoie Deputy Clerk of Court, Cameron

Thirty-eight Judicial District Court RUN: Apr. 4 (A-7)

#### PUBLIC NOTICE

Sealed bids will be received by Cameron Parish Police Jury until 1:30 p.m., Monday, April 29, 2002, in the meeting room of the Parish Government Building, Cameron, Louisiana, for a contract providing security at the Jetty Fishing Pier located in Cameron, Louisiana.

All bids must be submitted on bid forms which may be obtained at the Cameron Parish Police Jury office, Cameron, Louisiana, during normal business hours BY: /s/ Bonnie W. Conner

BONNIE W. CONNER, SECRETARY RUN: Apr. 4, 11, 25 (A-12)

#### ADVERTISEMENT FOR BIDS

Sealed proposals for the construction of the following project will be received by the Cameron Parish Gravity Drainage District Number 9, Cameron Parish, Louisiana until 6:00 PM on 7 May 2002 at the Hackberry Recreation enter, 1250 Recreation Circle, Hackberry, LA 70645 (337-762-3346) Project number: 2002-05

Drainage Improvements associated ith parish Roads 661 Hackberry, LA

The rules and regulations for the State Licensing Board for contractors will apply; the contract being classified

II. Highway, street and bridge construction 9: Earthwork, drainage and levees or 11: Culverts and drainage

Proposal forms will not be issued later than 24 hours prior to the hour and date set for receiving proposals. Every bid submitted shall be accompanied by a certified check or bid bond in the amount of 5% of the bid and shall be made payable to the Cameron Parish Gravity Drainage District Number 9.

Full information and proposal forms are available at the office of Lonnie G. Harper & Associates, Inc., Post Office Box 229, Grand Chenier, Louisiana 70644-0229 (337)538-2574. Plans and specifications may be inspected upon deposit of \$50.00 per set. Bids must be submitted on proposal forms provided by the engineer. Official action will be taken at the regularly scheduled Cameron Parish Gravity Drainage District 9 meeting. The Cameron Parish Gravity Drainage District Number 9 reserves the right to reject any or all the proposals and to waive informalities. Cameron Parish Gravity Drainage dis-

trict no. 9 /s/Blaine Johnson, Chairman RUNS: April 11, 18, 25, May 2 - A 37

NOTICE The Johnson Bayou Recreation Center will be bidding off a computer "as is". Anyone interested needs to submit bids in a sealed envelope to the recreation center by May 9, 2002. RUNS: April 11, 18, 25, May 2 - A 40

#### CAMERON PARISH WATERWORKS DISTRICT NO. 10 PROCEEDINGS

The Cameron Parish Waterworks District No. 10 met in Regular Session on Tuesday, March 12, 2002 at 6:15 p.m. at the Johnson Bayou Waterworks Office in the village of Johnson Bayou, Louisiana. Members Present were: Mrs. Connie Trahan, Mr. Lloyd Badon, Mr. J. P. Constance, Mr. Jessie Simon, Jr. and Mr. Nathan Griffith. Members absent were: none. Guest attending none.

It was moved by Mr. Griffith, seconded by Mr. Constance, and carried to call the meeting to order.

it was moved by Mr. Simon, seconded by Mr. Constance, and carried that the minutes be read and accepted. It was moved by mr. Badon, second-

ed by Mr. Simon, and carried to approve the bills as paid. The management class that was attended by all board members and employees was discussed. Rhonda will

obtain various information and present it to the board at the next meeting. The GPS that was previously

Page 7, The Cameron Parish Pilot, Cameron, La., April 18, 2002 ordered was no longer available. Mr. Griffith will look in Houston for a GPS

the December 2001 meeting was dis-

cussed. Some revisions were made and

the public will be notified at a later

ed by Mrs. Trahan, and carried to make

an amendment to the recent policy per-

taining to the date that the billing rate

will be enforced for multi-metered cus-

Jessie provided the board with infor-

mation obtained pertaining to electron-

ic meters. This issue will be discussed

at the next meeting.

There being no further business to

discuss on a motion by Mr. Griffith,

seconded by Mr. Simon and carried the

be held on May 14, 2002 at 6:15 p.m. at

Regular Meeting

Board of Commissioners of the

**Hackberry Recreation District** 

March 11, 2002

Commissioners of the Hackberry

Recreation District was held at the

Hackberry Recreation Center in

Hackberry, Cameron Parish, Louisiana

Members Present: Carrie Hewitt,

Cliff Cabell, Clarence Silver, Blane

The meeting was called to order by the chairman, Cliff Cabell, and the fol-

The minutes of the regular meeting

of February 11, 2002 were read and

motion was made by Carrie Hewitt,

seconded by Clarence Silver, and car-

Motion was made by Kenny Welch,

Business of the meeting completed,

APPROVED:

/s/Cliff Cabell CHAIRMAN

OCS-G

Coastal

seconded by Blane Buford, and carried

motion was made by Clarence Silver,

seconded by Blane Buford, and carried

LEGAL NOTICE

tency review of an Initial Exploration

Plan by the Coastal Management

Section/Louisiana Department of

Natural Resources for the plan's con-

sistency with the Louisiana Coastal

1360 Post Oak Blvd., Suite 2400.

Location: Leases OCS-G 19082/19085. Garden Banks Blocks

Applicant: Davis Offshore, L.P.

Description: Exploratory activities

will include the drilling and completion

of three (3) exploratory wells. Support

operations will be from an onshore base

located in Cameron, Louisiana. No eco-

logically sensitive species or habitats

are expected to be affected by these

is available for inspection at the

located on the 10th floor of the State

Lands and Natural Resources

Building, 625 North 4th Street, Baton

Rouge, Louisiana. Office hours: 8:00

a.m. to 5:00 p.m., Monday thru Friday.

The public is requested to submit com-

ments to the Louisiana Department of

Resources

Management Division, Attention: OCS

Plans, P. O. Box 44487, Baton Rouge,

Louisiana 70804-4487. Comments must be received within 15 days of this

notice or 15 days after the Coastal

Management Section obtains a copy of

the plan and it is available for public

inspection. This public notice is provid-

ed to meet the requirements of the

NOAA Regulations on Federal

Consistency with approved Coastal

Board meeting of the Lower Cameron Parish Ambulance

District

137 Oliver Rd, Cameron, LA

Feb. 20, 2002 Meeting

President Phyllis Pinch. Roll call

taken, all present. Pledge and Prayer

and read. Loston motioned that they be

accepted, Michaeil seconded; none

opposed-motion carried.

Byron Broussard presented the
Directors report. 1. Call volume: 27

emergencies; 22 transfers; 9 standbys

out.
3. New tax receivable check received

this month. Loston made a motion that

this be deposited into an interest bear-

ing account, as we may have to pay this

money back, with interest; because it

was taxes paid in protest. Sethie sec-

5. Billings report & monies collected

7. Retirement discussed and tabled until the GC STATION is open.

explained the process to the board and

made the motion conditional on the

9. Byron gave a report on the

progress of the 911 meetings. Loston

made a motion to pledge \$20,000 for

District 1. Sethie seconded, none

written off this month was presented to

each board member. Mr. Breaux, our

accountant suggested that this list be

made available to the board as a check

and balance for the secretary and direc-

tor. Phyllis looked over the list and

Loston made a motion that we grant

10. A copy of all Parish residents

availability of funds through the years.

Chris seconded, none opposed.

8. Loston made a motion to accept the new pay scale that he, Byron and John had been working on. He

4. Report on taxes year to date.

2. Copies of bank statements handed

Copies of the minutes distributed

Meeting called to order at 5:25 by

Management Programs.

RUN: April 18 - A 43

Natural

recited.

for district 2.

onded, none opposed.

6. Expense summary.

report.

opposed.

signed it.

oastal Management Division o

A copy of the plan described above

Public Notice of Federal Consis-

ried to accept the minutes as read.

to accept the financial statements.

to adjourn the meeting.

/s/Dwayne Sanner

RUNS: April 18 - A 42

Resources Program.

Houston, Texas 77056.

166/210. Offshore, Louisiana.

SECT./TREAS.

ATTEST:

at 6:00 pm, Monday, March 11, 2002.

Buford, and Kenny Welch.

M/P Advisors: None.

Guests: None.

Members Absent: None.

lowing business was discussed.

The regular meeting of the board of

The next Waterworks Meeting will

APPROVED:

/s/Nathan Griffith

Nathan Griffith, Chairman

meeting was adjourned at 8:30 p.m.

the Waterworks Office.

/s/J. P. Constance J. P. Constance, Secretary RUNS: April 18 - A 41

tomers.

ATTEST:

It was moved by Mr. Simon, second-

for the Waterworks. It was moved by Mrs. Trahan, seconded by Mr. Badon, and carried to have 3 more loads of limestone delivered on Bud's Lane to fix the road from previous construction.

the request of the Lower Cameron

Parish Police Jurors that we continue to stand-by and back-up District 2. The

motion was seconded by Chris Mooney, none opposed; motion carried. This was discussed and a resolution was written by the board. The secretary was asked to type this document up in order for the board members to sign it this The policy that was implemented at evening. The task was accomplished

> The resolution read as follows: RESOLUTION State of Louisiana

Parish of Cameron Whereas, the Lower Cameron Ambulance Service was requested by the Cameron Parish Police Jury to perform back-up and stand-by services when needed for the Cameron Parish Ambulance District 2; and

and the board signed the resolution

Whereas, the lower Cameron Parish Ambulance Service, believing that safety and urgency in an emergency situation should come first, has agreed to comply with the request to back-up and forCameron stand-by Ambulance District 2.

Now, therefore, be it resolved by the lower Cameron Ambulance Service, that this District will help to serve the Cameron Parish Ambulance District 2 when needed.

Adopted and approved this 20th day of February, 22, 2002.

Approved: Phyllis Pinch - President Sethie Trosclair - Vice President Loston McEvers Chris Mooney Michaeil Booth Byron Broussard - Director

Attested: Susan Clement - Secretary

GC Station was discussed. A house has been found and the owner is doing some repairs. The owner is asking \$200 a month for rent. Michaeil made a motion to accept the house, seconded by Chris; Loston abstained from voting-none opposed Michaeil made a motion to do the minor repairs needed in the house and have utilities transferred and supplies gathered; with a tentative opening date of April 1, 2002. The house will need appliances, yard maintenance equipment, some furniture and air/heat units. The tentative amount allotted to open the house and make it livable was \$5700.00. Sethie seconded, none opposed.

Sethie made a motion to advertise for new employees. She suggested that we begin taking applications and resumes'  $\mathbf{for}$ Paramedics, Intermediates and Basics. Michael seconded, none opposed. Byron was asked to have the ads put into the Cameron Pilot for three weeks.

At this time the new ambulance was discussed and Byron was asked to put together a bid package and mail them out to prospective clients. He was also asked to run the notice in the Cameron Pilot that we were accepting bids for this new ambulance with a cut-off date of March 20. This is the date for the next Board meetings and they would like to make a decision at that time.

All business taken care of, Loston made a motion to adjourn. Michaeil seconded, none opposed. Meeting adjoined. /s/Phyllis S. Pinch

#### RUNS: April 18 - A 44 NOTICE

The following Cameron Parish Residents have been summoned to appear in Cameron District Court on May 13, 2002 to serve as Civil Jurors:

Theresa G. Abrahamsen, Cameron, LA; Sheree R. Abshire, Hackberry, LA; Hazel A. Angelle, Lake Charles, LA; Shelby Y. Arbour, Lake Charles, LA; Nici B. Babineaux, Lake Charles, LA; Joseph V. Babyak, Dallas, TX; Michael W. Backlund, Hackberry, LA; Ressa R. Badon, Cameron, LA; Lorraine F. Bertrand, Lake Charles, LA; Debra Joy M. Billings, Cameron, LA; Carolyn C. Boggs, Cameron, LA: Fredrick B. Boudoin, Creole, LA; Nancy Boudreaux, Creole, LA; Elizabeth W. Brasseaux, Grand Chenier, LA; Chadra S. Broussard, Bell City, LA; Michael D. Broussard, Lake Charles, LA; Winston T. Broussard, Cameron, LA:

Jonathon A. Clement, Cameron, LA: Robin P. Conner, Cameron, LA; Victoria L. Conner, Cameron, LA; Byron Russell Corley, Cameron, LA; Norman P. Cormier, Cameron, LA; James O. Cornelius, Cameron, LA:

Paula J. Day, Hackberry, LA; Debra A. Delaney, Lake Charles, LA; Carl Matthew Disotell, Breaux Bridge, LA; Elva S. Duhon, Lake Charles, LA; JoAnn Marie Dyson, Cameron, LA; Charles J. Fahlenkamp, Lake Charles,

Mary H. Gary, Hackberry, LA; Aimee T. Gaspard, Gueydan, LA; James C. Gibbs, Hackberry, LA; Gladys Smith Golden, Lake Charles, LA; Luella L. Graham, Cameron, LA; Michael Lawrence Gray, Cameron, LA; Uland Floyd J. Guidry, Jr., Creole, LA; Harold J. Guilbeau, Cameron, LA;

Kenneth Jude Hardy, Abbeville, LA; Ora M. Harris, Cameron, LA; Linda L. Hebert, Cameron, LA; Charlotte B. Hess, Grand Chenier, LA; Anthony D, Hicks, Hackberry, LA; James R. Hogue, Cameron, LA; Rhonda Mhire Hooper, Westlake, LA; Denise R. Hoosier, Lake Charles, LA; Velva Z. Jackson, Byron S. Jouett, Cameron, LA;

Cheryl Anne Kane, Gueydan, LA; James D. LaBove, Hackberry, LA; Eric P. Lagneaux, Cameron, LA; Edward J. Laria, Cameron, LA; Barbara A. LeBoeuf, Cameron, LA; Rodney LeBoeuf, Lawrence R. LeBouef, Lake Charles, LA; Windell J. LeDoux, Bell City, LA;

Carla O. Mallett, Cameron, LA; Beverly Jean McCraw, Hackberry, LA; Glender B. McEvers, Creole, LA; Larry L. McNease, Bell City, LA; Ronald B. McWhirter, Cameron, LA; Laura M. Menard, Cameron, LA; Troy A. Miller, Creole, LA; Kelly H. Monceaux, Lake Charles, LA; Guy B. Murphy, Cameron, LA; Randall L. Nunez, Creole, LA; David S. O'Kelley, Hackberry, LA; Nicholas Paul Olivier, Cameron, LA;

Wayne O. Palmer, Cameron, LA; Leon Deau Pearl, Cameron, LA; Tonia A. Penny, Hackberry, LA Verna B. Pettefer, Bell City, LA; Patrick W. Pinch, Creole, LA; Freda M. Powell, Cameron, LA; Lonnie R. Primeaux, Cameron, LA;

Rodney L. Richard, Bell City, LA; Kemberly D. Romero, Lake Charles, LA; Leah F. Russell, Hackberry, LA; Pamela S. Savoie, Lake Charles, LA; Jeanne V. Schexnider, Hackberry, LA; Scott A. Severson, Creole, LA; Harold A. Smith, Lake Charles, LA; Yvette N. Snyder, Lake Charles, LA; Donald J. Soirez, Hackberry, LA; Dean Stanley, Cameron, LA; Karl J. Styron, Creole, LA; Carol S. Swopes, Lake Charles,

Ricky L. Taylor, Lake Charles, LA; Cynthia L. Templeton, Bell City, LA; Ben J. Todd, Jr., Bell City, LA; Allen Trahan, Cameron, LA; Brenda F. Trahan, Hackberry, LA;

John L. Verzwyuelt, Lake Charles, LA; Jeff A. Wainwright, Cameron, LA; Kimberly M. Weekly, Gueydan, LA; Bryan J. Weekly, Gueydan, LA; Leo W. Wells, Cameron, LA; Renee L. Willis, Cameron, LA; Robert D. Wright, Jr., Lake Charles, LA; Paul C. Young, Cameron, LA. RUNS: April 18, A 45

#### NOTICE

The following Cameron Parish residents have been summoned to appear in Cameron District Court on Monday, May 20, 2002 to serve as Civil Jurors: Michele H. Abshire, Bell City, La. Shane G. Allen, Cameron, La.; Daniel R. Aplin, Jr., Grand Chenier, La.;

Janette D. Babineaux, Lake Charles, La.; Scotty J. Badon, Cameron, La.; Sheryl M. Badon, Cameron, La.; Fredy Barrios, Creole, La.; Patricia G. Beard, Hackberry, La.; N. Fay Billiot,

Cameron, La.; Brian L. Boenig, Lake Charles, La.: Leo P. Bonin, Lake Charles, La.; Paul M. Born, Cameron, La.; James I. Bosarge, Cameron, La.; Roxane D.

Boudoin, Creole, La.; Ginger L. Boudreaux, Creole, La.; James O. Boudreaux, Creole, La.; Blaine M. Bourg, Cameron, La.; George E. Broussard, Sr., Bell City, La.; Kristy

L. Broussard, Bell City, La.; Mark A. Broussard, Lake Charles, La.: Marlene P. Broussard, Gueydan, LA.; Patricia G. Brown, Creole, La.; Tonya K. Browne, Lake Charles, La.;

Dorothy S. Carter, Grand Chenier, La.; Jacob W. Christie, Cameron, La.; Jennings P. Clark, Grand Chenier, La.; Robert L. Clemons, Grand Chenier, La.; Jack S. Compton, Lake Charles, La.; Angela M. Conner, Bell City, La.; Desire N. Conner, Creole, La.;

Joseph W. Conner, Creole, La.; Vicky L. Conner, Cameron, La.; Sterling L. Constance, Hackberry, La.; Clyde A. Corbello, III, Lake Charles, La.; Carolyn M. Cormier, Lake Arthur, Diane K. Cramer, Cameron, La.;

Renita A. Cunningham, Cameron, La.; Connie L. Daigle, Lake Charles, La.; Christopher F. Daniels, Cameron, La.; essie M. Dardeau, Lake Charles, La.; Beulah R. Dean, Hackberry, La.;

Alfred A. Devall, II, Hackberry, La.; David G. Dimas, Cameron, La.; Renella B. Dockins, Cameron, La.; Ashley L. Doxey, Cameron, La.; Christopher J. Duhon, Lake Charles, La.; Darrell A. Duhon, Jr., Hackberry, La.; Jennifer Rae East, Hackberry, La.; Carolyn J. Farrow, Hackberry, La.; Eva B. Faulk, Lake

Charles, La.; Dwayne A. Fountain, Cameron, La.; James L. Gaspard, Cameron, La.; Rebecca G. Gauthier, Lake Charles, La.; Leonce Gautreaux, Lake Charles,

La.; Clayton L. Gibson, Hackberry, La.; Dennis W. Gotcher, Cameron, La.; James B. Gray, Cameron, La.; Leigh A. Greathouse, Lake Charles, La.; Gayla J. Greer, Cameron, La.; Christopher G.

Gross, Hackberry, La.;

Gloria R. Hebert, Cameron, La.; Rachelle A. Hebert, Lake Charles, La.; Amanda E. Henninger, Bell City, La.; Craig R. Holmes, Lake Charles, La.; Glenda M. Huber, Grand Chenier, La.; Anthony Istre, Gueydan, La.; Wanda G. Jinks, Cameron, La.; Joshua D. Johannes, Cameron, La.; Clifford O.

Johnson, Grand Lake, La.; Jobe D. Johnson, Creole, La.; Arnold C. Jones, Grand Chenier, La.; Thomas W. Kiffe, Cameron, La.; Vickie Leigh Kiffe, Creole, La.; Hazel LaBove, Hackberry, La.; James D.

LaBove, Cameron, La.; Ricky D. LaBove, Hackberry, La.; Roger Dale Langley, Bell City, La.; John H. Lannin, Grand Chenier, La. Jessica A. Leger, Cameron, La.; Ryan T. LeJeune, Hackberry, La.; Michael Lemoine, Grand Chenier,

La.; Justin Keith Lessigne, Charles, La.; Mary A. Malone, Hackberry, La.; Georgie C. Matte, Hackberry, La.; Robert K. McKoin, Grand Chenier, La.;
Marjorie F. McMaster, Cameron, La.; Mary T. Menard, Cameron, La.;

Terry L. Menard, Grand Chenier, La.; Mary B. Mhire, Grand Chenier, La.; Everett M. Miller, Jr., Cameron, La.; Lisa C. Miller, Cameron, La.; John Arthur Moon, Creole, La.; Jeffrey C.

Morrell, Grand Chenier, La.; Kathy P. Navarre, Cameron, La.; Boyd A. Nunez, Creole, La.; Melissa A. O'Quinn, Jennings, La.; Raymond Paruszewski, Cameron, La.; Todd C. Peterson, Cameron, La.; Linda

M. Poullard, Cameron, La.; Joshua A. Primeaux, Creole, La.; Victoria L. Racca, Cameron, La.; Garland Reed, Grand Chenier, La.; James C. Reed, Hackberry, La.; Jodi M. Richard, Cameron, La.; Larry A. Roach, Jr., Lake Charles, La.;

La.; Lewis M. Salter, Creole, La.; Charles Alfred Seay, Hackberry, La.; Martha M. Shaughnessy, Hackberry, La.; Frankie G. Shull, Vinton, La.; Randy L. Silver, Hackberry, La.; Jerame' P. Simon, Hackberry, La.; Lori

Debra A. Robinson, Lake Charles,

M. Simon, Cameron, La.; Brian A Smith, Cameron, La.; Darrell K. Smith, Cameron, La.; David P. Smithers, Creole, La.; Claude Ervin Talley, Cameron, La.; Beverly H. Tingler, Hackberry, La.; Suzanne G. Trahan, Hackberry, La.;

Chasity A. Vinson, Cameron, La.; Larry David Ware, Snead, Al.; Ashleigh Anne N. Wilde, Lake Charles, La.; Dollie L. Williams, Cameron, La.; Charles A. Woolridge, Hackberry, La.; Theresa P. Xavier, Cameron, La.

RUN: Apr. 18 (A 46)

SHERIFF'S SALE THIRTY-EIGHT JUDICIAL DIS-TRICT COURT PARISH OF CAMERON STATE OF LOUISIANA WELLS FARGO BANK MINNESOTA,

N.A. ET AL VS. NO. 10-16035 DAYNE LACOMBE, ET AL By virtue of a writ of EXECUTORY PROCESS issued to me directed by the Honorable Court aforesaid, I have seized and will offer for sale at public auction to the last and highest bidder WITH the benefit of appraisement, at the Court House door of this Parish of Cameron, on Wednesday, MAY 22, 2002 at 10:00 a.m. the following

COMMENCING 741 FEET EAST OF THE NORTHWEST CORNER AND THE NORTH LINE OF LOT 5 OF THE JOHN D. HEBERT ESTATE SUCCESSION SUBDIVISION OF THE NORTHEAST QUARTER OF THE NORTHEAST QUARTER OF SECTION 18, TOWNSHIP 12 SOUTH, RANGE 8 WEST, CAMERON PARISH,

described property to-wit:

Cont. on Page 8

## Do You Remember?

By Keith Hambrick

#### (Lake Charles American Press, April 14, 1939) G. CHENIĒR STUDENTS ENTERTAIN BOARD

The parish school board was entertained at dinner by the third year class of the home economics department of the school, with the following board members present: Dennis Bonsall, Martial Conner, Demarets, Trahan, Alfred Raymond Sanner, and Oscar

Other guests Superintendent Thomas W. McCall, I. C. Carter, and L. E. Storey, principal of Grand Chenier.

The menu, table arrangements, and service reflected much credit on the young girls who gave the dinner. Hostesses were the Misses Marjorie Doland, Lucille Doxey, and Kathleen Doxey, the last two taking charge of serving.

#### GRAND CHENIER BRIDGE OPENED

bridge over the Mermentau River at Grand Chenier was formally opened at 10 o'clock in this morning.

Cameron residents arranged a program, followed by a barbecue. State Senator and Mrs. S.

LOUISIANA, AS PER PLAT DULY RECORDED IN THE RECORDS OF

CAMERON PARISH, LOUISIANA,

AND BEING ATTACHED TO THE

ACT OF PARTITION RECORDED UNDER CLERK'S FILE NO. 89831 IN

CONVEYANCE BOOK 162, PAGE 17, OF THE RECORDS OF CAMERON

PARISH, LOUISIANA, THENCE

SAID LOT 5 A DISTANCE OF 247

FEET, THENCE SOUTH 175.9 FEET

MORÉ OR LESS, TO THE SOUTH LINE OF SAID LOT 5, THENCE WEST ALONG THE SAID SOUTH

FEET, THENCE NORTH 175.9 FEET MORE OR LESS, TO THE POINT OF COMMENCEMENT, SUBJECT TO PUBLIC ROAD RIGHT OF WAY OFF

THE SOUTH SIDE OF SAID PROPERTY, TOGETHER WITH ALL BUILDINGS AND IMPROVEMENTS SITUATED THEREON; SUBJECT TO

RESTRICTIONS, SERVITUDES, RIGHTS-OF-WAY AND OUTSTAND-

ING MINERAL RIGHTS OF RECORD

THAT CERTAIN MANUFACTURED

HOME/MOBILE SITUATED ON THE ABOVE DESCRIBED PROPERTY, BEING A 1999 SCHULY ENCHANT-MENT 28 X 56 SERIAL NO.

FACTURED HOME/MOBILE HOME

WAS IMMOBILIZED PURSUANT TO DECLARATION OF IMMOBILIZATION DATED JULY 12, 1999 AND

FILED FOR RECORD AS INSTRU-

MENT NO. 260959 OF THE RECORDS OF CAMERON PARISH

CAMERON PARISH, LA. SHERIFF'S OFFICE, CAMERON, LA.

Attorneys for PLAINTIFF RUNS: April 18 & May 16 - A 47

SHERIFF'S SALE THIRTY-EIGHT JUDICIAL DISTRICT COURT

PARISH OF CAMERON

STATE OF LOUISIANA

FIRST FAMILY FINANCIAL SER-

VICES, INC.

VS. NO. 10-16057 WINONA CAROL WIGLEY DYSON

AND LADD PATRICK DYSON

PROCESS issued to me directed by the

Honorable Court aforesaid, I have

seized and will offer for sale at public

auction to the last and highest bidder

WITHOUT the benefit of appraise-

ment, at the Court House door of this

Parish of Cameron, on Wednesday,

MAY 22, 2002 at 10:00 a.m. the follow-

ing described property to-wit:
Tract A of the Ruffin Dyson partition

of property in Section 53, Township 15

South, Range 5 West, as per plat of

Lonnie G. Harper, a Louisiana regis-

tered civil engineer, No. 4326, dated

July 15, 1988, as per plat attached to

deed filed for record bearing clerk's file

No. 255076 and recorded in conveyance

Book 876, Page 583, records of Cameron Parish, Louisiana, together

with all buildings and improvements

T. T. Mhire Road, Grand Chenier,

Ladd Patrick Dyson and Wynona Carol

Dyson, born Wigley, from Ruffin A. Dyson and Geneva Dyson, born Miller,

by act passed before J. B. Jones, Jr.,

Notary Public, dated April 24, 1998, registered in File Number 255076,

Conveyance Book 876, page 583,

records of Cameron Parish, Louisiana;

and per affidavit of Notarial Correction

before Paul R. Kline, Jr., Notary Public,

dated July 17, 1998, registered in File

Number 256112, Conveyance Book 880,

Page 772, Records of Cameron Parish,

Louisiana (Corrects Vendee to Winona

Terms: CASH DAY OF SALE.

(Said property being located at 375

Being the same property acquired by

situated thereon.

Louisiana 70643.)

Carol Dyson).

seized under said writ

By virtue of a writ of EXECUTORY

JAMES R. SAVOIE, SHERIFF

JOHN C. MORRIS, III

seized under said writ. Terms: CASH DAY OF SALE.

LOUISIANA.

April 12, 2002

W. Sweeney of Lake Charles attended the event.

The bridge, under construction for several months, replaces a ferry which has been in operation for over half a century.

#### OLD REX BELL INSTALLED

The Wakefield Memorial United Methodist Church in Cameron has had a page from history installed in the form of a bell from the "Borealis Rex," the stern-wheeler that carried mail, passengers, and cargo from Cameron to Lake Charles and hence to the outside world from about 1905 until July 4, 1930, when the first road was completed to Hackberry.

The "Borealis Rex," Latin for "King from the North," was run by Captain Bowie McCain and his brother, Captain Tom McCain. The Rex made the run every two days, arriving in Monday, Cameron on Wednesday, and Friday nights. It would be met by the people of Cameron. While awaiting the arrival of the boat, the old timers would swap yarns and play cards to pass the time.

This bell was used to sound in the fog, alert the crew, and toll the hour -- sounding the hour of a given shift for each of the three

#10 office in Johnson Bayou, Louisiana, for the purchase of a new

2002 Chevrolet Extended Cab 1/2 ton

forms, which may be obtained at the

Cameron Parish Waterworks District

#10 office, Johnson Bayou, Louisiana,

Administrator RUNS: April 18, 25 - A 50

PUBLIC NOTICE

LOUISIANA DEPARTMENT OF

ENVIRONMENTAL QUALITY

OFFICE OF ENVIRONMENTAL SERVICES, PERMITS DIVISION REQUEST FOR PUBLIC COMMENT ON A DRAFT WATER DISCHARGE PERMIT

BADGER OIL CORPORATION

The Louisiana Department of Environmental Quality-Office of Environmental Services (LDEQ-OES),

Permits Division, is providing notice that a draft permit has been prepared

for the Badger Oil Corporation, S.L.

17205 No. 1, P.O. Drawer 52745,

Lafayette, LA 70505 to issue for the

first time a Louisiana Pollutant

Discharge Elimination System (LPDES) permit, LA0116017. The

facility is located in S.L. 17205 No. 1,

proposed source will be made into

Grand Lake, waters of the state classi-

fied for primary contact recreation, sec-

ondary contact recreation, fish and

wildlife propagation, and agriculture. Under the Standard Industrial

Classification Code (SIC Code) 1311,

the applicant proposes to discharge certain wastewater streams associated

with oil and gas exploration, develop-

ment and production operations from a

draft permit, it has been determined that this discharge will have no adverse impact on the existing uses of

the receiving water body. As with any

discharge, however, some change in

existing water quality may occur. A

application and made a preliminary

determination of approval. The public

may submit written comments relative

to the issuance of this permit to Ms.

Carolyn Laney, Environmental Assistance Division, P.O. Box 82135,

Baton Rouge, Louisiana 70884-2135.

Written comments received by 12:30

p.m., Thursday, May 23, 2002 will be

considered prior to a permit decision.

All correspondence should specify reference numbers LA0116017, Agency

Interest (AI) No. 97667. A public hear-

ing will be held if the Office finds a sig-

nificant degree of public interest.

LDEQ will send notification of the final

decision to the applicant and to each

person who has submitted written

statement of basis may be examined at

the LDEQ Public Records Center,

Room 4400, 7290 Bluebonnet Road,

Baton Rouge, Louisiana. Viewing

hours are 8:00 a.m. to 4:30 p.m.,

Monday through Friday (except holi-

days). Additional information may be

obtained from Ms. Sherri Sullivan,

Permits Division, Level 1 Industrial Section, Group 1, Telephone (225) 765-

the mailing list for permitting actions

on the Badger Oil Corporation, S.L.

17205 No. 1, should contact Ms. Carolyn Laney at the address above,

LEGAL NOTICE

Public notice is hereby given that GreenPoint Credit, LLC, the secured

party having a perfected security inter-

est in a 1997 Fleetwood Festival 16 X

telephone (225) 765-5157.

RUNS: April 18 - A 52

Persons wishing to be included in

The application, draft permit and

comments or requested notification.

The Department has reviewed the

statement of basis is available.

During the preparation of this

proposed oilfield facility.

The principal discharges from this

Grand Lake, Cameron Parish.

LA0116017, AGENCY INTEREST

S.L. 17205 NO.1 GRAND LAKE, PARISH, LOUISIANA

(AI) NO. 97667

By:/s/Rhonda Morrison

CAMERON

All bids must be submitted on bid

pick-up, as per specifications.

during normal business hours.

**LEGAL NOTICES** Cont. from Page 7.

ing above the Wakefield Church, the home economics girls before was given to Peter Henry, who later turned it over to Frankie Henry, who gave it to J. A. Davis for the church. Mr. Davis was instrumental in getting Sam Warren and Charles Rogers to refurbish and install the bell.

Doxey, and Christopher Guillot.

The bell sounded on Easter Sunday morning, bringing to life its silent years and proclaiming the resurrection of our Lord.

#### **NEW VFW COMMANDER**

Donald "Tubby" Pellegrin was elected commander of the VFW Doxey-Vincent Post 10019 in Cameron at a recent meeting. Pellegrin will become the first Korean veteran to serve the Cameron VFW Post as its leader.

He served with Co. G, 7th zone during the Korean Conflict. He is presently employed by Dresser Magcober as manager of the Cameron supply warehouse.

Pellegrin will succeed Deil G. LaLande, commander for the past year.

Other officers elected were: J. Berton Daigle, senior vice-com- callers are used extensively in mander; Hayes Picou, junior the duck and goose hunting vice-commander; Ray Dimas, grounds of Cameron Parish. quartermaster; Ray Stephens, adjutant; Ellis McWhirter, chap-lain; Don Hebert, surgeon; Dewey LaBove, advocate; and LaLande, three-year trustee.

Continuing to serve out their terms as trustees are Oscar and they went into large scale Reyes, two-year; and Tony Cheramie, one-year.

#### OIL SLICK ON WAY OUT Cameron's "oil slick" may

finally be doomed. The unsightly main street oil deposit, which covers the area with waste oil after heavy rains, is a wellknown fact to Cameron residents home in lake Charles, turn out as as it has been with them for

meeting April 1, gained its and their duck callers that have approval of a \$4700 plan to elim-won two International Duck inate the sight.

Cameron Parish and the Louisiana State Highway Department will pool their efforts in the project. Cameron Parish will purchase the culverts and the state will do the work.

#### **NEWS BRIEFS**

Creole HD club, the following participated: members Clifford Conner, Mesdames Harold Carter, Estelle Theriot, Bill Morris, Mayola Wicke, John M. Theriot, Kenneth Montie, Sidney Savoie, Telsmar Bonsall, Whitney Miller, and Robert

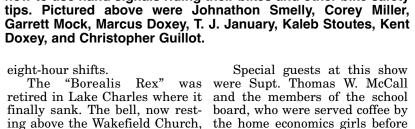
Johnson Bayou residents was that of Mrs. Alcide LaBove, who was 82 recently. Her five living children were there: Mrs. Eli Benoit Mrs. Arceneaux (Bos) LABove, Mrs. Ernest Trahan, and Norman LaBove. Also pregrandchildren: were Winston Benoit, Corinne Willis, Norma Lee Bourique, Barbara Trahan, Linda Faye Trahan, and great-grandson Donald Ray Trahan.

A slow-pitch ladies softball league is being organized in Cameron with four teams. Managers are Loyce McCall, Gayle Trosclair, Bernice Conner, and Peggy LaLande.

Charles American Lake Press, April 10, 1939. CREOLE HIGH GIRLS PRESENT MUSICAL

The home economics girls of the Creole High School presented a musical style show entitled "A Television Style Show" on Monday. The purpose of this show was to present garments made by the girls in class and as home projects.

Best constructed dress in the ninth grade, Inez LeBouef; most attractive dress in the ninth grade, Lorraine Jessen; best constructed dress in the tenth and eleventh grades, Ivan Glass; most attractive dress in the tenth and eleventh grades, Bernice Richard; most attractive housecoat, Pearl Laurents; most attractive dress made by the girls as a home project, Dixie Ferguson.



## Cameron Pilot, April 10, 1969. FAULK'S CALLERS

A manufactured product associated with Cameron parish for more than 40 years will be featured at the annual convention of the Louisiana Press Association April 18 and 19.

Ten of the nationally-known game callers manufactured by Faulk and Son of Lake Charles, will be given away as door prizes during this annual meeting of newspaper publishers and editors from all parts of Louisiana.

Publisher are invited each year to call attention to products manufactured in their area by Reg., 3rd Division in the combat giving them as door prizes at the convention. The Cameron Pilot secured the Faulk callers for this year's convention.

The Faulk callers will represent the Cameron area, as they are manufactured by a father and son who are natives of Cameron Parish. Moveover such

Clarence (Patin) Faulk of Big Lake began making duck and goose callers for his own use and that of other hunters more than 40 years ago. In 1950, his son, Dud went into business with him production. Today the firm is one of the largest manufacturers of game callers in the nation and Canada.

Clarence Faulk retired last November but son Dud carries on the business. He and his wife and five employees, working in a small workshop behind their many as 60,000 callers a year.

The firm's best sellers are the Police Jury president W. F. Faulk goose callers that have 'Frankie" Henry, at the jury's won ten World Championships Calling Championships.

#### EASTER BEACH PARTY **BROKEN UP**

Young people all over the country flocked to the beaches Easter weekend for a "fling" and Cameron Parish was no exception. Sheriff Claude Eagleson At the March meeting of the said that he and 18 deputies from Cameron and Calcasieu parishes broke up a beach party of 22 youths Saturday night near Johnson Bayou and a quantity of marijuana was found at the

However, no arrests were made as none of the drug was found on the youths, in their cars A birthday party of interest to or in their tents. "We knew they were using it," the sheriff said, "but we could not have made a

The group came to the beach, the one on the General American Oil Co. property, Thursday night in three cars and a pickup truck. They camped out in two tents.

Word of wild antics on the beach reached the sheriff's department Saturday and the sheriff decided to round up the group with the aid of deputies from Calcasieu. Most of the group were from Calcasieu.

The raid was made about



area. Treatments to eradicate it began recently.

# Salvinia workshop set for April 24

The LSU Agricultural Center and the Cameron Parish Police LSU Jury will sponsor a workshop on Giant Salvinia on Wednesday, April 24 from 9 a.m. to noon.

The meeting will begin at the Cameron Parish Police Jury Annex in Cameron and will conclude with a field trip to herbicide demonstration plots approximately 1/2 mile north.

Topics to be covered include: identification, the recent Cameron infestation, research and control efforts on Toledo Bend, and herbicide control recommendations and demonstra-

midnight Saturday. The sheriff said he told the group that Cameron Parish beaches would be under surveillance all summer and that "wild parties" were out. He said he gave the youngsters until Sunday morning to "break camp" and leave the parish.

Eagleson said the group gave the officers no trouble and cleared out Sunday morning.

#### NEW MERMENTAU RIVER CHANNEL APPROVED

Property owners of Wards 1 and 2 of Cameron Parish Saturday approved a \$1 million bond issue and a one mill maintenance tax to clear the way for the cutting of a new channel for the Mermentau River across lower Mud Lake to the Gulf of

The vote for the bond issue was 221 for and 140 against in popular vote and \$231,681.70 for and \$174,334.97 against in assessment.

The project will permit the new channel to open the Mermentau River to navigation for ships of shallow draft. Bottom of the new channel will be 15 feet below low mean tide and cover a length of 3.8 miles into the Gulf.

#### ROUTE TO BE UPGRADED

The Hug the Coast road will be upgraded in Cameron and Vermilion parishes within the next year or so, it was reported at recent meeting of the Louisiana-Texas-Mexico Hug the Coast Highway Association in Baton Rouge.

In Cameron parish, the highway department is planning to widen and resurface 3.5 miles from Johnson Bayou School west at an estimated cost of \$42,000. Another project will be the widening and resurfacing of the road from Holy Beach west at an estimated cost of \$19,000.

#### EASTER HUNTS

Cameron children started hunting those bright colored eggs early last week with the Cameron kindergarten classes and elementary school classes holding hunts Thursday before dismissal for the Easter Holiday.

Both kindergarten classes were feted with Easter party goodies and frolicked in the field in search of eggs. Wardella LaBove found the cherished prize egg in the morning hunt and a

Representatives from the LSU AgCenter, Louisiana Department of Wildlife and Fisheries, Cameron Parish Police Jury, and Syngenta Professional Products inc. (manufacturer of "Reward") will be on the program. Anyone dealing with drainage or canal system management, marsh management, irrigation systems, etc. is encouraged to attend, however the meeting is open to the public.

Anyone having questions or needing additional information can contact Kevin A. Savoie with the LSU AgCenter at (337)491-



BONNIE M. DUHON is a junior in the nursing program at McNeese State University where she is on the Dean's Honor List for the 2001 fall semester. She is the daughter of Bruce Duhon and Christie Coats of Creole.

pre-school visitor, brother of kindergarten student Alfreda Saltzman, found the prize egg in the afternoon.

Mrs. Hubert Smith treated the pre-school age Sunday school class at Wakefield Memorial Methodist church to a hunt Wednesday afternoon.

## Migratory bird day set Sun.

Protecting and providing habitat for birds is the theme of vears International Migratory Bird Day (IMBD) elebration.

In honor of this international event, Sabine National Wildlife Refuge (Sabine NWR) staff and volunteers will host a free migration celebration with bird walks, bird t-shirt and mug raffles, and IMBD giveaways. Also, 25 kids ages 9-12, will have an opportunity to earn a bird patch by participating in the Jr. Birder Program.

This event will take place Sunday, April 21 at the Wetland Walkway, located 4 miles south of the Sabine NWR Visitor Center on Highway 27, south of Hackberry. Bird walks and raffle participation will begin at 8:30 am and will continue through 2:30 pm.

Open to bird enthusiasts of all ages and abilities, the event will promote people providing and protecting habitat for birds.

#### **April 26 — May 5** New Orleans, LA

#### New Orleans Jazz & Heritage Festival

Fair Grounds Race Course & Citywide 11AM-7PM

Call today and plan your Louisiana adventure tomorrow!

For more information call: (504) 522-4786 **Courtesy of the** La. Office of Tourism

#### **PECAN APRICOT BARS**

- 1 box yellow cake mix with pudding
- 1 stick butter (melted) 1/2 cup chopped, toasted pecans
- 1 and 1/3 cups apricot preserves, divided (or desired flavor)
- 8 oz. pkg. cream cheeses (softened)
- 1/4 cup sugar 2 Tablespoons flour
- 1 egg
- 1 tsp. vanilla
- 1/2 cup flaked coconut

Combine cake mix and butter and beat at low speed of electric mixer until crumbly. Stir in pecans. Save 1 cup of the mixture. Press the rest into a greased (I used Pam spray) in 13x9 baking pan. Spread 1 cup preservesnover mixture, leaving 1/4 inch border. Beat cream cheese until smooth, add the rest of the preserves, sugar and next 3 ingredients and beat. Spread over preserves. Combine rest of crumb mixture and coconut and sprinkle over batter. Bake at 350 degrees for 30 minutes. Cool completely. Cut into bars. (Says store in refrigerator, but it didn't last long enough.)

/s/James R. Savoie JAMES R. SAVOIE, SHERIFF CAMERON PARISH, LA. SHERIFF'S OFFICE, CAMERON, LA. GERALD WASSERMAN Attorneys for PLAINTIFF PUBLIC NOTICE 400, Ridgeland, MS 39157, 800-880-

Cameron Parish Waterworks District 2002, in the meeting room of the Cameron Parish Waterworks District RUNS: April 18 - A 55

April 12, 2002 RUNS: April 18 & May 16 - A 48

Sealed bids will be received by #10 until 6:00 p.m. Tuesday, May 14,

70 mobile home bearing serial number TXFLT12A26167FD21 and belonging to Brandi L. Devall and Wayne K. Devall has been authorized by a Louisiana court of competent jurisdiction to, and will in fact, retake possession of the said mobile home and dispose of same thereafter at public or private sale in accordance with La. R.S. 9:5363.1. Further information may be obtained by contacting the secured party at 713 S. Pear Orchard, Suite

2183